
GLACIOLOGICAL DATA

this issue:

ARCTIC SEA ICE Part 1

World Data Center A for Glaciology Snow and Ice



WORLD DATA CENTER A National Academy of Sciences 2101 Constitution Avenue, N.W. Washington, D.C., U.S.A., 20418

World Data Center A consists of the Coordination Office

and seven Subcenters:

World Data Center A
Coordination Office
National Academy of Sciences
2101 Constitution Avenue, N.W.
Washington, D.C., U.S.A., 20418
[Telephone: (202) 389-6478]

Glaciology [Snow and Ice]:

World Data Center A: Glaciology [Snow and Ice] Inst. of Arctic & Alpine Research University of Colorado Boulder, Colorado, U.S.A. 80309 [Telephone: (303) 492-5171]

Meteorology (and Nuclear Radiation):

World Data Center A: Meteorology National Climatic Center Federal Building Asheville, North Carolina, U.S.A. 28801 [Telephone: (704) 258-2850]

Oceanography:

World Data Center A: Oceanography National Oceanic and Atmospheric Administration Washington, D.C., U.S.A. 20235 [Telephone: (202) 634-7249]

Rookete and Satellitee:

World Data Center A: Rockets and Satellites Goddard Space Flight Center Code 601 Greenbelt, Maryland, U.S.A. 20771 [Telephone: (301) 982-6695] Rotation of the Earth:

World Data Center A: Rotation of the Earth U.S. Naval Observatory Washington, D.C., U.S.A. 20390 [Telephone: (202) 254-4023]

Solar-Terrestrial Physics (Solar and Interplanetary Phenomena, Ionospheric Phenomena, Flare-Associated Events, Geomagnetic Variations, Magnetospheric and Interplanetary Magnetic Phenomena, Aurora, Cosmic Rays, Airglow):

World Data Center A for Solar-Terrestrial Physics Environmental Data Service, NOAA Boulder, Colorado, U.S.A. 80303 [Telephone: (303) 499-1000, Ext. 6467]

Solid-Earth Geophysics (Seismology, Tsunamis, Gravimetry, Earth Tides, Recent Movements of the Earth's Crust, Magnetic Measurements, Paleomagnetism and Archeomagnetism, Volcanology, Geothermics):

World Data Center A for Solid-Earth Geophysics Environmental Data Service, NOAA Boulder, Colorado, U.S.A. 80303 [Telephone: (303) 499-1000, Ext. 6521]

NOTES:

- World Data Centers conduct international exchange of geophysical observations in accordance with the principles set forth by the International Council of Scientific Unions. WDC-A is established in the United States under the auspices of the National Academy of Sciences.
- Communications regarding data interchange matters in general and World Data Center A as a whole should be addressed to: World Data Center A, Coordination Office (see address above).
- Inquiries and communications concerning data in specific disciplines should be addressed to the appropriate subcenter listed above.

GLACIOLOGICAL DATA

REPORT GD-2

this issue:

ARCTIC SEA ICE Part 1

1978

Published by:

WORLD DATA CENTER A FOR GLACIOLOGY [SNOW AND ICE]

Institute of Arctic and Alpine Research University of Colorado Boulder, Colorado 80309 U.S.A

Operated for:
U.S. Department of Commerce
National Oceanic and Atmospheric Administration
Environmental Data Service
Boulder, Colorado 80302 U.S.A.

Glaciological Data, which supercedes Glaciological Notes, is published three to four times per year by the World Data Center A: Glaciology [Snow and Ice]. It is distributed without charge to interested individuals and institutions. Copies of most of the back issues of Glaciological Notes are available without charge upon request.

Direct all communications to:

Marilyn J. Shartran, Editor

Glaciological Data
World Data Center A: Glaciology [Snow and Ice]
Institute of Arctic and Alpine Research
University of Colorado
Boulder, Colorado 80309 U.S.A.

DESCRIPTION OF DATA CENTERS

WDC-A, Glaciology is one of three international data centers serving the field of glaciology under the guidance of the International Council of Scientific Unions Panel on World Data Centres. It is part of the World Data Center System created by the scientific community in order to promote worldwide exchange and dissemination of geophysical information and data. WDC-A endeavors to be promptly responsive to inquiries of the scientific community and to provide data and bibliographic services in exchange for copies of publications or data by the participating scientists.

The addresses of the three WDCs for Glaciology and of a related Permanent Service are:

World Data Center A INSTAAR University of Colorado Boulder, Colorado, U.S.A. 80309 World Data Center B Molodezhnaya 3 Moscow 117 296, USSR

World Data Center C Scott Polar Research Institute Lensfield Road Cambridge, CB2 1ER, England Permanent Service on the Fluctuations of Glaciers Section on Hydrology and Glaciology Research Institute on Hydraulics and Soil Mechanics Federal Institute of Technology Voltastrasse 24 8044 Zürich, Switzerland

The World Data Centers follow the guidelines established by the International Council of Scientific Unions Third Consolidated Guide to International Data Exchange through the World Data Centres, 1973. The following description from the Guide details the form of the data accepted by the WDCs.

General. WDCs are prepared to accept raw, analyzed, or published data, including photographs. It is suggested that researchers submitting data to the WDCs do so in a form which will be intelligible to other users. Researchers should be aware that the WDCs are prepared to organize and store data which may be too detailed or bulky for inclusion in published works. It is understood that such data which are submitted to the WDCs will be made available according to guidelines set down by the ICSU Panel on WDCs in the Guide to International Data Exchange. Such material will be available to researchers as copies from the WDC at cost, or if it is not practical to copy the material, it can be consulted at the WDC. In all cases the person receiving the data will be expected to respect the usual rights, including acknowledgment, of the original investigator.

Fluctuations of Glaciers. The Permanent Service will be responsible for receiving data on the fluctuations of glaciers and will also receive such data as are generated by the International Hydrological Decade Project on Variations of Existing Glaciers. The types of data which should be sent to the Permanent Service are detailed in UNESCO/IASH (1969) Variations of Existing Glaciers: A Guide to International Practices for Their Measurement. These data should be sent through national correspondents in time to be included in the regular reports of the Permanent Service every 4 years (1964-68, 1968-72, etc.).

Projects of the International Hydrological Decade. In addition to the above, the International Hydrological Decade, 1965-74, sponsors an Inventory of Seasonal and Perennial Snow and Ice Masses, as well as a project on the Combined Heat, Ice and Water Balances at Selected Glacier Basins. Until such time as technical secretariats are established for these projects, data should be channeled through the World Data Centers.

In order that the WDCs may serve as information centers, researchers and institutions are requested:

To send WDCs reprints of all published papers and public reports which contain glaciological data or data analysis; one copy should be sent to each WDC or, alternatively, three copies to one WDC for distribution to the other WDCs.

To notify WDCs of changes in operations involving international glaciological projects, including termination of previously existing stations or major experiments, commencement of new experiments, and important changes in mode of operation.

FOREWORD

The extensive literature on arctic sea ice, even narrowly delimited, has necessitated issuing Glaciological Data number 2 in two parts, and has considerably delayed its publication. We hope the resulting compilation will prove to be a useful guide to data sources.

Our next issue will not be built around a selected bibliography, but will contain the results of our user survey on <u>Glaciological Data</u> and other services, and also of a survey conducted by Dr. R. Vivian on glaciological field stations. It is planned that <u>Glaciological Data</u> number 4 will deal with snow cover.

The interpretation of the term "glaciology" appears to be a continuing problem for many users of the Center. Several individuals have suggested that "snow and ice" would be more informative of the scope of our activities, particularly in an international and interdisciplinary context. Also, our formal scientific link to the International Council of Scientific Unions (ICSU) is via the International Commission on Snow and Ice (ICSI), of the International Association of Hydrological Sciences. To clarify the mission of the Center, we are therefore adding "Snow and Ice" parenthetically to the designation of the Center.

Roger G. Barry Director World Data Center A for Glaciology [Snow and Ice]

PREFACE

The contributions in this issue are intended to provide information on data problems and data availability on arctic sea ice. Drs. W.F. Weeks and W.J. Stringer discuss problems associated with sea ice terminology. Descriptions of data acquisition and analysis centers are presented by Dr. N. Untersteiner (Arctic Ice Dynamics Joint Experiment); Dr. E.P. McClain (U.S. National Environmental Satellite Service); E.A. O'Lenic (U.S. Navy); and W.J. Sowden (Canadian Ice Forecasting Central). Dr. J.E. Walsh describes a data set on Northern Hemisphere sea ice extent. We would like to express our appreciation to all these contributors.

We hope that the material will provide useful perspectives on data collection and analysis. Comments or suggestions regarding these types of contributions in the various snow and ice disciplines are always welcome.

We would also like to thank P. Harvill, G. Manzanares, F. Brown, J. Futo, A. Brennan, and J. Rogers for the many hours spent in the compilation and organization of the bibliography.

Contributions from those who have donated material to the Data Center in recent months are gratefully acknowledged.

Marilyn J. Shartran Editor

CONTENTS

PART 1

Page
FOREWORD v
PREFACEvii
Contributions
Sea Ice Conditions in the Arctic - W. F. Weeks
Fast Ice Terminology - William J. Stringer21
The Arctic Ice Dynamics Joint Experiment - Norbert Untersteiner
Sea Ice Observations by NOAA's National Environmental Satellite Service - E. Paul McClain33
U. S. Navy Global Ice Analysis and Forecasting - Edward A. O'Lenic43
Canadian Government Ice Services - W. J. Sowden
A Data Set on Northern Hemisphere Sea Ice Extent, 1953-76 - John E. Walsh49
ARCTIC SEA ICE: A SELECTED BIBLIOGRAPHY, 1965-7753
A. General56
B. Microscale Ice Characteristics
AUTHOR INDEX
PART 2
FOREWORD
ARCTIC SEA ICE: A SELECTED BIBLIOGRAPHY, 1965-77 (Continued)
C. Mass Budgets
D. Mesoscale and Macroscale Ice Characteristics
E. Ice Drift
F. Freeze-Up, Ice Growth, and Thickness
G. Break-Up, Leads, Polynas
H. The Ice-Ocean-Atmosphere System
I. Remote Sensing
J. Ice Forecasting
AUTHOR INDEX241
ERRATUM TO GD-1

Sea Ice Conditions in the Arctic

W.F. Weeks
Cold Regions Research and Engineering Laboratory
Hanover, New Hampshire, U.S.A.

This part of the original report describes in general terms the types of ice found in the Arctic, the terminology used to describe it, the main factors controlling the physical property variations of the ice, and the seasonal variations in ice conditions.

Terminology and Classification

Much of the sea ice terminology originated with the whaling industry which flourished around Greenland from the 17th century and spread to the North American Arctic in the 19th century. Whalers operating in the ice devised terms to describe what they saw, and these terms gradually found their way into the reports of the British Navy, which often used whalers as ice masters. There the terms became accepted and standardized to some degree. Eventually the terminology came to be used by national groups engaged in ice reconnaissance, and recently it has been standardized on an international basis by the World Meteorological Organization (1970).

This report uses the WMO terminology as much as possible. However, because it was developed primarily for ice reconnaissance, it is necessary to modify and supplement it in a discussion focused on applied problems. A complete list of definitions of ice terms used here is given in appendix I. Where possible, we have shortened the WMO definitions. For a useful summary of the WMO terminology, the reader is referred to Dunbar (1969) or to the original standardization document, which is presented in a multilingual, illustrated glossary form (WMO, 1970). Other good illustrated ice glossaries have been prepared by the U.S. Navy Hydrographic Office (1952) and by Armstrong et al (1966).

A summary of terms commonly used to describe the genetic history of a specific piece of sea ice is shown in figure 1. The overall format of the chart was suggested by Wilson, Zumberge, and Marshall's (1954) classification of lake ice, and Transehe's (1928) and Hela's (1958) genetic classification of certain aspects of sea ice. A typical history for ice in the Arctic Ocean is traced with a heavy line. In addition, a summary of terms relating to development, concentration, floe size, and arrangement is given in table 1. Some of the development terms (dark and light nilas, grey and grey-white ice) describe rather arbitrary differences in ice thickness that do not correspond to any significant physical change in ice characteristics; others (shuga, grease ice, pancake ice) describe slight differences in the characteristics of the initial ice cover that are caused by changes in the atmospheric or oceanographic conditions during initial ice formation. As the ice thickens during a winter's growth, these slight variations in initial ice characteristics become unimportant. The most important distinction related to the age of the ice is between first-year ice that has not been through a summer's melt season and old ice which has. This is important because the flushing of fresh surface melt water through the ice cover during the summer causes significant changes in the physical properties of the ice. Another important distinction is between fast ice, which is attached solidly enough to the shore that its movement is small, and pack ice, which is not solidly attached to the shore and may experience daily movements as large as 20 km.

Formation and Structure of Sea Ice

A calm body of natural sea water with a salinity of 35*/.. will begin to freeze when the water temperature reaches -1.8°C. For this to occur, the air temperature must be even lower. Ice begins to form at a few points where stable crystallization nuclei occur. A skim ice sheet forms with rapid lateral (as opposed to vertical) growth. The growth occurs by accretion to the underside of the sheet and to its lateral edges at a rate dependent on temperature. It is generally believed that the lower the air temperature, the smaller the grain size in the initial ice skim, but this has not yet been verified. In the initial skims of such ice sheets, most of the ice crystals have c-crystallographic axes that are vertical (normal to the plane of the ice sheet). This orientation is favored because the plate-like early-formed ice crystals tend to float in the most geometrically stable position (i.e., with their close-packed planes, which are the planes of most rapid ice growth, oriented parallel to the ice/water interface). Turbulence in the water during freezing favors abundant nucleation and increases the abrasive action between crystals. This results in the formation of a thick slushy layer of ice. When the slush congeals, the consequent ice cover is usually several centimeters thick, fine grained, equigranular, and with a random c-axis orientation.

*Reprinted from the AIDJEX Bulletin, no. 34, Dec. 1976, p. 173-205. Published with permission of the Editor, AIDJEX Bulletin.

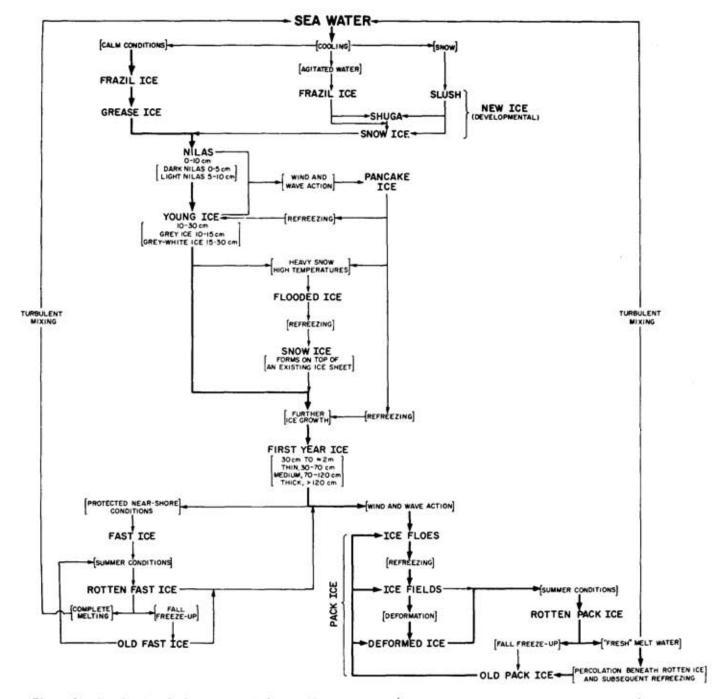


Figure 1. Sea ice terminology arranged in genetic sequence. (For detailed definitions see appendix 1.)

Once a continuous ice cover has formed, there is competitive growth among the differently oriented crystals that occur at the ice/water interface. The favored crystals have their c-axes oriented in the horizontal plane. This corresponds to orienting the crystallographic planes of most rapid growth parallel to the direction of heat flow. The c-axis horizontal orientation develops quite rapidly and is usually found by the time the ice sheet is 10-20 cm thick. The physical properties of the ice are highly dependent upon the orientation of the ice structure relative to the direction of loading. Once the c-axis horizontal orientation is well developed, the ice has the characteristics of the so-called columnar zone in metal ingots with a gradual increase in grain size downward as the distance from the initial ice/air/water interface increases. Most grain sizes determined for sea ice are small (in the range of a few centimeters or less). However, it has been speculated (Peyton, 1966; Campbell and Orange, 1974) that in thick first-year or multiyear ice, very large ice crystals occur that

Table 1. Terms related to arctic sea ice (Dunbar (1969)).

Development	Concentration	Floe Size	Arrangement
### ice Compact (10/10) Giant (> 10 km)	Ice field large (> 20 km) medium (15-20 km) small (10-15 km) Ice patch (< 10 km)		
Nila8 dark (0-5 cm) light (5-10 cm) rind (to 5 cm)	Close (7-8/10) Open (4-6/10) Very open (1-3/10)	Small (20-100 m) Ice cake (2-20 m) Small ice cake	Belt (width 1-100 km) Tongue (length to several km) Strip (width 1 km or less)
Pancake ice	Open water (< 1/10)		
Young ice grey (10-15 cm) grey-white (15-30 cm)	Ice free (no ice)	(Brash ice is accumulation of small ice cakes)	
First-year ice thin (30-70 cm) medium (70-120 cm) thick (> 120 cm)	Č		
Old ice second-year multiyear			

have lateral dimensions of meters to even many tens of meters. If this proves to be true, it could introduce an interesting anisotropic effect into problems involving the mechanics of thick ice sheets.

As the ice crystals grow downward into the underlying sea water, the details of the temperature and composition at the ice/solution interface are such that each ice crystal develops a highly irregular dendritic interface. This interface is composed of a series of plates of pure ice that protrude downward into the sea water and are separated by layers of brine. The width of the plates (from the center of one brine layer to another) is called the plate spacing and is a function of the growth conditions. In the lowest 2.5 cm of the ice sheet, one platelet does not connect laterally with the next and the ice does not have an appreciable tensile strength. Once bridging occurs laterally between the plates, brine is physically entrapped within the ice, producing a series of elongated brine pockets. It is the arrays of brine pockets trapped within the sea ice between the ice plates that produce the characteristic sea ice substructure seen in horizontal thin sections. Each single ice crystal is composed of a "pocket" of plates, and each plate is partially separated by an array of brine pockets.

The strength of the ice is determined primarily by the amount of ice-to-ice connections between the plates. This is controlled by the volume of brine occurring within the ice, with the brine pockets reducing the areal percentage of ice-ice bonding between the individual platelets of each sea ice crystal. Therefore, it should be possible to express sea ice failure strengths in the form $\sigma_f = \sigma_0 \ (1-\psi)$, where σ_0 is the basic strength of sea ice (i.e., the strength of an imaginary material that contains no brine but still possesses the sea ice substructure and fails as the result of the same mechanism which causes failure in natural sea ice), and ψ is the "plane porosity," or relative reduction in an area of the failure plane as the result of the presence of brine and air inclusions. The experimentally determined value of σ_0 is close to the failure strength of bubble-free lake ice. There are a variety of models that have been developed to relate ψ to the brine volume ν_b . A review of this subject can be found in Weeks and Assur (1967, 1969).

The exact functional form of the σ_f versus ν_b equation depends upon how the brine pockets change shape with changes in ν_b . Experimental observations show that the simplest relation (linear) results if σ_f is plotted against $(1-\nu_b^{\frac{1}{2}})$. Many other sea ice properties can also be expressed as functions of ν_b , with the elastic modulus and dielectric constant proving to be proportional to $(1-\nu_b)$ and $1/(1-3\nu_b)$ respectively. It would undoubtedly prove useful to develop a general theory for the variations in the properties of sea ice in terms of recent theoretical work that has been undertaken on property variations in multiphase media.

To determine the brine volume at any level in a sheet of sea ice, its temperature and salinity profiles must be known. Although the details of the chemistry of the brine in sea ice are rather complex, with different hydrated salts crystallizing out at low temperatures (Assur, 1958), for most purposes sea ice can be treated as a simple ice-brine system at temperatures above -22°C, and a simple linear relation is available for calculating brine volume given the ice temperatures and salinities (Frankenstein and Garner, 1967).

For most engineering purposes, estimating the temperature at any location in a sheet of sea ice is fairly easy if the meteorology and the properties of the snow cover on the ice are known. The difficulty is in estimating the salinity profile of the ice sheet. The limited observations that are available on salinity profiles show that young sea ice has a C-shaped profile with the highest salinities (12 to 15°/...) occurring in newly formed ice. As the ice thickens and ages, brine gradually drains down and out of the ice until at the end of a year's growth the ice has an average salinity of 4 to 5°/... This decrease in salinity with ice thickness (age) is shown in figure 2 (Cox and Weeks, 1974), which presents field data obtained at several locations in the Arctic.

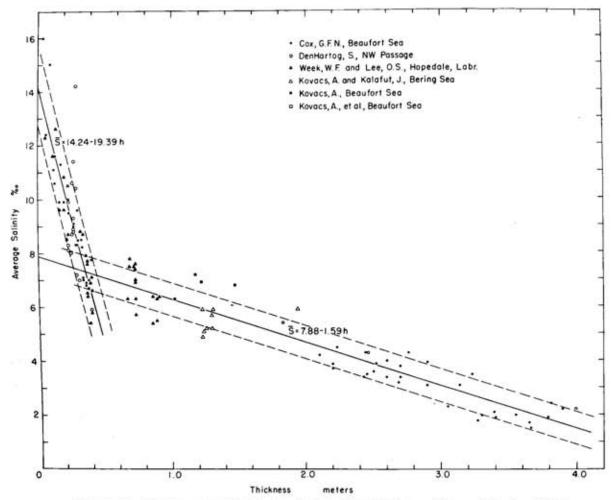


Figure 2. Average salinity of sea ice vs. ice thickness (Cox and Weeks, 1974).

The most striking change in a salinity profile occurs during the first summer's melt season when low salinity (0 to 1°/...) surface melt water percolates down through the ice sheet. This flushing process produces a salinity profile whose values start at about zero near the surface and increase with depth to 2 to 3°/... near the bottom of the ice. This is the characteristic salinity profile for multi-year ice. Figure 3 shows a typical first-year ice salinity profile (100 cm), a profile at the start of the melt season (200 cm), and a multiyear ice profile (300 cm). The importance of the brine volume profile cannot be overemphasized; it is the principal parameter controlling the large variations in the strength of sea ice.

The differences in properties between first-year and multiyear ice are particularly illustrative in this regard. First-year ice is thin (0 to 2 m), being limited by the amount of ice growth possible during one winter. Multiyear ice is generally thicker (2 to 4 m), with the limiting thickness being specified by the ice thickness at which the winter's ice growth (on the bottom) equals the summer's ice melt (on the top). Therefore, the surface and average temperatures of the thicker multiyear ice are invariably lower during the winter. In addition, because of the extensive desalination process which occurs during the summer melt period, multiyear ice also has a very low salinity. This combination of low temperature and low salinity results in a very low brine volume, which produces a high strength. Some multiyear ice may also have recrystallized. Sea ice can therefore be classed by age: thinner, weaker first-year ice; and thicker, stronger multiyear ice.

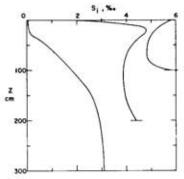


Figure 3. Representative salinity profiles for 100-cm thick first-year ice, 200-cm first-year ice at the start of the melt season, and multiyear ice (Weeks and Assur, 1967).

Other important aspects of the pack are produced primarily by the surface forces that are exerted on the ice by the atmosphere and the ocean. Cracks in sea ice are quite common and occur on several scales. When a long crack opens up, the resulting open water area is called a lead. The large leads in the Arctic Ocean occur in consistent patterns that presumably can be predicted by an adequate airice-ocean model. Leads offer lines of least resistance for ship travel through the pack, but their behavior is so highly dynamic that shipping-route planners would need near real-time information to take advantage of lead patterns.

During most of the year, a newly opened lead freezes within a few hours, and 30 cm of ice forms within 5 to 15 days depending upon the meteorological conditions. When divergence stops and the pack starts to converge, it it this thinner ice that is crushed and pushed into the ridges and rubble fields that characterize pack ice. Some of these ridges are immense accumulations of deformed ice; sails as high as 13 m and keels as deep as 47 m have been observed. These form obstacles which must be considered by anyone who designs operational structures for the polar oceans. Based on our current limited knowledge of ridging, first-year ridges are commonly poorly frozen together and are much less resistant to penetration than multiyear ridges, which are massive pieces of low-salinity ice. In fact, next to ice islands, which are pieces of thick shelf ice from the north coast of Ellesmere Island, multiyear pressure ridges are believed to be the greatest obstacle to ships or structures operating on the edge of the Arctic Ocean.

Distribution, Deformation, and Drift

The mean maximum and mean minimum limits of sea ice in the Northern Hemisphere are shown in figure 4. At its maximum extent, the Arctic sea ice covers 15.1×10^6 km². Most of this ice, and almost all of the heavy multiyear ice, is contained within the essentially land-locked Arctic Ocean and its marginal seas. The more southerly seas in the north, such as the Bering and Labrador Seas and Baffin and Hudson Bays, contain primarily first-year ice. The one exception to this general rule is the East Greenland Sea, which serves as the main exit for heavy old ice leaving the Arctic Ocean. Because of the land-locked nature of the Arctic Ocean, the seasonal variation of the ice extent in the Arctic is only 20% to 25% of the maximum. In contrast, the seasonal variation of the ice in the Southern Ocean, which can drift freely toward the equator, is estimated as 75% of the maximum. The total area covered by sea ice in both hemispheres (40.6×10^6 km²) is more than 2.5 times the area covered by glacier ice, covering 7.8% of the earth's surface and 12.7% of the surface of the World Ocean. Clearly, sea ice is a geophysical entity of appreciable importance.

Much of what follows is based on visual assessments of the state of the ice cover compiled from ice reconnaissance flights and ship observations. Such observations are intended to provide an instantaneous series of quantitative assessments of complex topography in which the criteria for distinguishing between different ice types, ages, and degrees of deformation are, in many cases, both poorly established and difficult to apply. For instance, comparisons (Bushuev and Loshchilov, 1967) between visual observations and observations compiled later by careful study of aerial photographs show that there was a systematic tendency to overestimate the ice concentration by 14%, and the amount of pressure ridging, by 20%. Also, the error range in estimating the quantity of ice of different ages varied between 14% and 46%. Particular difficulty was encountered in estimating the area of old ice, which was consistently exaggerated by up to 40%, and in distinguishing between second-year and multiyear ice.

These problems should be kept in mind while reading the following. Nevertheless, as will be shown, the general trends documented by the ice observers are now being validated by more exact methods of remote sensing. However, data provided by remote sensing have not yet been collected over a sufficiently wide temporal and spatial scale to provide the general picture that is needed here.

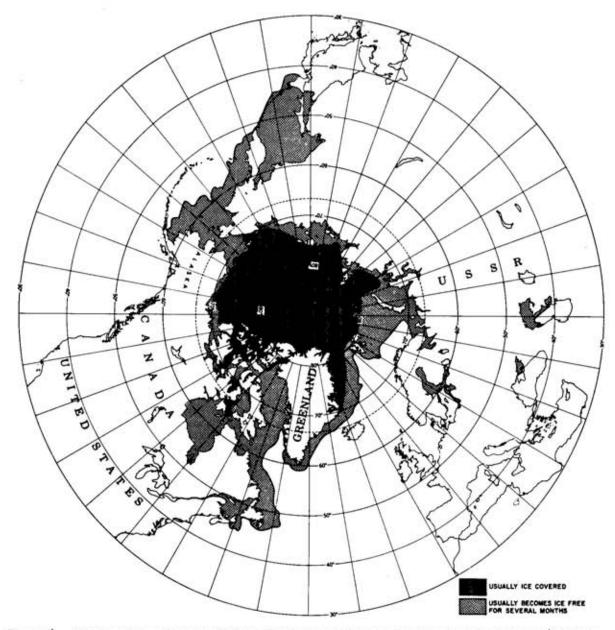


Figure 4. Mean maximum and mean minimum limits of sea ice in the Northern Hemisphere (Wittmann and Schule, 1966).

The Arctic Ocean

The most detailed compilation of information on sea ice conditions in the Arctic has been published by Wittman and Schule (1966). Their paper, a summary of information collected by the U.S. Navy "Birds Eye" ice reconnaissance flights, separates the Arctic Ocean into eight sectors. However, the data indicate that in a general way the Arctic Ocean can be separated into three main ice provinces (Wittmann, personal communication):

- A <u>Coastal Province</u>, consisting of a zone of shorefast ice bordered by a flaw zone of disturbed ice, and in <u>some locations</u>, by a recurring flaw lead.
- 2. An Offshore Province, primarily composed of relatively unstable first-year ice with a thickness of 2 m or less which has usually experienced a considerable amount of deformation. In the spring, the distinction between the first two provinces vanishes with the breakup of the fast ice and the melting of the great majority of the first-year ice located near the coast.
- 3. A <u>Central Arctic Basin Province</u>, which is by far the largest province of the three, and is composed mostly of multiyear ice. The amount of deformation in this province is commonly thought to be less than in areas near the coast. The possibility of further subdividing the Central Arctic Basin Province into subprovinces related to the major ice drift features in the pack will be discussed later.

The Coastal Province. The width of the Coastal Province depends upon the configuration of the shoreline and the presence of islands or shoal areas off the coast. Fast ice usually starts to grow in late September or October and thickens gradually throughout the winter, reaching a maximum of slightly more than 2 m in April. Close to shore, the fast ice is usually relatively undeformed. However, as both the width of the fast ice zone and the general ice thickness increase, zones of deformed ice are incorporated into the fast ice. These zones consist of ridges and frozen leads that formed either in the pack or at the fast ice edge. Multiyear ice floes may also become part of the fast ice; in fact at present, there is no reason to believe that the mix of ice types present in the Coastal Province is significantly different from the ice types present in the Offshore Province.

Two types of ridges would be expected to be particularly frequent near the edge of the fast ice: the grounded ridge and the shear ridge. When large pressure ridges form in shallow water areas, their keels may extend until they reach bottom. Once it becomes grounded, the ridge does not sink lower in the water as additional ice is piled upon its upper surface. Therefore, although sail heights of less than 10 m are the general rule, very high sails can form; heights of 30 m have been reported north of Greenland and along the Canadian Archipelago by Sverdrup, Peary and Stefansson (Zukriegel, 1935). The shear ridges are produced by lateral motion between the fixed fast ice and the pack, and are usually quite long and straight. The Plaisted Expedition observed a large shear ridge north of Ellesmere Island that extended at least 75 km (Aufderheide and Pitzl, 1970).

The northern edge of the Coastal Province is commonly marked by the flaw lead at the fast ice/
pack ice boundary. This lead opens and closes as the pack moves; it is several nautical miles wide at
its maximum width in winter. For short periods open water may exist in the lead; but more often,
because of the rapid ice formation during the winter, the lead will be covered with new ice. This new
ice deforms readily if the pack moves, producing small pressure ridges and abundant finger rafting.
When the flaw lead closes, the thin ice that has been formed is fractured and piled onto the sails of
the grounded ridges and ice island fragments that many times serve as islands in helping to fix the
location of the edge of the fast ice.

The Offshore Province. The Offshore Province contains a large amount of first-year ice in the winter, since it commonly has large ice-free areas in the summer. The width of the province is variable because the multiyear pack to the north may drift southward during the late summer to occupy much of the area that is normally ice free. North of the Alaskan coast, 200 km could be considered as a representative width for the province. The thickness of the first-year ice in the province will be equal to or less than the thickness of the undeformed fast ice located along the coast. Inasmuch as this relatively thin first-year ice lies between the thicker multiyear ice and a fixed boundary (the coast), it is characteristically highly deformed.

An impression of the variation in surface relief in parts of this province can be obtained from examining figure 5, which shows a laser profile of the upper ice surface taken on 17 April 1970 at roughly 60 nautical miles north of Prudhoe Bay. This very rough ice is predominantly first-year and contains ridges with sail heights between 4 and 5 m. A summary of representative winter and summer ice conditions for the Offshore Province based on the Birds Eye observations is given in table 2. According

Table 2. Ice conditions in the Offshore Province

100			Season		
Source	Subject	,	Winter	Summer	
BIRDS EYE	Concentration (areal, %)	average range	99 70–100	78 8 - 100	
	Ice types (areal, %)	young winter multiyear	7 46 46	5 46 27	
	Topography (areal, %)	large ridges and hummocks (>3 m high)	21	15	
		small ridges and hummocks (<3 m high)	5	8	
	Number of water openings	>30 m/100 nm <30 m/100 nm	34 134	76 73	
Submarine	Topography (linear, %)	openings ice keels	98 12	9 91 7	

to these figures, 26% of the province area is deformed in the winter. Similar results have been obtained from aerial photographic surveys and sonar profiles which occasionally have reported zones several hundred kilometers wide that were covered more than 50% with deformed ice.

Figure 6 shows the histograms of ridge heights as well as the number of ridges per nautical mile as observed by Birds Eye flights over the Chukchi and Beaufort Seas (Offshore Province) in the winter. These results show a positive skew and suggest that ridges greater than 4 m in height are rare. Figure 7, which presents maps of the intensity of ridging as again estimated by the Birds Eye flights for the winter and summer periods, clearly shows a broad band of intense ridging (30 to 40 ridges per nautical mile) running parallel to the coast of the Canadian Archipelago and northern Alaska during the winter. This band corresponds roughly to the Offshore Province. Limited information suggests that floes in the Offshore Province are appreciably smaller than ice farther north and that rubble fields and areas of brash ice are particularly common.

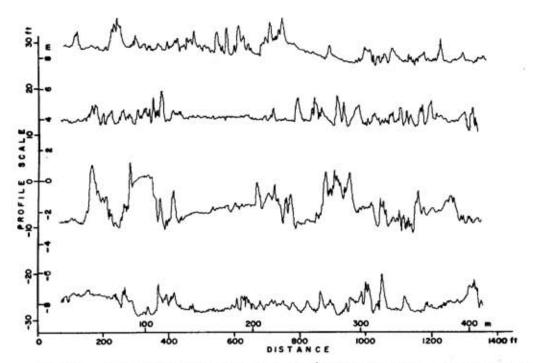


Figure 5. Laser profile of sea ice roughly 60 nautical miles north of Prudhoe Bay, Alaska. The profile runs consecutively from upper left to lower right. The zero locations of the profile are arbitrary.

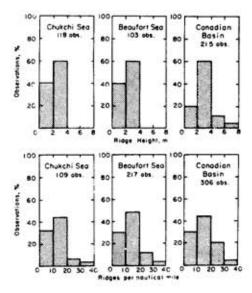


Figure 6. Winter frequency distributions of ridge heights and the number of ridges per nautical mile for the Chukchi and Beaufort Seas (Offshore Province) and the Canadian Basin (Central Arctic Basin Province).

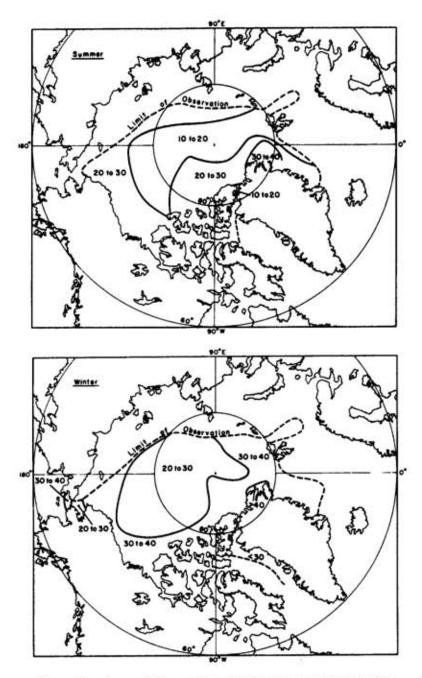


Figure 7. Maps of the number of ridges per nautical mile during the winter and during the summer. The dotted line indicates the areal extent of the data.

Summer ice conditions in this province are extremely variable. The location of the pack boundary ranges from nearshore to onshore to up to 200 nautical miles offshore. According to table 2, which summarizes observations in the ice-covered portions of the province, there is a sharp decrease in concentration associated with an increase in the number of water openings (i.e., the floe size decreases). There also appears to be an increase in the percentage of first-year ice and a decrease in the amount of multiyear ice. A slight decrease in ridge height, presumably due to melting and a marked decrease in the number of ridges per nautical mile, is also indicated. The latter may be caused by the melting and collapse of a number of ridges in the more highly deformed areas. During the peak of the melt season, a significant percentage of the surface of the drifting ice (up to roughly 60%) is covered with melt ponds, many of them deep and some completely perforating the ice cover.

The Central Arctic Basin Province. In the northern portion of the Offshore Province, there is a gradual increase in the amount of multiyear ice until old floes become the dominant aspect of the terrain. This marks the edge of the Central Arctic Basin Province, which covers the remainder of the

Arctic Ocean. Table 3 summarizes from Birds Eye data the ice conditions found in the province. The limited seasonal variation in the mean ice concentration and the large percentage of multiyear ice are notable features. The frequency distribution of ridge heights, as well as the number of ridges per nautical mile for the Canadian Basin (see Wittman and Schule, 1966), which is part of the Central Arctic Basin Province, is shown in figure 6. Again the histograms show a pronounced positive skew. Figure 7 suggests that during both the winter and summer the ridging intensity in the Central Arctic Basin Province is lower than in the Offshore Province. This general increase in ridging intensity is also suggested by the representative laser trace of multiyear ice from the Central Polar Basin (figure 8). Note the gentle undulating topography of the surface of the large old floes which are separated by distinct zones of ridging.

Table 3. Ice conditions in the Central Arctic Basin Province

			Sea	son
Source	Subject		Winter	Summer
BIRDS EYE	Concentration (areal, %)	average range	99 98 – 100	92 30-
	Ice types (areal, %)	young winter multiyear	17 81	4 27 61
	Topography (areal, %)	large ridges and hummocks (>3 m high)	21	23
		small ridges and hummocks (<3 m high)	4	14
	Number of water openings	>30 m/100 nm <30 m/100 nm	23 33	39 53
Submarine	Topography (linear, %)	openings ice keels	1 99 15	5 95 15

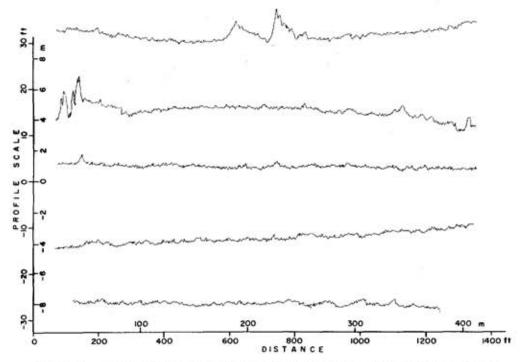


Figure 8. Laser profilometer trace of multiyear ice in the Central Polar Basin. The aircraft motion has not been removed. The profiles run consecutively from upper left to lower right. The zero locations of the profile scales are arbitrary.

Melt hummocks, which produce the characteristic surface of old floes and the striking difference between the topographies of multiyear and first-year ice, develop because of differential surface melting during the summer. Flat areas of smooth ice are formed between the mounds as the drainage channels refreeze. Pressure ridges, hummocks, and rubble fields, which are initially composed of angular ice blocks, are also rounded during the summer melt, producing large, smooth, rounded hummocks and ridges.

In the summer, melt ponds cover the surface of the ice in the Central Arctic Basin Province. Northward toward the Pole, the amount of surface melt presumably decreases, although this is not substantiated by field data. There is also a small (7%) decrease in the average amount of open water, and a drop in ridging intensity.

The general drift pattern of the ice in the Arctic Ocean has been gradually pieced together from studying the tracks of scientific stations situated on the sea ice, ice islands, and ships locked in the pack. Figure 9 is a generalization based on plots of such tracks. Two dominant drift features are evident, the most striking of which is the Transpolar Drift Stream stretching from the East Siberian Sea across the North Pole to the northeast of Greenland. The source of the ice in the Transpolar Drift Stream is the cold and relatively shallow water of the Siberian Continental Shelf which, because it is relatively ice free in the summer, serves as an area of rapid ice growth every fall. The ice that remains over the shelf in the summer is primarily concentrated into a series of local ice packs, such as the Aion and the Taimyr packs, which are associated with irregular coastlines or islands that impede ice drift (Dunbar and Wittmann, 1963). Because there is a general advection of ice northward from the Siberian coast, areas of thin, rapidly growing ice are common here even in winter. For an ice floe to make the transit from the Siberian Coast to the northeast of Greenland takes roughly five years (Koerner, 1970), about the time required for the floe to reach its maximum thickness of approximately 3 m (Yakovlev, 1962). During this time most of the ridges and hummocks in the stream still show slightly angular outlines.

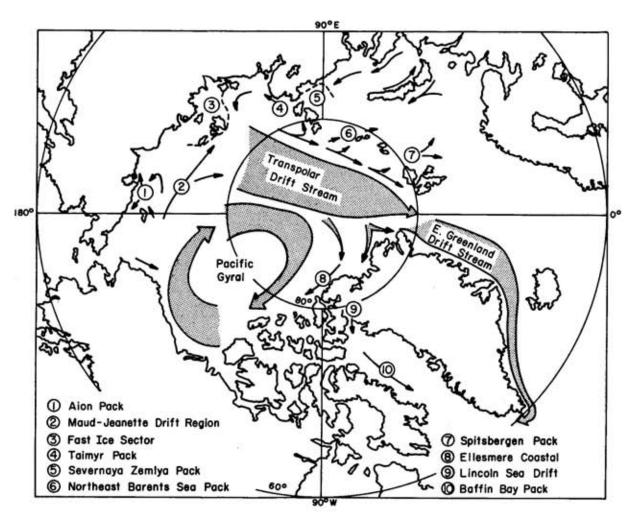


Figure 9. Major drift patterns of ice in the Arctic Ocean.

The other major drift feature, the Pacific Gyral, is a region of generally closed clockwise drift located between the Canadian Archipelago, the north coast of Alaska, and the North Pole. This region contains the oldest and heaviest ice present in the Arctic; floes can remain within the Gyre for more than 20 years. These old floes are covered with large, smooth, old hummocks that have gradually been rounded by many summers of ablation. The boundary between the Pacific Gyre and the Transpolar Drift Stream, although marked by the change in surface topography, seems to fluctuate from year to year. Floes drifting northward on the western edge of the Gyre may one year swing around the Gyre to once again enter the area of slow ice and drift north of Ellesmere Island and Greenland, while another time floes from essentially the same location will enter the Transpolar Drift Stream and exit from the Arctic Ocean via the East Greenland Drift Stream. This latter feature, combined with the flux of polar ice into the Barents Sea near Spitsbergen, accounts for the principal exit for ice from the Arctic Ocean.

A comparison of figure 9 with figure 7 shows another interesting feature of the Arctic pack. The most intense ridging in the Arctic Ocean occurs just off the coast of northeast Greenland, where the ice that splits away from the Transpolar Drift Stream to move westward to rejoin the Pacific Gyre is forced to turn the corner by the blocking effect of Greenland.

As might be expected, there are wide variations in the observed rates of ice drift in the Arctic Ocean. Mean annual net drift rates vary from 0.4 to 4.8 km per day, with the actual rates (including loops and other irregularities), as high as 2.2 to 7.4 km per day (Dunbar and Wittmann, 1963). Over shorter periods, monthly average values run as high as 10.7 km per day. When drift measurements are grouped according to area, there is a slight tendency for an increase in the net drift rates, as well as a decrease in the coefficients of meandering (length actually traveled/great circle distance) as one moves along the Transpolar Drift Stream toward the Greenland Sea. Both the lowest and the highest drift speeds within the Arctic Ocean are apparently found within the Pacific Gyre. In general, there appears to be a pronounced deceleration between the Pole and Ellesmere. From May 1954 to March 1957, T-3 covered a straight-line distance of only 440 km in this region, and, as of the time this was written, it was once again essentially motionless in the same general area after completing another trip around the Gyre. In the southern part of the Gyre, however, high drift speeds have been recorded, with the highest net rate being observed near the southern edge of the pack during the summer (the Karluk, 1913-1914, 7.0 km per day, according to Dunbar and Wittmann, (1963)).

The Marginal Arctic Seas

Inasmuch as the interests of AIDJEX have been primarily focused on the Arctic Ocean, the ice conditions in the marginal arctic seas will be described only briefly.

Because the Arctic Ocean is the main source for multiyear ice, the amount of multiyear ice found farther to the south is primarily related to the ease with which the ice of the polar pack can drift south and into the region in question. Therefore, as might be expected, there is quite a large amount of multiyear ice in both the northern Barents Sea and the Greenland Sea, which serve as the main exits for ice moving out of the Arctic Ocean. In the winter, the multiyear ice concentration is 58½ in the Barents Sea and 23% in the Greenland Sea. Much less multiyear ice is found in such regions as Baffin Bay and Bering Sea which are separated from the Arctic Ocean by relatively narrow straits. The straits, because they tend to restrict flow, may contain very highly deformed ice. Figure 7 suggests that the intensity of ridging in the winter in the Barents and Greenland Seas and in Baffin Bay is similar to that found in the Offshore Province of the Arctic Ocean.

It is also known that the ice near the southern edges of these ice packs is extremely broken and the floe size is quite small, presumably a result of wave-inducing fracturing. Ketchum and Wittmann (1972) have shown that during March 1971, mean multiyear floe size at the edge of the East Greenland pack was roughly 4 m and that even at a distance of 50 km into the pack, the maximum floe size had increased only to 45 m. Although the fracturing process did not produce large ridges, the surface of the resulting ice was extremely rough.

Drift rates comparable to the highest values found in the Arctic Ocean appear to be quite typical for the marginal arctic seas. Net drift rates of 7.4 km per day are frequently recorded, and during storm periods may be as high as 37 to 44 km per day (= 1 knot). As in the Arctic Ocean, the high rates usually occur near the edge of the pack in regions where the ice concentration is low.

It should also be noted that because most ice reconnaissance flights over the marginal seas have been more concerned with helping shipping avoid the ice than with documenting ice features within the pack, there is abundant information available on the location of the ice edge as a function of season. A useful summary of this information is given by Smirnov (1970), and several recent papers relating to this subject occur in Karlsson (1972).

Bibliography

- Armstrong, T.; Roberts, B.; Swithinbank, C. (1966) <u>Illustrated Glossary of Snow and Ice</u>. Cambridge, England, Scott Polar Research Institute, Special Publication no. 4, 1966. 60p.
- Assur, A. (1958) Composition of sea ice and its tensile strength. (In: Arctic Sea Ice. Washington, D.C., Academy of Sciences/National Research Council, Publication no. 598, 1958, p. 106-138.)
- Aufderheide, A.C.; Pitzl, G. (1970) Observations on ice regions of the Arctic Ocean. Arctic, v. 23(2), 1970, p. 133-136.
- Bushuev, A.V.; Loshchilov, V.S. (1967) Accuracy in aerial observations and mapping of sea ice. Arkticheskii i Antarkticheskii Nauchno-Issledovatel'skii Institut. Trudy, v. 257, 1967, p. 84-92.
- Campbell, K.J.; Orange, A.S. (1974) The electrical anisotropy of sea ice in the horizontal plane. Journal of Geophysical Research, v. 79(33), 1974, p. 5059-5063.
- Cox, G.F.N.; Weeks, W.F. (1974) Salinity variations in sea ice. <u>Journal of Glaciology</u>, v. 13(67), 1974, p. 109-120.
- Dunbar, M. (1969) A glossary of ice terms (WMO terminology). (<u>In</u>: <u>Ice Seminar, a Conference Sponsored by the Petroleum Society of C.I.M., Calgary 1968, Special volume 10. Canadian Institute of Mining and Metallurgy, 1969, p. 105-110.)</u>
- Dunbar, M.; Wittmann, W. (1963) Some features of ice movement in the Arctic Basin. (In: Arctic Basin Symposium, Proceedings, October 1962. Montreal, Arctic Institute of North America, 1963, p. 90-104.)
- Frankenstein, G.; Garner, R. (1967) Equations for determining the brine volume of sea ice from -0.5°C to -22.9°C. Journal of Glaciology, v. 6(48), 1967, p. 943-944.
- Hela, I. (1958) The Baltic Sea as an object of ice studies. (In: Arctic Sea Ice. Washington, D.C., National Academy of Sciences/National Research Council, Publication no. 598, 1958, p. 29-35.
- Karlsson, T., ed. (1972) Sea Ice: Proceedings of an International Conference. Held 10-13 May 1971, Reykjavik. National Research Council of Iceland, 1972. 309p.
- Ketchum, R.D.; Wittmann, W.I. (1972) Recent remote sensing studies of the East Greenland pack ice. (<u>In</u>: Karlsson, T., ed. <u>Sea Ice</u>: <u>Proceedings of an International Conference</u>. Held 10-13 May 1971, Reykjavik. National Reasearch Council, 1972, p. 213-26.)
- Koerner, R.M. (1970) Weather and ice observations of the British Trans-Arctic Expedition 1968-69. Weather, v. 25(5), 1970, p. 218-28.
- Peyton, H.R. (1966) Sea ice strength. Alaska. Univ. Geophysical Institute. Report UAG-182, 1966. 187p.
- Smirnov, V.I. (1970) Navigation in Ice and Scientific/Operational Services Abroad. Leningrad, Gidrometeozidat, 1970. 22lp.
- Transehe, N.A. (1928) The ice cover of the Arctic Sea, with a genetic classification of sea ice. (In: Problems of Polar Research. New York, American Geographical Society, 1928, p. 91-123.)
- U.S. Navy Hydrographic Office (1952) A Functional Glossary of Ice Terminology. Washington, D.C., U.S. Navy Hydrographic Office, 1952. 88p.
- Weeks, W.F.; Assur, A. (1967) Mechanical properties of sea ice. CRREL Monograph II C3, 1967. 80p.
- Weeks, W.F.; Assur, A. (1969) Fracture of lake and sea ice. CRREL Research Report no. 269, 1969.
- Wilson, J.T.; Zumberge, J.H.; Marshall, E.W. (1954) A study of ice on an inland lake. SIPRE Research Report no. 5, 1954. 78p.
- Wittman, W.I.; Schule, J.J. (1966) Comments on the mass budget of arctic pack ice. (<u>In</u>: Fletcher, Joseph O., ed. <u>Symposium on the Arctic Heat Budget and Atmospheric Circulation, Proceedings. Held 31 Jan.-4 Feb. 1966, Lake Arrowhead, Calif. Rand Corp. <u>Research Memorandum</u> RM-5233-NSF, 1966, p. 217-46.)</u>

World Meteorological Organization (1970) WMO Sea-ice Nomenclature: Terminology, Codes, and Illustrated Glossary. Geneva, WMO, Publication no. 259, Technical Publication no. 145, 1970. 147p.

Yakovlev, G.N. (1962) Ledoissledovatel'skie raboty v Tsentral'noi Arktike (Research on sea ice in the Central Arctic). Problemy Artiki i Antarktiki, v. 11, 1962, p. 47-57.

Zukriegel, J. (1935) Cryologia Maris (Study of Sea Ice). Praha, Geographical Institute Charles IV, 1935. 177p.

Appendix I

Ice Terminology

Ice terminology used in this paper is given below. Definitions marked with an asterisk either are not included in or are modified significantly from the definitions given in WMO Sea-ice Nomenclature: Terminology, Codes and Illustrated Glossary, WMO/OMM/BMO no. 259, 147p., published in 1970 by the World Meteorological Organization. Underlined terms are defined elsewhere in the list.

ANCHOR ICE

Submerged ice attached or anchored to the bottom, irrespective of the nature of its formation.

BELT

A large feature of pack ice arrangement, longer than it is wide, and from 1 to 100 km in width (cf. strip).

BESET

Situation of a vessel surrounded by ice and unable to move.

BRASH ICE

Accumulation of floating ice made up of fragments not more than 2 m across (small ice cakes), the wreckage of other forms of ice.

BREAK UP

A general expression applied to the formation of a large number of <u>fractures</u> through a compact ice cover, followed by a rapid diverging motion of the separate fragments.

BUCKLING*

The flexure of a floating ice sheet into a series of open folds as the result of the elastic instability of the sheet under lateral pressure. Buckling is usually observed only in thin ice.

BUMMOCK*

The underside of a hummock that projects down below the lower surface of the surrounding ice (comparable to a ridge keel).

CANDLING*

The separation of the elongate ice crystals in fresh and brackish-water ice into individual crystals (candles) as the result of differential melting along grain boundaries caused by the absorption of solar radiation.

COMPACTING

Pieces of floating ice are said to be compacting when they are subjected to a converging motion which increases ice concentration and compactness and/or produces stresses which may result in ice deformation.

COMPACTNESS*

The ratio of the area of the sea surface actually covered by ice to the total area of the sea surface under consideration. Therefore a compactness of 0 corresponds to ice free and a compactness of 1, to compact pack ice (cf. concentration).

CONCENTRATION

The ratio, in tenths, of the sea surface actually covered by ice to the total area of sea surface, both ice covered and <u>ice free</u> at a specific location or over a defined area (cf. <u>ice cover</u>). May be expressed in the following terms:

Compact pack ice -- concentration 10/10, no water visible.

Consolidated pack ice -- concentration 10/10, floes frozen together.

Very close pack ice -- concentration 9/10 to less than 10/10.

Close pack ice -- concentration 7/10 to 8/10, floes mostly in contact.

Open pack ice -- concentration 4/10 to 6/10, many <u>leads</u> and <u>polynyas</u>, floes generally not in contact.

Very open pack ice -- concentration 1/10 to 3/10.

CONVERGENCE*

Used to describe the condition when div v_i is negative (cf. divergence).

CONVERGING*

Ice fields and floes are said to be converging when they are subjected to a convergent motion that increases the concentration and compactness of the ice or increases the stresses in the ice.

CORE* (of a ridge or hummock)

The central portion of a ridge or hummock, usually below waterline, that because of pressure or the drainage and refreezing of low salinity melt water, has become frozen together into a strong, massive piece of ice.

Any fracture which has not yet parted.

DEFORMED ICE

A general term for ice which has been squeezed together and in places forced upward (and downward). Forms of deformation include rafting, ridging, and hummocking.

EVERGENCE*

Formally defined as div $v_1 = \frac{\partial v_x}{\partial x} + \frac{\partial v_y}{\partial y}$ where v_1 is the ice drift velocity. The divergence can be considered as the change in area per unit area at a given point. The word is also used to indicate a generally diverging motion in the ice.

DIVERGING

Ice fields or floes are said to be diverging when they are subjected to a divergent or dispersive motion, thus reducing the ice compactness and concentration, or relieving stresses in the ice (cf. converging).

DRAFT*

The distance, measured normal to the sea surface, between the lower surface of the ice and the water level.

FAST ICE*

Sea ice of any origin which remains fast (attached with little horizontal motion) along a coast or to some other fixed object.

FINGER RAFTING

Type of rafting whereby interlocking thrusts are formed, each floe thrusting "fingers" alternately over and under the other. Common in nilas and grey ice.

FIRST-YEAR ICE

Sea ice of not more than one winter's growth, developing from young ice; with a thickness of 30 cm to 3 m. May be subdiveded into thin first-year ice/white ice (30-70 cm), medium first-year ice (70-120 cm) and thick first-year ice (over 120 cm).

FLAW

A narrow separation zone between pack ice and fast ice, where the pieces of ice are in a chaotic state, that forms when pack ice shears under the effect of a strong wind or current along the fast ice boundary.

FLAW LEAD

A lead between pack ice and fast ice.

FLOE

Any relatively flat piece of sea ice 20 m or more across (cf. ice cake). Floes are subdivided according to horizontal extent:

Giant floe -- more than 10 km across. Vast floe -- 2-10 km across.

Big floe -- 500-2000 m across.

Medium floe -- 100-500 m across.

Small floe -- 20-100 m across.

FLOEBERG

A massive piece of sea ice composed of a hummock, group of hummocks, or a rubble field, frozen together and separated from any surrounding ice. It may have a freeboard of up to 5 m.

FLOODED ICE

Sea ice which has been flooded by melt water or river water and is heavily loaded with water and

FRACTURE

Any break or rupture through very close, compact, or consolidated pack ice (see concentration), fast ice, or a single floe resulting from deformation processes (cf. lead). Fractures may contain brash ice and be covered with nilas or young ice. The length may be a few meters or many kilometers.

FRACTURE ZONE

An area which has a great many fractures.

FRACTURING*

Process whereby the ice is permanently deformed and rupture occurs.

FRAZIL ICE

Fine spicules or plates of ice, suspended in water.

FREEBOARD*

The distance, measured normal to the sea surface, between the upper surface of the ice and the water level.

FROST SMOKE

Foglike clouds due to the contact of cold air with relatively warm water. Frost smoke can appear over openings in the ice or leeward of the ice edge and may persist while ice is forming.

GREASE ICE

A stage of freezing, later than that of <u>frazil ice</u>, in which the crystals have coagulated to form a soupy layer on the surface. Grease ice <u>reflects little light</u>, giving the sea a matte appearance.

GREY ICE

Young ice, 10-15 cm thick. Less elastic than nilas, it breaks on swell. Usually rafts under pres-

GREY-WHITE ICE

Young ice, 15-30 cm thick. Under pressure, it is more likely to ridge than to raft.

GROUNDED ICE*

Floating ice (e.g., ridge, hummock, ice island) which is aground (stranded) in shoal water.

HUMMOCK

A hillock of broken ice which has been forced upward by pressure. May be fresh or weathered. The submerged volume of ice under the hummock, forced downward by pressure, is called a bummock.

HUMMOCK FIELD*

An area of sea ice that essentially has all been deformed into a series of hummocks (cf. rubble field).

HUMMOCKING

Process whereby sea ice is forced into hummocks.

ICEBERG

A massive piece of ice of greatly varying shape with a <u>freeboard</u> of more than 5 m, which has broken away from a glacier and may be afloat or aground.

TOR BOUNDARY

The demarcation at any time between <u>fast ice</u> and <u>pack ice</u> or between areas of pack ice of different concentration (cf. ice edge).

ICE CAKE

Any relatively flat piece of sea ice less than 20 m across (cf. floe). If less than 2 m across, it is a small ice cake.

ICE COVER

The ratio of an area of ice of any concentration to the total area of sea surface within some large geographic locale; this locale may be global, hemispheric, or prescribed by a specific oceanographic entity, such as Baffin Bay or Barents Sea.

ICE EDGE

The demarcation at any given time between the open sea and sea ice of any kind, whether fast or drifting.

ICE FIELD

Area of pack ice greater than 10 km across (cf. ice patch), consisting of floes of any size. Sub-divided as follows:

Large ice field -- more than 20 km across. Medium ice field -- 15-20 km across. Small ice field -- 10-15 km across.

ICE FREE

No sea ice present. There may, however, be some icebergs present (see also open water).

ICE ISLAND

A large piece of floating ice with a freeboard of approximately 5 m, which has broken away from an arctic ice shelf. Ice islands usually have a thickness of 30-50 m, an area of from a few thousand square meters to several hundred square kilometers, a regularly undulating upper surface.

ICE LIMIT

Climatological term referring to the extreme minimum or extreme maximum extent of the ice edge in any given month or period, based on observations over a number of years.

ICE MASSIF

A concentration of sea ice (ice field) covering hundreds of square kilometers and found in the same region every summer.

TOR PATCH

An area of pack ice less than 10 km across (cf. ice field).

ICE RIND

A brittle shiny crust of ice formed on a quiet surface by direct freezing or from grease ice, usually in water of low salinity. Thickness to about 5 cm. Easily broken by wind or swell, commonly breaking in rectangular pieces (cf. nilas).

TCE SHEET*

A general expression for a laterally continuous, relatively undeformed piece of sea ice with lateral dimensions of 10 m or larger.

ICE SHELF

A floating ice sheet of considerable thickness, showing 2 to 50 m or more above sea level, attached to the coast. Usually of great horizontal extent and with a level or gently undulating surface. Nourished by annual snow accumulation and often by the seaward extension of land glaciers. Parts of it may be aground. The seaward edge is called an ice front.

KEELA

The underside of a ridge that projects downward below the lower surface of the surrounding sea ice.

LEAD*

Any <u>fracture</u> or passage through sea ice that is generally too wide to jump across. A lead may contain open water (open lead) or be ice-covered (frozen lead).

LEVEL ICE

Sea ice which has been unaffected by deformation.

MELT HUMMOCK*

A round hillock-shaped raised portion of the surface of the ice cover that is caused by differential ablation during the summer melt period.

MELT POND*

An accumulation of meltwater on the surface of sea ice that, because of appreciable melting of the ice surface, exceeds 20 cm in depth, is embedded in the ice (has distinct banks of ice), and may reach several tens of meters in diameter (cf. <u>puddles</u>).

MULTIYEAR ICE

Old ice 3 m or more thick, which has survived at least two summers' melt. The https://mww.ncentrologia.co, and the ice is almost salt-free. The color, where bare, is usually blue. The melt pattern consists of large interconnecting irregular puddles and melt ponds, and a well-developed drainage system.

NEW ICE

A general term for recently formed ice, which includes <u>frazil ice</u>, <u>grease ice</u>, <u>slush</u>, and <u>shuga</u>. These types of ice are composed of ice crystals which are only weakly frozen together (if at all) and have a definite form only while they are afloat.

NILAS

A thin elastic crust of ice up to 10 cm thick, with a matte surface. Bends easily under pressure, thrusting in a pattern of interlocking "fingers" (finger rafting). Dark nilas, up to 5 cm thick is very dark in color; light nilas, 5-10 cm thick, is rather lighter in color (cf. ice rind).

NIF

Ice is said to nip when it presses forcibly against a ship. A vessel so caught, although undamaged, is said to have been nipped.

OLD ICE

Sea ice which has survived at least one summer's melt. Most topographic features are smoother than on <u>first-year ice</u>. May be subdivided into <u>second-year ice</u> and <u>multiyear ice</u>.

OPEN WATER

A large area of freely navigable water in which sea ice is present in less than 1/10 concentration (see also ice free).

PACK ICE

Any accumulation of sea ice, other than <u>fast ice</u>, no matter what form it takes or how it is disposed (see also concentration.)

PANCAKE ICE

Predominantly circular pieces of ice from 30 cm to 3 m in diameter, and up to about 10 cm in thickness, with raised rims due to the pieces striking against one another. It may be formed on a slight swell from grease ice, shuga or slush, or as a result of the breaking up of ice rind, nilas, or, under severe conditions of swell or waves, grey ice. It also sometimes forms at some depth, at an interface between water bodies of different physical characteristics, and floats to the surface. It may rapidly cover wide areas of water.

POLYNYA

Any nonlinearly shaped opening enclosed in ice. Polynyas may contain <u>brash ice</u> or be covered with <u>new ice</u>, <u>nilas</u>, or <u>young ice</u>. If it is limited on one side by the coast, it is called shore polynya; if it is <u>limited</u> by <u>fast ice</u>, it is called a flaw polynya. If it is found in the same place every year, it is called a recurring polynya.

PRESSURE RIDGE

A general expression for any elongated (in plan view) ridgelike accumulation of broken ice caused by ice deformation (cf. P-ridge, S-ridge).

P-RIDGE*

A line or wall of broken ice that is formed when two adjacent floes move toward each other in a direction that is in general normal to the trace of the boundary between them. The surface expression of a P-ridge is commonly sinuous in plan view.

PUDDIE*

An accumulation of meltwater on the surface of sea ice. Puddles are usually only a few meters across and less than 20 cm deep. As puddles deepen as melting progresses, they become melt ponds.

RAFTING*

Process whereby one piece of ice overrides another; most obvious in <u>new</u> and <u>young ice</u> (cf. <u>finger rafting</u>) but common in ice of all thicknesses.

RIDGE

A line or wall of broken ice forced up by pressure. May be fresh or weathered.

RIDGING

The process whereby ice is deformed into ridges.

ROTTEN ICE

Sea ice which has become honeycombed and which is in an advanced state of disintegration.

RUBBLE FIELD*

An area of sea ice that has essentially all been deformed. Unlike hummock field, does not imply any specific form of the upper or lower surface of the deformed ice.

SAIL*

The upper portion of a ridge that projects above the upper surface of the surrounding sea ice.

SASTRUGI

Sharp, irregular, parallel ridges formed on a snow surface by wind erosion and deposition. On mobile floating ice, the ridges are parallel to the direction of the prevailing wind at the time they were formed.

SECOND-YEAR ICE

Old ice which has survived only one summer's melt. Because it is thicker and less dense than firstyear ice, it stands higher in the water. In contrast to multiyear ice, second-year ice during the summer melt shows a regular pattern of numerous small <u>puddles</u>. Bare patches and <u>puddles</u> are usually greenish blue.

SHEARING

An area of pack ice that is subject to shear when the ice motion varies significantly in the direction normal to the motion, subjecting the ice to rotatory forces. These forces may result in phenomena similar to a flaw.

S-RIDGE*

A line or wall of broken ice that is formed when adjacent <u>floes</u> move parallel to the boundary that separates them. S-ridges commonly are quite straight in plan view. The <u>sail</u> of a S-ridge also usually has one vertical or near vertical side.

SHEAR ZONE

An area in which a large amount of shearing deformation has been concentrated.

SHORE LAND

A lead between pack ice and the shore or between pack ice and an ice shelf or a glacier.

SHIICA

An accumulation of spongy white ice lumps a few centimeters across, formed from grease ice or slush and sometimes from anchor ice rising to the surface.

SLUSH

Snow which is saturated and mixed with water on land or ice surfaces, or forms as a viscous mass floating in water after a heavy snowfall.

SNOW ICE*

The equigranular ice that is produced when slush freezes completely.

STRIP

Long narrow area of pack ice, about 1 km or less in width, usually composed of small fragments detached from the main mass of ice and run together under the influence of wind, swell, or current (cf. belt).

THAW HOLE*

Vertical hole in sea ice formed when a melt pond melts through to the underlying water.

WEATHERING

Processes of ablation and accumulation which gradually eliminate irregularities in an ice surface.

YOUNG ICE*

Ice in the transition stage between <u>nilas</u> and <u>first-year ice</u>, 10 to 30 cm in thickness. May be subdivided into <u>grey ice</u> and <u>grey-white ice</u>. The expression <u>young ice</u> is also commonly used in a more general way to indicate the complete range of ice thickness between 0 and 30 cm (as in "the formation and growth of young ice"). Usually these differences in meaning are clear from the context of the discussion.

Fast Ice Terminology

William J. Stringer Geophysical Institute University of Alaska College, Alaska, U.S.A.

In all areas of science, terminologies have been developed to serve as shorthand descriptors of events, processes and structural features. Obviously, the greatest utility arises from the most precise terminologies. The biological classification system comes to mind as a very well-ordered terminology scheme. Sea ice terminology is most similar to the geomorphic terminology scheme, where descriptors name land forms in terms of their structure and appearance. However, while most geomorphic features are sufficiently permanent to allow particular examples to be cited as models which are available for scrutiny and discussion, this process is generally denied sea ice investigators. Furthermore, many sea ice descriptors have been proposed by persons having relatively site-specific and season-specific experience. The terms thus proposed may be inappropriately applied to other locations and seasons. This becomes particularly troublesome when persons from other disciplines wish to use sea ice nomenclature to relate ice conditions to other phenomena. The terminology they use may not be applicable to their geographical area of study and may presuppose ice conditions which really do not exist.

This problem appears to be greatest in the near-shore areas as a result of widely varying near-shore ice conditions and the large number of other disciplines requiring the use of sea ice nomenclature in those areas. The most frequently referred-to ice condition in the near-shore areas is <u>fast ice</u> (or <u>landfast ice</u> or <u>shorefast ice</u>). These words seem to imply a relatively simple concept: ice which is somehow fixed to or with respect to geographical features. Operationally, however, the question arises "how fixed?". From late winter through late spring, grounded ice ridges and other features along the Alaskan Beaufort coast are located out to the 20-m isobath and appear to serve as an anchoring mechanism for fast ice. Many investigators identify significant ridges near this isobath as the seaward limit of fast ice, because the ice is clearly less stable beyond the grounded ridges. On the other hand, for periods of up to six weeks, fixed ice can be attached to the seaward side of such grounded features and extend seaward several tens of kilometers. Many would deny that this is truly fast ice because it can be broken free with relative ease.

In the Canadian Beaufort, a sheet of ice has also been observed to extend to approximately the 20-m isobath (Cooper, 1974), but with the absence of grounded ridges for anchoring. Cooper, recognizing this distinction, used the term quasi-land fast to define such ice.

In the Canadian Arctic Islands, Jacobs et al (1975) discuss a sheet of <u>land fast ice</u> which extends seaward well beyond the 20-m isobath in which the presence or absence of grounded ridges is not significant. Furthermore, in some areas these ice sheets are semi-permanent, while the Beaufort fast ice recurs annually.

Along the Alaskan Chukchi coast a wide range of conditions exists, ranging from recurring polynyas adjacent to the coast north of Point Hope, to massive grounded ridge systems defining the seaward limit of fast ice off various seaward-extending land forms, to Cooper's <u>quasi-land fast ice</u> in the bights between these seaward-extending land forms (Stringer, 1977).

Off the Siberian coast, other conditions exist. Many ice features called stamukhi (Reimnitz et al, 1976) remain fixed in place throughout the melt season and act as anchor points for the next year's fast ice. This phenomenon also occurs occasionally along the Alaskan Beaufort coast. Reimnitz et al, have taken the seaward limit of the stamukhi zone to define the seaward limit of fast ice (figure 1).

For the past two years, I have been mapping near-shore ice conditions along the Alaskan coast as part of the Bureau of Land Management/National Oceanic and Atmospheric Administration's Environmental Assessment of the Continental Shelf. Being aware of the wide range of concepts associated with fast ice, I choose to use another term, contiguous ice, so that the reader of the maps will not jump to conclusions regarding the meaning of the term used. Contiguous ice has been defined as ice contiguous to shore and continuous in such a way that a person might walk to its edge. Hence, at times contiguous ice extends over one hundred km from shore in the Beaufort Sea region --- well beyond any grounded ridges. I have no particular attachment to the term contiguous ice and would rather use a term in common usage.

Weeks (1976) has proposed a sea ice nomenclature based on modifications of terms defined by the World Meterological Organization. Taken together, these terms define the boundary of <u>fast ice</u> in such a way that I have no objection to their standardization and would endorse their use.

The definition Weeks lists to describe fast ice is as follows:

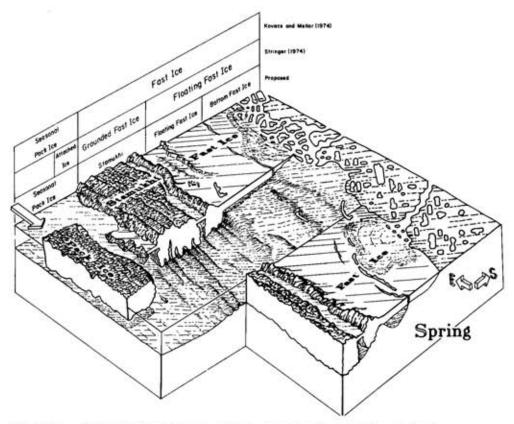


Figure 1. Seasonal development of ice zonation in relation to bottom morphology. Drawing by Tau Rho Alpha (Reimnitz et al, 1977).

Fast ice: sea ice of any origin which remains fast (attached with little horizontal motion) along a coast or to some other fixed object.

Even if Weeks' concept of <u>fast ice</u> were adopted, many ice features remain within the <u>fast ice zone</u> which several investigators would like to refer to by name. These include ice held firmly between the shore and grounded ridges; fast ice extending seaward from grounded ridges; ice which, although bottom-fast, does not touch shore; fast ice containing grounded multi-year fragments; and other ice conditions which are found within the near-shore area.

Reimnitz et al (1976), Kovacs and Mellor (1974), Barnes and Reimnitz (1974) and Stringer (1974) have all proposed nomenclature within the fast ice zone that could perhaps lead to adoption of a standardized nomenclature. However, it appears to me that a sufficient number of problems remain to require a collective effort on the part of current sea ice and other investigators to come to agreement concerning the terminology to be used.

It would be particularly useless to propose yet another set of descriptive terms here. I would like to propose that, with the growing industrial and governmental interest in processes and base line determinations in near-shore areas, a near-shore ice convention should be held to determine the state of knowledge of near-shore ice behavior. The convention should be organized so that an atmosphere of non-competitive cooperation exists, and a graphic nomenclature for near-shore ice terminology results.

References

Barnes, Peter W.; Reimnitz, Erk (1974) Sedimentary processes on arctic shelves off the northern coast of Alaska. (In: Reed, John C.; Sater, J.E., ed. The Coast and Shelf of the Beaufort Sea. Proceedings of a symposium held in San Francisco, 7-9 Jan. 1974. Arlington, Va., Arctic Institute of North America, 1974, p. 439-476.)

Cooper, Paul F., Jr. (1974) Landfast ice in the southeastern part of the Beaufort Sea. (In: Reed, John C.; Sater, J.E., ed. The Coast and Shelf of the Beaufort Sea. Proceedings of a symposium held in San Francisco, 7-9 Jan. 1974. Arlington, Va., Arctic Institute of North America, 1974, p. 235-242.)

Jacobs, John D.; Barry, R.G.; Weaver, Ronald L. (1975) Fast ice characteristics with special reference to the Eastern Canadian Arctic. Polar Record, v. 17(110), 1975, p. 521-536.

Kovacs, Austin; Mellor, Malcolm (1974) Sea ice morphology and ice as a geologic agent in the southern Beaufort Sea. (<u>In</u>: Reed, John C.; Sater, J.E., ed. <u>The Coast and Shelf of the Beaufort Sea</u>. Proceedings of a symposium held in San Francisco, 7-9 Jan. 1974. Arlington, Va., Arctic Institute of North America, 1974, p. 113-161.)

Reimnitz, Erk; Toimil, L.; Barnes, Peter W. (1977) Arctic continental shelf processes and morphology related to sea ice zonation, Beaufort Sea, Alaska. <u>AIDJEX Bulletin</u>, no. 36, May 1977, p. 15-64.

Reimnitz, Erk; Toimil, L.; Barnes, Peter W. (1976) Development of the stamukhi zone and its relation to arctic shelf processes and morphology, Beaufort Sea, Alaska. Final Report to NASA, 1976.

Stringer, William J. (1974) Morphology of the Beaufort Sea shorefast ice. (In: Reed, John C.; Sater, J.E., ed. The Coast and Shelf of the Beaufort Sea. Proceedings of a symposium held in San Francisco, 7-9 Jan. 1974. Arlington, Va., Arctic Institute of North America, 1974, p. 165-172.)

Stringer, William J. (1977) National Oceanic and Atmospheric Administration Outer Continental Shelf Environmental Assessment Program, Research Unit 257, 2nd Annual Report, 30 March 1977.

Weeks, Wilford F. (1976) Sea ice conditions in the arctic. AIDJEX Bulletin, no. 34, December 1976, p. 173-206.

The Arctic Ice Dynamics Joint Experiment

Norbert Untersteiner
Arctic Ice Dynamics Joint Experiment
Seattle, Washington, U.S.A.

*1. DESCRIPTION

Introduction

The Arctic Ice Dynamics Joint Experiment (AIDJEX) was conceived in 1969 as a highly focused and taskoriented program of data acquisition and mathematical modeling, aimed at answering the following fundamental questions: (1) How is large-scale sea ice deformation on short-time scales related to the external stress fields? (2) What is the relationship, on long time and space scales, between ice thickness distribution and mechanical properties? (3) How can the external stresses be derived from a few fundamental and easily measured parameters? (4) What are the mechanisms of sea ice deformation?

A difficult aspect, common to all these questions, arises from the choice of scales on which observations and calculations are to be made. On a scale of meters, sea ice behaves like a brittle plastic material, forming cracks in bending and thermal contraction, rafting and ridging, shearing along planes, or parting to form open leads and exposing the sea surface to the atmosphere. These small-scale events are essentially tractable by the working methods of engineering mechanics and amenable to laboratory-type experimentation. In a large aggregate of "ice floes" (1000 km), a large number of such events produce a mechanical and thermodynamic behavior that is not quantitatively understood. The primary purpose of AIDJEX is to acquire data and design a predictive mathematical model that can be used for short-term forecasts of ice movement and pressure, and that lays the groundwork for building sea ice into global climate models.

Experiment design

Much of the early work of AIDJEX was devoted to the definition of an optimal program of data acquisition that would yield the necessary information on stress and strain, and could be executed within given budgetary limits. Required are, at a number of points, data on atmospheric pressure, wind stress, water stress, and accurate location. Certain two-dimensional data from satellite-borne and airborne sensors are needed to estimate ice thickness distributions and to test some of the modeling assumptions pertaining to the behavior of the ice as a continuum (figure 1). In addition, the array of observation points must be smaller than the typical atmospheric pressure system (so that inaccurate higher-order derivatives in the computational schemes can be avoided), and must be larger than the average distance between inhomogeneities in the ice (so that each computational element contains a large number of them and can be assigned average properties).

The program summarized in the table is expected to provide the essential data to both "drive" and test the numerical model.

In order to resolve ice strain to the necessary accuracy, the distance between points (manned camps and data buoys) has to be measured to ±0.1%. This required the development of a new type of ice-going data buoy, equipped with automatic navigation satellite receivers. Doppler counts from these receivers were transmitted by high-frequency radio link to the central camp and computer-processed there. Eight such buoys were in operation in 1975, observing an average of eight location fixes per day. Atmospheric pressure and temperature data were transmitted by the same link. As a back-up, 10 data buoys equipped with the less accurate Random Access Measuring System (RAMS) transmitted their data via Nimbus 6. All buoys had battery power supplies expected to last for one year or longer (unless the buoy falls victim to a pressure ridge or a polar bear).

Modeling

Previous attempts to model the large-scale dynamics of sea ice were summarized by Rothrock (1975). These attempts, which in their basic formulation go back to Fridtjof Nansen, have in common that they either consider external forces only, and neglect the stress transmitted through the ice, or approximate the latter by severely simplifying assumptions.

^{*} Part 1 is reprinted as excerpts from Untersteiner, Norbert, "Arctic Ocean," McGraw-Hill Yearbook of Science and Technology, 1975, p. 111-15.

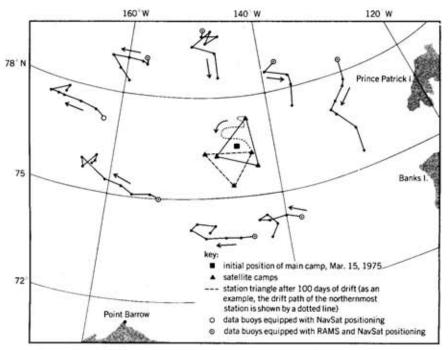


Figure 1. AIDJEX manned camp and buoy array in spring and early summer 1975 in the Beaufort Sea. The drift tracks of the buoys cover 40-90 days (depending on the date of deployment) and are plotted in 10-day increments.

AIDJEX observational program

Observation point	Experiment
Central station	Position, by Navy Navigation Satellite System (NavSat); root-mean-square error 50 m Atmospheric pressure (to ±0.1 mb, or 10 N/m ²)
	Wind vector
	Air temperature (at five levels on a 24-m mast)
	Solar and atmospheric net radiation
	Ocean current profile in the mixed
	layer (one roving current meter
	to 150-m depth, two fixed current meters at 2 and 30 m below the ice)
	Ocean temperature and salinity to 1000-m depth, by STD (salinity-temperature- depth)
Corner stations	Position, by NavSat, as above
	Atmospheric pressure (to ±0.2 mb)
	Wind vector, at 10 m
	Air temperature, at 2 and 10 m
	Ocean current profile in the mixed layer (as at central station)
	Ocean temperature and salinity (as above)
Data buoys	Positions, by NavSat (rms error 100 m) and by RAMS (expected rms error 5 km)
	Atmospheric pressure (±0.3 mb)
	Air temperature at 1 and 4 m
Remote sensing	Photographs, infrared and passive micro- wave images, laser and sonar profiles of ice topography, side-looking airborne radar (SLAR) images, LandSat images

The approach taken in formulating the AIDJEX model is that it must: (1) employ a constitutive law that combines a reasonable representation of small-scale phenomena (such as pressure ridging) with a plausible continuum behavior on the large scale; (2) satisfy the equations of motion (relating ice acceleration to all external and internal forces); (3) contain an explicit formulation of the conservation of mass (sources and sinks of ice computed by a thermodynamic submodel); and (4) state explicitly the conservation of mechanical energy (transformation of strain energy into potential energy, heat and surface energy).

Such a model has been formulated and tested successfully with data obtained from a pilot study performed in 1972. An important concept introduced in the model is the "ice thickness distribution." Since it is known that most pressure ridges are built up from thin ice, the fractional area covered by thin ice determines the compressive strength of a large assembly of "floes." If compression continues and more thin-ice area is converted to pressure ridges, a process comparable to strain hardening sets in. On a sufficiently large scale, the ice is assumed to always contain enough fractures so that it has no resistance to tension. In addition to the effect that deformation has on the ice thickness distribution, freezing and thawing (thermodynamic model) introduce changes which, in turn, affect the mechanical properties. The most important example of this effect is the rapid hardening by the formation of new ice during winter in open leads. Figure 2 shows in simplified form how the field data are processed to give suitable inputs for the model, which then computes all the necessary variables to predict strain and rotation in the field of grid points, as well as ice velocity, thickness distribution, and the state of stress in the ice. Data from the spring of the Main Experiment 1975 are being processed for use in the model.

Status of field work

With the experience gained in three pilot studies, especially one comprehensive three-station and buoy experiment in March and April 1972, the Main Experiment was deployed in March 1975. To establish a large camp on drifting sea ice, it is necessary to find a large, multiyear floe adjacent to a smooth frozen lead long enough (1300 m) and thick enough (1 m) to accommodate heavy cargo aircraft landings. Such a site was found in the target area centered at 76°N and 140°W, on March 12, 1975. Subsequently, about 900 metric tons of cargo were airlifted to this site. Three satellite camps were established on a circle of about 60-km radius, and 16 automatic data buoys were installed on a circle of about 300-km radius (see figure 1). By late April, the entire observational program as outlined in the table was in operation, and several missions by United States and Canadian remote-sensing aircraft had been flown (photography, passive microwave imagery, infrared imagery, SLAR, laser altimeter profiles). After Nimbus 6 was successfully launched on June 12, 1975, it was found that transmissions of 8 of the 10 RAMS buoys deployed earlier were being received by the satellite. Position, surface pressure, and air temperature were received via an hf radio link from eight NavSat buoys by a central computer at the main camp. At all manned camps, meteorological and oceanographic data were recorded, along with the navigation data, by a computer-operated magnetic tape recording system. Daily synoptic weather messages were transmitted for use by various national weather services. Data of all forms have been processed and stored by the AIDJEX Data Bank located at the University of Washington.

It should be noted that all structures placed on drifting pack ice are bound to be destroyed by the ice. Judicious placement can reduce but not eliminate this prospect. During summer, when the ice is bare and pockmarked by meltwater ponds, and fog and icing conditions are frequent, landings even by small aircraft are dangerous. During winter, darkness and cold hamper all outside activities. Therefore, an experiment that requires manned pack ice stations involves considerable risks, particularly one of irreparable equipment breakdown. The trend is clearly toward greater automation, use of expendable instrument packages, and remote sensing. AIDJEX may well be the last enterprise to use a number of long-term manned ice camps.

Participation

The prime supporting agency of AIDJEX was the National Science Foundation, Division of Polar Programs. The main source of logistical support was the Office of Naval Research-Naval Arctic Research Laboratory. Considerable contributions, both to operations and to the science program, were provided by the Canadian Polar Continental Shelf Project (Department of Energy, Mines, and Resources). The project headquarters was at the University of Washington, Seattle, providing science coordination and operations management. Other participating agencies and institutions were Columbia University, Oregon State University, McGill University, University of Alaska, Bedford Institute of Oceanography, NDAA, U.S. Geological Survey, U.S. Army Cold Regions Research and Engineering Laboratory, National Aeronautics and Space Administration, Environment Canada, and Canadian Geological Survey. The AIDJEX project was completed in 1977.

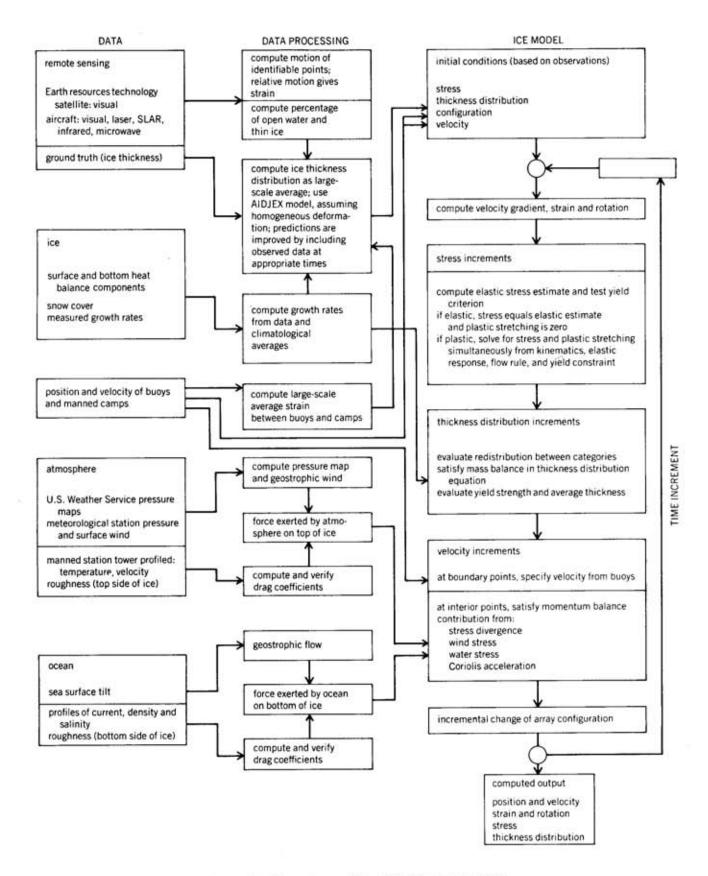


Figure 2. Structure of the AIDJEX sea ice model.

2. DATA AVAILABILITY

Introduction

The AIDJEX Data Bank is the primary repository for data acquired on the Beaufort Sea pack ice during the AIDJEX Field Test of 1972 and the AIDJEX Main Experiment of 1975-76. AIDJEX Bulletin, no. 19, March 1973, shows the data sets acquired during the first period. The purpose of this note is to outline the variety of data which has been validated and entered into the AIDJEX Data Bank from the second period. In addition to the source data, there are some postprocessed data sets and several supplementary supportive data sets supplied by outside sources.

These data are being used for the analysis of the air-ice-sea interactions and associated phenomena. Many articles published in the <u>AIDJEX Bulletin</u> relate to analyses of these data sets and some of the articles include a brief overview of the actual data.

Data in digital form are stored on magnetic tape and are housed at the Computer Center of the University of Washington. Duplicate copies of these tapes are held at the AIDJEX office for security. Non-digital data, such as remote sensing data in the form of satellite photographs and sample printouts of various data sets, are also housed at the AIDJEX office.

Any set of files or subfiles listed below may be obtained by writing to AIDJEX, noting the data files desired and the medium on which it should be produced. Digital data can be provided as a printout, as a set of keypunched cards, or on half-inch, seven-track magnetic tape. These would be accompanied by a narrative description of the file contents and the format of the data sets. The cost of these outputs will be approximately the cost of reproduction and mailing. Supplementary data such as satellite photos or weather maps are available for inspection at the AIDJEX office during business hours. Copies of these materials are best obtained from the original source.

All comments and inquiries concerning the AIDJEX Data Bank should be addressed to:

Murray J. Stateman, AIDJEX Data Manager 4059 Roosevelt Way N.E. Seattle, WA 98105 U.S.A.

Data Files

File 1. Position of the Manned Camps and Buoys in Latitude and Longitude Versus Time.

Approximately 10 positions were calculated each day for each operating station using the Transit Navigational Satellite or the Nimbus 6 satellite. Data for the manned camps were taken from 10 April 1975 to 20 April 1976. Data for buoys at various locations in the Beaufort Sea were taken from April 1975 to November 1976. Note that the lifetime of most buoys is of the order of six months. These data characterize the motion of the pack ice in the Beaufort Sea for all seasons of the year.

Data are organized in a time series for each station with a separation marker at the end of each 20-day period.

File 2. Smoothed Position, Velocity, and Acceleration for the Manned Camps and Buoys in Cartesian Coordinates.

Data from file 1 above have been postprocessed using a Kalman filter technique. In one form, sorting on time, data from each operating buoy are arrayed together at each 3-hour interval. In another form, sorting on station, position, and velocity are given as a time series, separately for each station. A variance measure accompanies each element of data to characterize its error.

File 3. Source Data for RAMS Buoys Tracked by the Nimbus 6 Satellite.

These position data have been provided by the NASA Goddard Space Flight Center. After decoding and editing the Goddard tapes, these data have been incorporated into file 1 above. Data have been acquired since the start of the Nimbus 6 operation in June 1975. Several land-based RAMS packages are included in order to determine the temporal and spatial accuracy of the tracking system.

File 4. Rotation of the Manned Camp Ice Floes.

The orientation of the ice floes, to which the Navigational Satellite positioning system was aligned, was determined together with the camp position. Each camp azimuth, with respect to true north, has been smoothed for the period 10 April 1975 to 22 April 1976. Angular position and rate of rotation for all camps is given at 3-hour intervals in a time-sorted data file together with error estimates for each data.

File 5. Ice Thickness and Snow Depth.

Periodic measurements were made at various sites near the manned camps. Statistical evaluation of ice and snow conditions were made from frequent measurements around a given site. Data are not continuous. Tabulations of available data for the period 10 April 1975 to 29 June 1975 have been published in AIDJEX Bulletin, no. 32, June 1976. Data to April 1976 is available in a similar form.

File 6. Ice Surface Profile.

One profile was taken using a laser altimeter in the NASA 990 as it traveled a 72-km track between two manned camps. A data point is a height above a reference plane every 0.4 m along the track. The measurements were made on 24 April 1975.

File 7. LANDSAT (ERTS) 1 and 2 Satellite Images.

Satellite photos of the Beaufort Sea region have been obtained for qualitative and quantitative analysis from the EROS Data Center. About 1,500 photos taken when visibility and cloud cover permitted are on file, Each photo covers a square region 100 miles on a side. Time periods are the spring and fall seasons of 1972, 1973 and 1975.

File 8. NOAA-4 and NOAA-5 Satellete Images.

Photos of the Arctic from Greenland to the Bering Straits have been received daily from NESS since 2 January 1975. Two images cover the belt between 70° and 80° N latitude. That is, each photo covers a square area about 600 miles on a side. During the period from November through January only IR photos are available, while both IR and visible photos are taken during the rest of the year. These are source data for examining large-scale ice movements in the Arctic as well as large-scale weather patterns.

File 9. Surface Level Air Pressure - Derived Data.

From the combination of National Weather Service surface pressure maps and pressures measured at scattered points in the Beaufort Sea, two-dimensional pressure contours have been derived for every 3-hour interval. These contours are a sixth order polynomial in X and Y, with the grid coordinates overlaying the Beaufort Sea region. The grid is rectangular and each element is 75 miles on the side. The coefficients of the polynomial are the data of this file. They can be used to determine the surface pressure at any point in the area at any 3-hour interval by translating latitude and longitude of the point to the grid coordinates and employing the polynomial coefficients for the time desired.

To date the coefficients have been calculated for the period 11 April 1975 to 19 July 1975. This work will continue until all coefficients to 30 April 1976 are obtained.

File 10. Geostrophic Surface Winds - Derived.

From the derived pressure data of file 9 above, geostrophic wind speed and direction at grid points and at AIDJEX stations are obtained. There are two separate files with data given every 3 hours during the corresponding time period.

File 11. Pressure Charts - Source Data.

Surface and 850-mb pressure charts prepared by the National Meteorological Center for the Northern Hemisphere have been received for 0 and 12 hours GMT each day since April 1975. These analog charts are used in the derivation of the digitized data of files 9 and 10 above.

File 12. Surface Level Meteorological Data.

Weather stations were operated at each of the AIDJEX manned camps from April 1975 through April 1976. Hourly averages of observed wind speed and direction at 10 m height and air temperatures at 2 m and 9 m height above the surface have been prepared. Time series for each camp are available for the full operating time period of the AIDJEX Main Experiment. There are separation markers between each 20-day interval.

File 13. Atmospheric Inversion Levels.

Inversion heights in the atmosphere were continuously monitored by Acoustic Radar at the manned camp designated as the main camp. Analog records were digitized at hourly intervals for the periods 13 April to 1 October 1975 and 5 November 1975 to 18 April 1976. Up to seven distinct inversion heights are given when they exist simultaneously.

File 14. Ocean Currents - Combined Files for Manned Camps.

The manned camps on ice floes served as floating platforms from which ocean currents were measured continuously at depths of 2 and 30 m. These are currents measured relative to the motion of the ice. One-hour averages of ocean currents combined with 1-hour geostrophic winds and 3-hour smoothed ice velocity (files 10 and 2) at each manned camp, for the full operating period of the AIDJEX program are available in a single file.

These data are sorted by camp, by time with separation markers between 20-day intervals.

File 15. Ocean Currents Combined with Position - Measured from RAMS Buoys.

Two RAMS spar buoys were deployed offshore in the Beaufort Sea in November 1975. They contained sensors which measured ocean currents at depths of 2 and 30 m. A magnetic compass heading for the buoy and internal bearing of the current sensors are given with the current data at 3-hour intervals. These data have been combined with buoy position data to allow for absolute current determination. One buoy operated until 1 October 1976 while the other provided meaningful data only until 28 March 1976.

File 16. Oceanic Mixed Layer Characteristics.

The upper ocean mixed layer is defined in depth by the point(s) at which a rapid change in salinity occurs. This layer was measured for surface temperature, surface salinity and depth(s) twice daily at each manned camp. All available measurements (one per day) were published in tabular form in AIDJEX Bulletin, no. 32, June 1976.

File 17. Ocean Depth.

The depth of the ocean beneath the Main AIDJEX Camp track was measured during two time periods. Acoustic soundings were taken every hour from 25 May to 3 August 1975 and from 18 December 1975 to 25 April 1976. Round-trip time of sound travel is given together with interpreted depth.

File 18. Surface Pressure, Validated, Offshore RAMS Buoys.

Four RAMS Buoys deployed offshore in the Beaufort Sea measured surface pressure. These measurements have been corrected for scale and sensor drift and have been smoothed and interpolated to 3-hour readings.

```
      Buoy
      207 was operational from 18 March 1976 to 1976
      28 August 1976

      Buoy
      1015 was operational from 1976 to 1976
      23 March 1976 to 1976
      30 September 1976

      Buoy
      1245 was operational from 1976 to 1976
      4 November 1975 to 1976
      10 October 1976

      Buoy
      1416 was operational from 1976 to 1976
      28 March 1976
      28 March 1976
```

The data are sorted by buoy, by time and are merged with buoy position in latitude and longitude.

File 19. Surface Pressure, Validated - AIDJEX Camps and Selected Buoys.

Navigational Satellite systems at the four manned camps and at nine buoys had pressure sensors to make detailed measurements not specifically included in the surface pressure charts of file 11 above. After appropriate corrections and calibration, these validated measurements were incorporated in the derivation of area-wide geostrophic winds (file 10). These source data are available together with their geographic position at 3-hour intervals. Data are sorted by station. The manned camps were operational from April 1975 to April 1976. Some of the buoys (supplemented by nearby RAMS Buoys) continued to be operational as late as 6 December 1976.

File 20. Weather Observations - Manned Camps.

Handwritten weather notes were logged daily by the observers in the manned camps. Wind velocity, surface pressure, temperature, visibility and weather were noted. These data are backups for the digitized data in the respective files noted above.

File 21. Logbook Entries - Manned Camps.

Informal notes concerning any events, performance of equipment, changes or calibration of sensors, etc., were recorded by members of the scientific groups. These entries are backups to the data collection procedures performed during the main AIDJEX experiment.

Data Being Processed But Not Yet Available

The following data sets are in the process of validation and calibration. They will be added to the AIDJEX Data Bank files and made available to the scientific community together with the files noted above.

File 22. Pilot Balloon (PIBAL) - Wind Speed and Direction

PIBAL measurements using two tracking theodolites were made each day at each manned camp during the AIDJEX Main Experiment.

File 23. Ocean Current Profile.

A current meter was lowered to a depth of 194 m and raised at a steady rate to determine the stratification of the ocean layers. This measurement was made twice daily at each manned camp. The analog outputs will be digitized to show time, depth, speed and direction at uniform depth increments.

File 24. Salinity and Temperature Versus Depth at Manned Camps.

Standard STD measurements were made twice daily at each manned camp during the AIDJEX Main Experiment.

Bibliography

AIDJEX Bulletin, no. 1-37, Sept. 1970-Sept. 1977.

Rothrock, D.A. (1975) The mechanical behavior of pack ice. Annual Review of Earth & Planetary Science, v. 3, 1975, p. 317-342.

U.S. Contribution to the Polar Experiment (POLEX); Part 1 Polex-Garp (North). Washington, D.C., National Academy of Sciences, 1974.

Untersteiner, N. (1974) Arctic Ice Dynamics Joint Experiment. Arctic Bulletin, v. 1, 1974, p. 145-159.

Sea Ice Observations by NOAA's National Environmental Satellite Service

E. Paul McClain

National Oceanic and Atmospheric Administration

Washington, D.C., U.S.A.

Introduction

Sea ice has been receiving increasing attention in recent years because of its importance to weather and climate, and perhaps also because of its usefulness as an index of global climate. Maykut and Untersteiner (1971) have stated that the surface albedo and its variations, which are almost totally a function of the presence or absence of ice and the condition of the ice, are probably the most important regional factors affecting the heat and mass budgets of the Arctic Basin in summer. Sea ice is the major factor that controls the exchange of heat and moisture between ocean and atmosphere in polar regions in winter. The heat and moisture flux into the atmosphere from open water, i.e., areas such as leads and polynya, are at least an order of magnitude greater than from the surrounding ice.

The ice cover in the Arctic and Antarctic is variable seasonally as well as on shorter and longer time scales. In order to monitor the seasonal patterns of heat and moisture fluxes over the polar oceans, one should systematically observe the location and extent of pack ice, its concentration, its condition, and the extent and position of open leads and polynya. Such surveillance also serves as an aid to navigation in polar waters (Vasil'ev, 1968). Reconnaissance aircraft are being used by several nations for this purpose, but their operation is too expensive for coverage of more than limited areas on an infrequent basis. The vast areas involved, their general remoteness, and the need for repetitive coverage make operational environmental satellites a particularly cost-effective platform for comprehensive and frequent monitoring of sea ice.

Description of NOAA's ITOS System

The NOAA (National Oceanic and Atmospheric Administration) series of Improved TIROS Operational Satellites (ITOS), which began in 1970, are placed in circular, sun-synchronous, near-polar orbits above the earth at a nominal altitude of 1450 km (Schwalb, 1972). Data are collected from a swath on earth about 3300 mi wide, providing contiguous, twice daily coverage as the satellite completes approximately 12.5 circuits of its orbit (passes) during each 24 hours of the earth's rotation. The ITOS are equipped with a Scanning Radiometer (SR) designed primarily to provide daily global coverage and local direct readout data for general meteorological purposes. The global coverage capability is possible because the data from two to three complete orbital passes can be stored on board the satellite for subsequent transmission to Command and Data Acquisition (CDA) stations (one is located on the coast of Virginia and the other in central Alaska).

That portion of the earth in view of the satellite whenever the satellite is above the horizon of the receiving station, can be received on simple and relatively low-cost receivers by direct broadcast from the spacecraft (Automatic Picture Transmission Service). APT-SR service has been available world-wide for over 10 years, and there are presently over 700 known receiving stations in some 120 countries. Some characteristics of the SR are found in table 1.

Another line-scanning radiometer carried on the ITOS is the Very High Resolution Radiometer (VHRR). The data from the VHRR is collected and transmitted primarily by local direct broadcast, and their chief use has been nonmeteorological, mostly for oceanographic and hydrologic applications, both research and operational. On-board tape recorder capacity permits a maximum of only 10 minutes of stored VHRR data (which covers an area about 3000 km on a side) per pass to be acquired when the spacecraft is remote from a CDA station. Direct broadcast VHRR data can be acquired by anyone with suitable receiving equipment, but this equipment is much more elaborate and expensive than that needed to receive APT data. The VHRR is an analog data system similar in many ways to the SR, but the VHRR has substantially better ground resolution (see table 1), especially in the infrared.

The next generation of U.S. polar-orbiting, operational environment satellites has its first launch scheduled for spring of 1978. The NASA prototype of this series is called TIROS-N, but subsequent NOAA-funded satellites will be a continuation of the NOAA ITOS series (Ludwig, 1974). The major improvements that TIROS-N will bring include the replacement of the SR and the VHRR by the Advanced Very High Resolution Radiometer (AVHRR) and on-board digitization of data before transmission from the satellite. This conversion is accomplished by an on-board data processor, which also reduces the stored 1-km resolution data to 4-km resolution. Such data compression reduces data volume to the point where it is practical to provide meteorological and oceanographic coverage on a global basis. Full-resolution measurements will

Table 1. Satellite sensors and data characteristics with reference to sea ice applications

Sensor	Spacecraft	Nominal Spectral band (um)	Nominal Resolution at nadir (km)	Swath Width (km)	Repeat Coverage
SR (Scanning Radiometer)	NOAA-5, 6, (operational)	0.5-0.7 or 0.5-0.9 10.5-12.5	3 . 5	3000	12 hr
VHRR (Very High Resolution Radiometer)	NOAA-5, 6, (operational)	0.6-0.7 10.5-12.5	1	3000	12 hr
AVHRR (Advanced VHRR)	NOAA (TIROS-N) (Operational; first launch in 1978)	0.55-0.9 or 0.58-0. 0.72-1.1 3.55-3.93 10.5-11.5 (11.5-12.5)	1-4	2800	12 hr
ESMR (Electrically Scanning Microwave Radiometer)	Nimbus 5 Nimbus 6	1.55 cm 0.8 cm	25 32	1200	12 hr 12 hr
SMMR (Scanning Multifre- quency Microwave Radiometer)	Nimbus-G SEASAT-A (1978 launch)	0.81 cm 0.81 cm	27 x 18 21 x 14	780 650	36 hr 36 hr
SAR (Synthetic Aperture Radar)	SEASAT-A	21.5 cm	25 m	100	36 hr
MSS (Multi-spectral Scanner System	LANDSAT 1, 2, C (late 1977 launch for C)	0.5-0.6 0.6-0.7 0.7-0.8 0.8-1.1 10.5-12.5	80 m	185	18-day
RBV (Return Beam Vidicon)	LANDSAT 1, 2,	0.475-0.575 0.580-0.680 0.690-0.830	80 m	185	18-day
	LANDSAT-C	0.55-0.72	40 m	185	18-day

still be available for direct readout service and for limited coverage via a stored-data mode. Conventional APT service also will continue. The AVHRR is to have four data channels: visible, reflected-infrared (IR), and two thermal-infrared (see table 1). Data from the two thermal-IR channels will be used for improved surface temperature computations at night. A five-channel version of the AVHRR is to be incorporated on a later satellite to enable highly accurate nighttime and daytime surface temperature determination. TIROS-N will also be equipped with a data platform location and data collection subsystem.

Sea Ice Applications of Polar Satellite Data

Visual band data from the SR. Employment of satellite vidicon photographs or radiometer line-sca images for detection and mapping of sea ice in the Arctic or Antarctic has emphasized photo-interpretation techniques to delineate the ice boundaries and features (McClain, 1974). One of the problems most encountered is the discrimination between ice, with or without a snow cover, and clouds, for all often have about the same reflectance in the visual range. By taking advantage of the conservative behavior of the ice fields compared with the often more rapidly changing cloud masses, careful study of the area of several successive days generally enables differentiation of ice-covered areas from just cloudy ones. It is helpful that ice often has characteristically different patterns, shapes, or texture than clouds. Furthermore, clouds can cross coastlines, cast shadows, or are partially transparent. The better the spatial resolution of the sensor, the more effectively photo-interpretation methods are employed.

Cloud filtering and suppression in visual satellite images can also be achieved by computer manipulation of the observed relative reflectances. One such method generates what are termed Composite Minimum Brightness (CMB) charts which retain and display only the lowest reflectances observed at each geographic grid element during the composing period. Lacking a means for internal calibration, McClain

(1973) developed a procedure for external calibration of the CMB values, and found characteristic brightness values corresponding to ice pack concentration, snow cover, and melting conditions. Wendler (1973) used a similar procedure to study ice movements in a small area of the Arctic Ocean off the shore of northern Alaska and to derive monthly mean albedo maps. A fairly complete set of Arctic and Antarctic CMB charts exists for the period 1967 to the present (a sample is shown in figure 1). The compositing period was five days for the pre-1975 CMB charts, but has been ten days since then.




Figure 1. Ten-day Composite Minimum Brightness chart for the Arctic generated from NOAA satellite Scanning Radiometer data (visible band) by retaining only the lowest reflectance value measured at each location during the compositing period.

Thermal-infrared data from the SR. Thermal infrared (IR) imagery and measurements from the SR on the NOAA satellites provide a means of mapping gross ice boundaries during the long winter periods of polar darkness, although the 8-km resolution SR-IR imagery generally is inferior to the 3.5-km visual (SR-VIS) imagery that can be used during the remainder of the year. When visible and thermal IR can be used jointly, preliminary results indicate that additional ice information, such as ice concentration and possibly thickness, can be inferred. An analysis of a small sample of daytime and nighttime IR data indicated that diurnal variations are up to three times greater over pack concentration of 7/10 or more than they are over concentrations of 6/10 and less (Barnes et al, 1972).

When a thermal infrared image is processed for general meteorological purposes, it possesses little or no contrast because the 16 or so distinguishable gray tones have been spread over the entire meteorological temperature range of over 100°C. Infrared scenes of ice need to be "enhanced" to make them more useful in ice studies. This is accomplished after digitization of the original analog data tape by redisplaying the data so that the available gray tones are spread only over the temperature range of primary interest, generally less than 30°C, thus heightening scene contrasts.

Since 1975 a product analogous to the CMB chart has been generated from SR-IR data. This product, termed the Composite Maximum Temperature (CMT) chart, retains and displays only the highest radiative temperature observed at each geographic grid element during the compositing period (presently 10 days). The CMT chart (a sample is given in figure 2) provides for coverage of the winter half of the year not covered by the CMB chart.

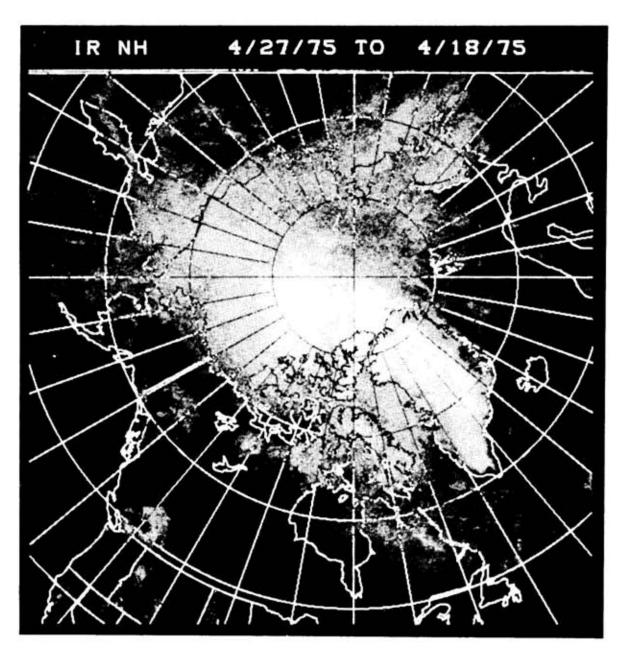


Figure 2. Ten-day Composite Maximum Temperature chart for the Arctic generated from NOAA satellite Scanning Radiometer data (thermal-infrared band) by retaining only the highest temperature value at each location during the compositing period. The gray-scale is such that above-freezing temperatures are displayed as black, and increasingly lower temperatures are shown in increasingly brighter tones.

Advanced ice applications with VHRR visible and infrared data. The relatively poor spatial resolution of the SR and earlier satellite data has limited the application of these satellite data to fairly coarse delineation of main pack ice boundaries and detection of large polynya. The VHRR visible and thermal infrared data available since 1973 represent a substantial gain in ice mapping capability from space. Cloud discrimination techniques are applied more effectively with the higher resolution images. Furthermore, details of floe, lead, and fracture patterns stand out clearly in the new data; improvement in ice information content is especially marked in the infrared imagery. Satellite imagery, particularly VHRR, has been used to study pack ice motions over periods of several days to weeks in the Antarctic (DeRycké, 1973) and in the Labrador ice stream (McClain, 1975), and to track large tabular icebergs in the Antarctic for periods up to ten years (Swithinbank et al, 1977). In addition to increasingly widespread use of VHRR data as images, statistical analyses of 32 x 32 arrays of VHRR-IR measurements over the Arctic Ocean in winter and early spring periods have been employed to discriminate multi-year ice, first-year ice, landfast ice, land, water, and clouds (LeSchack, 1975).

There is fairly complete VHRR coverage of the North American side of the Arctic Ocean from about Ellesmere Island westward over the Beaufort, Chukchi, Bering, and East Siberian Seas by direct readout to the Alaska CDA station (figure 3). Direct readout to the Virginia CDA station provides good coverage of the Hudson Bay and Labrador Coast areas. VHRR coverage elsewhere in the Arctic is irregular because it must be obtained using the stored data mode, and about the only areas for which very much imagery has been collected are Baffin Bay and the Greenland Sea (figure 4). Lower resolution SR data are almost always available for anywhere in the Arctic, but the IR images are not enhanced for ice scenes (Dismachek, 1977).

Operational applications of satellite data. Several operational sea ice products derived from photo interpretation of VHRR-VIS and VHRR-IR images are generated by NOAA and distributed by facsimile or mail (Dismachek, 1977). One is a composite weekly ice type and concentration chart covering the Bering, Chukchi, and Beaufort Seas bordering Alaska. The U.S. Navy has long used satellite imagery (SR and VHRR) in making arctic sea ice analyses and providing sea ice forecasts in support of Department of Defense operations (Potocsky, 1975). Great Britain's Meteorological Office also makes use of satellite information in their published ice charts for the Arctic.

Some Remarks on Current and Near-Future Research Satellites

The discussion above has been limited to ice observations from NOAA's operational environmental satellites. Among current research satellites, the two most recent of NASA's Nimbus series of polar-orbiting sun-synchronous satellites, Nimbus 5 and 6 (Sabatini, 1972), carry among their experimental sensors an Electrically Scanning Microwave Radiometer (ESMR). An important limitation on satellite sensing of sea ice at visible and infrared wavelengths is cloud cover, but microwave radiation between about 0.8 and 1.55 cm wavelengths is attenuated only slightly by clouds typical of polar regions (Zwally et al, 1977). Large microwave brightness temperature contrasts found at ice-water boundaries--due to emissivity rather than physical temperature differences--are observed readily through clouds, with first-year ice being somewhat more emissive than multi-year ice (Gloersen et al, 1973). Some of the Nimbus spacecraft also have been equipped to locate and collect data from free-drifting instrument platforms such as buoys emplaced in the pack ice (Martin, 1972). More details on the recent Nimbus spacecraft are given in table 1.

The 80-m resolution of the multispectral image data from the Return Beam Vidicon (RBV) and Multispectral Scanner Subsystem (MSS) on NASA's LANDSAT 1 and 2 (formerly called Earth Resources Technology-ERTS) has permitted the most detailed and precise interpretation and mapping of ice features ever possible from an earth satellite (Rango et al, 1973). The limited coverage afforded by the 185-km wide swath and the 9- or 18-day return cycle precludes virtually all operational use, especially when cloud obscuration and data processing delays are taken into account (U.S. National Aeronautics and Space Administration, 1976). LANDSAT data also can be used to delineate areas of melting pack ice because when an ice or snow surface becomes wet, its reflectivity diminishes sharply in the reflected infrared, but only slightly in the visible (Strong et al, 1971). Table 1 provides more information on LANDSAT's instrumentation.

As for the near future, the last in the Nimbus series, Nimbus-G, is scheduled for launch in mid1978, and a new NASA research spacecraft dedicated to ocean observation, SEASAT-A (U.S. Department of
Commerce, 1977), is planned for launch shortly thereafter (see table 1). Both will carry a Scanning
Multi-frequency Microwave Radiometer (SMMR), one channel of which is designed, like the ESMR, for gathering ice information at about 25-km resolution. Also on SEASAT will be a Synthetic Aperture Radar (SAR)
system. The SAR is designed to obtain images of extremely high spatial resolution, viz, 25 m, but
the areal coverage will be severely constrained by the 100-km wide limited-length swath widths,
SEASAT's orbit (maximum latitude of 72°), and data readout and processing restrictions. Finally,
NASA's LANDSAT-C, slated for launch in late 1977, differs from the first two spacecraft in this series
in that the RBV system is reduced to two television cameras operating in tandem to provide panchromatic
images having a ground resolution of 40 m. Also, the MSS will be equipped with a fifth band, this one
in the thermal infrared (see table 1). The LANDSATs are also equipped with data collection systems,
but they cannot locate drifting instrument platforms.

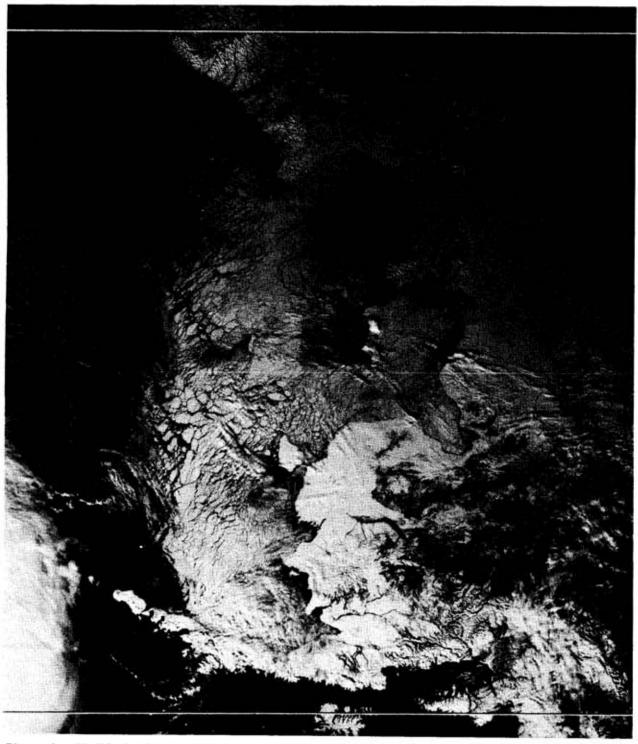


Figure 3. Visible-band image for the Bering Sea and adjacent areas generated from NOAA satellite Very High Resolution Radiometer data that was read out directly to a receiving station near Fairbanks, Alaska, on 25 March 1976.

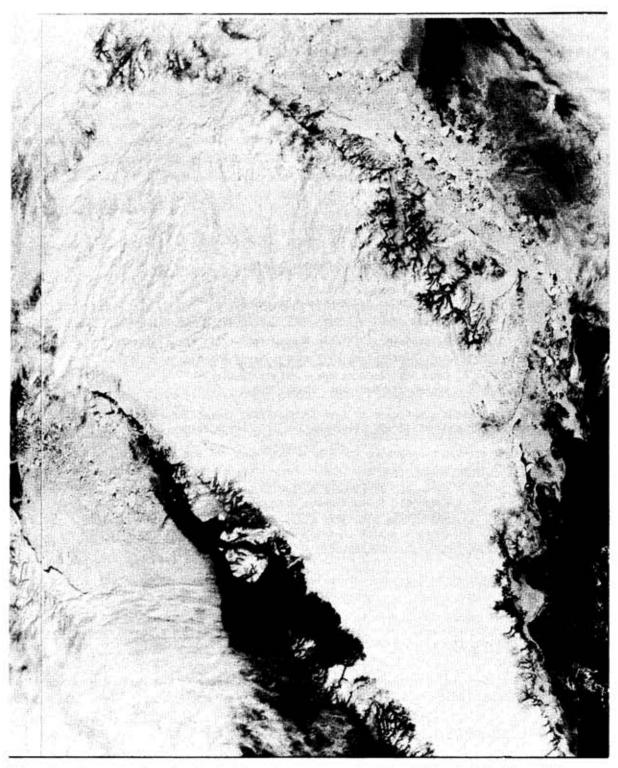


Figure 4. Image for Greenland and adjacent seas generated from NOAA satellite Very High Resolution Radiometer data (visible band) that was stored onboard the spacecraft and later read out to a receiving station on the Virginia coast on 16 May 1974.

Data Availability

Data from the NOAA series of operational environmental satellites and from SEASAT are available to all scientists from NOAA's Environmental Data Service (EDS) at the following address:

Satellite Data Services Branch, NCC World Weather Building, Room 606 Washington, D.C. 20233 U.S.A.

The EDS operates under a user charge and service policy that requires the recovery of the cost of reproduction of satellite data products. Direct billing for these products is handled through the National Climatic Center (NCC).

LANDSAT data may be obtained from the Satellite Data Services address given above or from one of the following:

EROS Data Center
U.S. Geological Survey
Sioux Falls, South Dakota 57198 U.S.A.

Canada Centre for Remote Sensing 2464 Sheffield Road Ottawa, Canada KIA 0Y7 Attention: LANDSAT User Service

Data requests from U.S. scientists for NASA's Nimbus spacecraft are available from:

National Space Science Data Center Code 601, Goddard Space Flight Center Greenbelt, Maryland 20771 U.S.A.

The NSSDC will furnish limited quantities of data to qualified investigators without charge. The NSSDC may establish a charge for production and dissemination if a large volume of data is requested.

All requests from foreign researchers for Nimbus data archived and available through NSSDC must be specifically addressed to:

Director, World Data Center A for Rockets and Satellites Code 601, Goddard Space Flight Center Greenbelt, Maryland 20771 U.S.A.

References

Barnes, J.C.; Chang, D.T.; Willand, J.H. (1972) Application of ITOS and Nimbus Infrared Measurements to Mapping Sea Ice. Final Report on NOAA/NESS Contract no. 1-36025. Allied Research Associates, 1972. 86p. NTIS: COM-72-11277.

DeRycke, R.J. (1973) Sea ice motions off Antarctica in the vicinity of the Eastern Ross Sea as observed by satellite. <u>Journal of Geophysical Research</u>, v. 78(36), 1973, p. 8873-79.

Dismachek, D.C., ed. (1977) National Environmental Satellite Service Catalog of Products. <u>U.S. National Oceanic and Atmospheric Administration</u>. NOAA Technical Memorandum NESS 88, 1977. 102p.

Gloersen, P.; Nordberg, W.; Schmugge, T.J.; Wilheit, T.T. (1973) Microwave signatures of first-year and multi-year ice. <u>Journal of Geophysical Research</u>, v. 78(18), 1973, p. 3564-72.

LeSchack, Leonard A. (1975) Potential Use of Satellite IR Data for Ice Thickness Mapping. Final Report on NOAA/NESS Contract no. 3-35384. Development and Resources Transportation Co., 1975. 33p. NTIS: PB-250 490.

Ludwig, G.H. (1974) The future polar orbiting environmental satellite system. (In: IEEE Electronics and Aerospace System Conference, Proceedings. Held 7-9 October 1974, Washington, D.C., 1974, p. 498-502.)

Martin, Patrick (1972) AIDJEX data buoy program. AIDJEX Bulletin, no. 14, 1972, p. 60-62.

- Maykut, G.A.; Untersteiner, N. (1971) Some results from a time-dependent thermodynamic model of sea ice. Journal of Geophysical Research, v. 76(6), 1971, p. 1550-75.
- McClain, E. Paul (1973) Quantitative use of satellite vidicon data for delimiting sea ice conditions. Arctic, v. 26, 1973, p. 44-57.
- McClain, E. Paul (1974) Earth satellite measurements as applied to sea ice measurements. (<u>In</u>: Bock, P. et al, ed. COSPAR. Approaches to Earth Survey Problems Through Use of Space Techniques: Proceedings of the Symposium Held in Constance, F.R.G. 23-25 May 1973. Berlin, Akademie-Verlag, 1974, p. 149-63.)
- McClain, E. Paul (1975) Potential Value of Earth Satellite Measurements to Oceanographic Research in the Southern Ocean. <u>U.S. National Oceanographic and Atmospheric Administration</u>. NOAA Technical Memorandum NESS 61, 1975. 18p.
- Potocsky, G.J. (1975) Alaskan Area 15- and 30-day ice forecasting guide. <u>U.S. Naval Oceanographic Office</u>. Special <u>Publication</u> no. 263, 1975. 190p.
- Rango, A.; DeRycke, R.J.; Greaves, J. (1973) Observations of arctic ice dynamics using the Earth Resources Technology Satellite. <u>Arctic</u>, v. 26(4), 1973, p. 337-39.
- Sabatini, R.R., ed. (1972) The Nimbus 5 User's Guide. Greenbelt, MD, NASA/Goddard Space Flight Center 1972. 162p.
- Schwalb, A. (1972) Modified Version of the Improved TIROS Operational Satellite (ITOS D-G). U.S. National Oceanic and Atmospheric Administration. NOAA Technical Memorandum NESS 35, 1972. 48p.
- Strong, A.E.; McClain, E. Paul; McGinnis, D.F. (1971) Detection of thawing snow and ice packs through combined use of visible and near-infrared measurements from earth satellites. Monthly Weather Review, v. 99, 1971, p. 828-30.
- Swithinbank, C.W.; McClain, E. Paul; Little, P. (1977) Drift tracks of Antarctic icebergs. Polar Record, v. 18(16), 1977, p. 495-501.
- U.S. National Aeronautics and Space Administration (1976) LANDSAT Data User's Handbook, Document no. 76SDS4258. NASA/Goddard Space Flight Center, Greenbelt, MD, 1976.
- U.S. National Oceanic and Atmospheric Administration (1977) NOAA Program Development Plan for SEASAT-A Research and Applications. Washington, D.C., U.S. National Oceanic and Atmospheric Administration, 1977.
- Vasil'ev, K.P. (1970) Use of meteorological satellite data as a navigation aid. (<u>In</u>: Vetlov, I.P.; Morskoi, G.I. Problems of Satellite Meteorology. Jerusalem, Israel Program for Scientific Translations, 1970, p. 46-57. NTIS: TT70-50001.) (Translated from <u>Gidrometeorologicheskii Nauchno-Issledovatelskii Tsentr SSSR. Trudy</u>, no. 36, 1968.)
- Wendler, G. (1973) Sea ice observation by means of satellite. <u>Journal of Geophysical Research</u>, v.78, 1973, p. 1427-48.
- Zwally, H.J.; Gloersen, P. (1977) Passive microwave images of the polar regions and research applications. Polar Record, v. 18(116), 1977, p. 431-50.

Appendix I

Acronyms

APT - Automatic Picture Transmission

AVHRR - Advanced Very High Resolution Radiometer

CDA - Command and Data Acquisition

CMB - Composite Minimum Brightness

CMT - Composite Maximum Temperature

ESMR - Electrically Scanning Microwave Radiometer

IR - Infrared

ITOS - Improved TIROS Operational Satellites

MSS - Multispectral Scanner Subsystem

RBV - Return Beam Vidicon

SAR - Synthetic Aperture Radar

SMMR - Scanning Multi-frequency Microwave Radiometer

SR - Scanning Radiometer

VIS - Visual

VHRR - Very High Resolution Radiometer

U.S. Navy Global Ice Analysis and Forecasting

Edward A. O'Lenic U.S. Navy Fleet Weather Facility Suitland, Maryland, U.S.A.

Introduction

The initial efforts in sea ice analysis and forecasting at the Naval Oceanographic Office (NAVOCEANO) in 1951 grew out of the need for sea ice support to MSTS (Military Sea Transportation Service) ships supplying DEW (Defense Early Warning) Line construction, starting with Thule Air Base. During this first year of heavy ship traffic in Baffin Bay, ice-inflicted damages to ships totaled 16 million dollars. The Navy Aerial Ice Observer program materialized in 1954, emphasizing ice analysis from aerial reconnaissance. During 1954 alone, over 2800 hours of aerial ice reconnaissance were flown to support expanded DEW Line construction. During the early 1960's, NAVOCEANO conducted PROJECT BIRDSEYE, an expanded ice reconnaissance program. As satellite resolution improved and data became routinely available, satellite imagery became the major data source for sea ice analysis. By 1972, a combination of low-resolution all-weather microwave satellite imagery, and high resolution visual and IR imagery, gave the Fleet Weather Facility Ice Operations Department a truly global, all weather, year-round sea ice analysis capability.

Over 170 organizations now receive products and services (table 1) regularly from the Ice Operations Department. This includes civilian and foreign customers as approved by the Chief of Naval Operations. The recent formation of the Navy/NOAA Joint Ice Center is designed to enhance our ability to respond to these latter groups.

Table 1. Operational sea ice products and services

Southern Ice Limit Eastern Arctic
Southern Ice Limit Western Arctic
30-Day Outlook for Northern Hemisphere
Arctic Data Limit
15 and 30-Day Forecast for Antarctic
Antarctic Data Limit
Special Request
Tailored Ice Message
Aerial Ice Message
Ship and Shore Observations
Ice Vectors
Flight Request

Products and Services

Two types of products or services are available:

- operational analysis, forecasts and outlooks prepared weekly, monthly, or yearly on a routine schedule; and
 - 2. detailed analyses and forecasts prepared on request, or on opportunity.

Probably the most important operational products are the weekly analyses of sea ice conditions in the Eastern Arctic, the Western Arctic, and the Antarctic. These are colored in a "traffic light" color scheme, whereby light concentrations are colored green; intermediate concentrations, yellow; and heavy concentrations, red. The concentration is expressed numerically in eighths.

Regions of particular interest, such as the Ross Sea or the Beaufort Sea along Alaska's North Slope, may be analyzed in great detail when ships request close support and routing information. These services are transmitted to the user via Naval Message. Requests for detailed ship-routing information increased by over 33 percent from 1976 to 1977.

Thirty-day forecasts and seasonal outlooks provide estimates of ice edge position, port-opening dates, and ice thickness distribution based on freezing degree days.

Satellite Imagery

Early sea ice analysis from aerial reconnaissance, ship, and shore station reports, revealed that ice age and thickness can be accurately estimated from its color or gray tone. This knowledge paved the way for ice analysis from satellite photographs (McClain, 1973, 1974, 1975; Wendler, 1973; Swithinbank, 1970; Gerson, 1975). Imagery available routinely to the Fleet Weather Facility includes microwave imagery with 25-km resolution, NOAA-5 scanning radiometer imagery with 5- to 10-km resolution, and NOAA-5 very high resolution imagery, with 1- to 2-km resolution.

Antarctic Operations

The Antarctic northern ice limit charts (U.S. Fleet Weather Facility, 1976) provide an opportunity to observe seasonal variations in ice conditions (figure 1). The maximum winter and summer ice conditions illustrate that

- 1. a large percentage of the Antarctic winter ice pack is first year ice;
- 2. maximum northern ice limits occur in the Western Hemisphere during late August;
- 3. multiyear ice hazard is greatest in the Weddell Sea and from the Palmer Peninsula to the eastern Ross Sea; and
 - 4. multiyear ice is minimal in the Eastern Hemisphere.

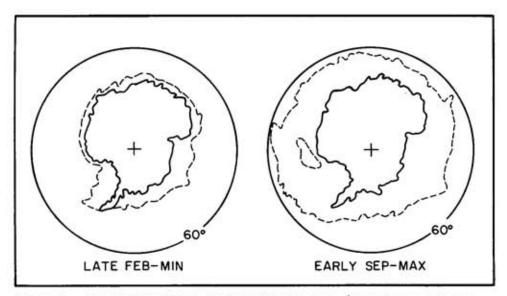


Figure 1. Seasonal variation in Antarctic ice pack (dashed lines depict the northern ice limit).

The small oval-shaped area in the winter ice pack is a region of lighter concentration, sometimes called the "south water", which appeared in three out of four years analyses (Wilheit, 1977). The weekly Antarctic analyses were also used to produce the schematic of the typical breakup pattern in the Ross Sea (figure 2). This was the breakup sequence forecast in the 1977 seasonal outlook for the Ross Sea and McMurdo Sound. Because the western Ross Sea is characterized by unrestricted northward ice drift, the pack covers a larger area, and the ice is relatively thin (generally less than 1 m) (Perchal, 1975). An open water lead forms along the Ross Ice Shelf and expands northward, while the northern pack edge recedes southward. These regions meet in mid to late January, the optimum time to safely transit to McMurdo.

Iceberg Location and Tracking

Icebergs and large ice floes are routinely observed in satellite imagery. Efforts at tracking such objects have been shown to be feasible (DeRycke, 1973; McClain, 1975).

In late 1967, a very large iceberg was observed off the Larsen Ice Shelf. The berg apparently calved from the ice shelf on the Princess Martha coast in early March 1967. This portion of the ice shelf is a rectangle approximately 45 by 85 km, and has an area, measured by planimeter, of approximately 3268 square kilometers. This is slightly smaller than the state of Rhode Island. During the years since 1967, the berg has traveled 18,000 miles, making slow progress through the Weddell Sea. The depth of the berg is estimated at 700 to 850 feet, with an additional 150 feet extending above the waterline. These

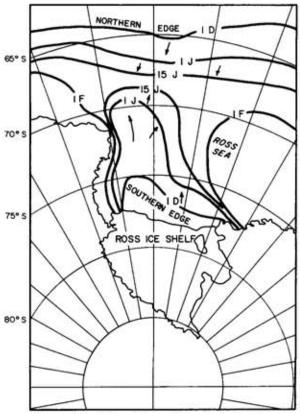


Figure 2. Schematic of typical breakup pattern in the Ross Sea during the summer operating season. D=December; J=January; F=February.

estimates are based on known depths near the Ronne Ice Shelf, where the berg grounded in early 1970 (Bryner, 1976). The approximate volume of the berg is 8.8×10^{11} m³, which corresponds to about 8.9×10^{14} liters (2.3×10¹⁴ gallons) of water.

Summary and Recommendations

Since 1972 the Fleet Weather Facility Ice Operations Department has produced global sea ice analyses and forecasts on a year-round basis. The data summarized in these analyses provide useful information for planning Antarctic operations. The products and some applications are:

- 1. detailed "tailored" analyses and forecasts for close support of ships in the polar pack;
- routine weekly analyses which indicate the existing trends in ice growth or recession.These also serve as bases for long-range forecasts and climatological summaries;
 - 3. 15- and 30-day forecasts, used to update seasonal forecasts; and
- 4. seasonal outlook in the Ross Sea, indicating the expected rates and patterns of breakup and the expected dates for safe transit to McMurdo or the Ross Ice Shelf.

References

- Bryner, D. (1976) U.S. Fleet Weather Facility, Ice Operations Department, Suitland, Maryland, unpublished manuscript.
- DeRycke, Richard J. (1973) Sea ice motions off Antarctica in the vicinity of the eastern Ross Sea as observed by satellite. Journal of Geophysical Research, v. 78(36), 1973, p. 8873-8879.
- Gerson, Donald J.; Rosenfeld, A. (1975) Automatic sea ice detection in satellite pictures. Remote Sensing of the Environment, v. 4, 1975, p. 187-198.
- McClain, E. Paul (1973) Quantitative use of satellite vidicon data for delimiting sea ice conditions. Arctic, v. 26(1), 1973, p. 44-57.
- McClain, E. Paul (1974) Earth satellite measurements as applied to sea ice problems. (<u>In</u>: Bock, P. et al, ed. <u>COSPAR</u>. Approaches to Earth Survey Problems Through Use of Space Techniques: <u>Proceedings</u> of the Symposium held in Constance, F.G.R. 23-25 May 1973. Berlin, Akademie-Verlag, 1974, p. 149-163.)
- McClain, E. Paul (1975) Potential Value of Earth Satellite Measurements to Oceanographic Research in the Southern Ocean. U.S. National Oceanic and Atmospheric Administration. NOAA Technical Memorandum NESS 61, Jan. 1975.
- Perchal, R. (1975) Western Ross Sea and McMurdo Sound Ice Forecasting Guide. <u>U.S. Naval Oceanographic Office</u>. Special <u>Publication</u> no. 265, 1975.
- Swithinbank, Charles (1970) Satellite photographs of the Antarctic peninsula area. Polar Record, v. 15(94), 1970, p. 19-24.
- U.S. Fleet Weather Facility (1976) Antarctic Ice Charts, 1973-1974. Suitland, Maryland, U.S. Navy, 1976.
- Wendler, Gerd (1973) Sea ice observation by means of satellite. <u>Journal of Geophysical Research</u>, v. 78(9), 1973, p. 1427-1448.
- Wilheit, T.T., Jr. (1977) A review of applications of microwave radiometry to oceanography. NASA/Goddard Space Flight Center. Preprint X-953-77-27, Feb. 1977. 21p.

Canadian Government Ice Services

W.J. Sowden
Ice Climatology and Applications Division
Department of the Environment
Ottawa, Canada

Within the Canadian Government there are a number of organizations whose energies are, at least in part, involved with ice. Most of these energies, however, are oriented toward research or special projects. The mandate for providing ice services has been given to the Atmospheric Environment Service (AES) of the Department of Environment and to the Canadian Coast Guard which provides the icebreaker service. The Ice Branch of AES is the organization with the responsibility for providing the guidance to management for long-term planning, ice climatology, and a day-to-day ice reconnaissance and ice forecasting program.

To meet this responsibility, the Ice Branch, with its administrative headquarters near Toronto, Ontario, has three main divisions: Ice Reconnaissance, Ice Forecasting, and Ice Climatology and Applications. Personnel include professionals who specialize in the remote sensing and engineering problems arising from the specialized equipment operating under unique conditions.

The ICE RECONNAISSANCE DIVISION, collocated with the administrative headquarters near Toronto, consists of some 40 personnel and has the responsibility for training ice observers (a three-month course) and for staffing the ice reconnaissance aircraft and Canadian Coast Guard icebreakers. The division is also responsible for organizing the acquisition of all ice data which includes, in addition to the visual and remote sensing data from aircraft, the observations originating from ships, shore reporting stations, and ice thickness reporting stations.

The ICE FORECASTING DIVISION is located in Ottawa, Ontario, and is responsible for the analysis of all available ice data and the provision of forecasts and ice information for the current season.

The ICE CLIMATOLOGY AND APPLICATIONS DIVISION, the most recently created division, is located in Ottawa. Its responsibilities include archiving ice data and providing consultation on ice matters of a climatological and applications nature.

THE PROGRAM

During the period of late June to November, two Lockheed Electra aircraft, which are dedicated to ice reconnaissance, operate on contract in the Arctic. One is based at Inuvik, N.W.T.; the other, at Frobisher Bay, or, if the ice melts quickly in the Eastern Arctic, at Resolute Bay. From about mid-December to June (depending on the severity of the ice year), the aircraft are operated on the Canadian Eastern Seaboard from Gander, Newfoundland, covering the ice along the Labrador Coast. They are also operated east of Newfoundland, and from Summerside, Prince Edward Island, carrying out reconnaissance in the Gulf of St. Lawrence. Both aircraft are equipped with double Inertial Navigation Systems, double Omega Systems, ground mapping radar, special visual observing positions, laser profilometer, infrared line scanner, camera array, airborne radiation thermometer, radio facsimile transmitter and additional marine communications channels. In addition to these two aircraft, a third aircraft (traditionally a DC-3) is chartered and dedicated to ice reconnaissance on the Great Lakes. This aircraft is not as well equipped with remote sensors. The Electra aircraft carry an ice observer crew of five, whereas three ice observers perform the work on board the Great Lakes aircraft. The aircraft provide real time tactical support to ships, and on request provide facsimile transmissions of observed ice charts.

Ice observers are also aboard two helicopters and a DC-3, providing ice observations of the St. Lawrence Seaway and the St. Lawrence River. These aircraft are not dedicated to ice reconnaissance on a full-time basis. Ice observers are also assigned to eight to ten of the Canadian Coast Guard's ice-breakers, thus giving on-the-spot ice observations.

Ice Forecasting Central collects ice and meteorological data by telecopier, facsimile and teletype.

At Ice Forecasting Central, real time NOAA VHRR and LANDSAT is received during the summertime Arctic operation, while during the wintertime southern operation, only the NOAA imagery is received in real time. This imagery is interpreted and used with the analysis of the incoming ice data to produce the current ice situation chart. When used with the current and prognostic meteorological charts, ice forecasts for 36 hours with an outlook for the following 24 hours is produced. In addition, every two

weeks a 30-day forecast is produced, and at the beginning of each season a seasonal outlook is developed. The daily ice charts and forecast are distributed by facsimile and teletype transmission. A weekly ice chart, as well as the 30-day forecast, is distributed by mail.

The data bank for climatological purposes consists primarily of a series of weekly historical ice charts which date back to 1958. As the repository for ice data, the Ice Climatology and Applications Division is also responsible for the archiving of observed ice charts and ice-related meteorological parameters, and data observed and interpreted from side-looking airborne radar (SIAR), infrared thermal-mappers, laser profilometers, photography, and the NOAA and LANDSAT satellite imagery. Publications are listed in appendix I.

Demands for ice reconnaissance and ice information have increased markedly, including a requirement for year-round reconnaissance of the Canadian Arctic. In order to meet these demands, expansion of the present staff of approximately 60 professionals and technicians is planned, as well as conversion of some manual processes to automated methods, and the development of new techniques and procedures.

Appendix I

PUBLICATIONS

ICE SUMMARY AND ANALYSIS

This soft covered publication is produced yearly for three areas: the Canadian Eastern Seaboard, the Hudson Bay and Approaches, and the Canadian Arctic. They contain a series of periodic (mostly weekly) ice charts with an accompanying meteorological chart depicting ice conditions by type (age) and concentration. The present series covers the period 1964-1973. Approximate cost: \$2.75/copy.

2. HISTORICAL ICE CHARTS

Weekly ice charts for the period since 1958 are produced for the same areas as the Ice Summary and Analysis publications, but contain more detail. Copies of these charts are available on microfilm (\$10.00-\$15.00 per roll) or on microfiche, or as paper copies (\$1.00/chart).

OBSERVED ICE CHARTS

These charts contain ice observations from ships and aircraft for the various geographical areas. Cost and format are similar to the Historical Ice Charts. Actual ice observation charts are also available for the St. Lawrence River and the Great Lakes.

4. COMPOSITE ICE CHARTS

Like the Historical Ice Charts in cost and format, these charts are for the Great Lakes for the period 1973-1977.

5. ICE THICKNESS DATA FOR SELECTED CANADIAN STATIONS

Weekly ice thickness and snow depths are given for a number of stations throughout Canada including the Canadian Arctic. Published yearly.

6. FREEZE-UP AND BREAK-UP DATES OF WATER BODIES IN CANADA

Published approximately every five years, this publication contains data concerning ice formation/decay and maximum thickness for over 300 stations in Canada including the Arctic. Approximate cost: \$1.50/copy.

REQUESTS FOR INFORMATION OR COPIES OF THESE PUBLICATIONS SHOULD BE DIRECTED TO:

CHIEF, ICE CLIMATOLOGY AND APPLICATIONS DIVISION DEPARTMENT OF THE ENVIRONMENT 473 ALBERT STREET, ROOM 531 OTTAWA, ONTARIO KIA OH3 CANADA

A Data Set on Northern Hemisphere Sea Ice Extent, 1953-76

John E. Walsh Laboratory for Atmospheric Research University of Illinois Urbana, Illinois, U.S.A.

Introduction

Substantial year-to-year variations in the extent of sea ice have been observed in nearly every geographical sector of the Arctic. Winchester and Bates (1958) examine cases in which the September position of the ice edge north of Alaska differed by several hundred kilometers in successive years. Haupt and Kant (1976) and Volkov and Sleptsov-Shevlevich (1972) describe similar fluctuations in the North Atlantic and in the Soviet Arctic, respectively. These fluctuations can seriously affect the navigability of the peripheral arctic seas. Variations in the extent of arctic sea ice have also been claimed to be climatically significant (Budyko, 1972; Fletcher, 1965). These claims are based on the fact that the high albedo and the effective insulating properties of sea ice profoundly affect the surface energy budget of the high-latitude oceans. Unfortunately, the existing data on sea ice extent has been collected primarily on a regional basis. Before hemispheric-scale studies of observed sea ice fluctuations can be performed, a relatively uniform set of data must be available for all longitudes. This report describes the construction of such a data set.

The Grid and the Data Sources

The existing data on sea ice extent are being represented in the form of concentration grids. The grid, shown in figure 1, consists of approximately 1500 points separated by 60 n mi (1° latitude). The grid covers the Arctic Ocean and those portions of the peripheral seas where ice is observed during all or part of the year. The concentration values are in tenths of ice coverage at each point. The grids are being digitized so that the entire data set will be stored compactly on tape.

The grids are being constructed for the end of each month in the 1953-76 period. 1953 was chosen as the starting date because it represents the beginning of the data record for the North American Arctic. Grids will be constructed at bi-weekly intervals for several recent years in order to assess the loss of accuracy suffered when mid-month grids are simply interpolated from the surrounding monthly grids.

The ice data for the years 1972-75 have been obtained from the charts of the U.S. Fleet Weather Facility (1976a,b). These charts are available at one-week intervals for the entire Northern Hemisphere. For years prior to 1972, the hemispheric grids are synthesized from the regional data sets. The ice coverages for the Alaskan sector (Bering, Chukchi, Beaufort Seas) are obtained from the yearbooks of the U.S. Naval Oceanographic Office (NAVOCEANO) (1953-71). These yearbooks contain charts at intervals ranging from one week or less in summer to approximately one month in winter. The NAVOCEANO yearbooks also contain data for the eastern Canadian Arctic (Baffin Bay, Davis Strait, Hudson Strait) and the ocean area south of Greenland. Additional data for the Canadian Arctic have been compiled by the Canadian Department of Transport for the years 1964-69. The Canadian yearbooks contain ice maps for June-October at intervals of 1-3 weeks.

Hemispheric ice maps for the end of each month in the 1960-76 period have been obtained from the British Meteorological Office. For the years 1960-61, the charts in this set cover only the North Atlantic. Areas for which the data are considered unreliable are so indicated by the color-coding of the B.M.O. charts. The British data for the North Atlantic Ocean and the Norwegian Sea are being supplemented by the yearbooks of the Danish Meteorological Institute, particularly in the early years of the study period.

Some data for the Soviet Arctic (between long. 50°E. and 180°E.) are contained in the charts of the U.S. Fleet Weather Facility and the British Meteorological Office, but reliable data for the years prior to the late 1960's need to be provided by the Soviets.

Difficulties in the Data Processing

The major difficulties inherent in the construction of a uniform data set can be grouped into several categories:

a. Imprecise concentration classifications

Since ice conditions can vary considerably over relatively small areas, several ice-observing agencies have tended to group the ice concentrations into classes. The British Meteorological Office, for example, uses classifications such as "very open" (1/10-3/10), "open" (4/10-6/10), and "close or very

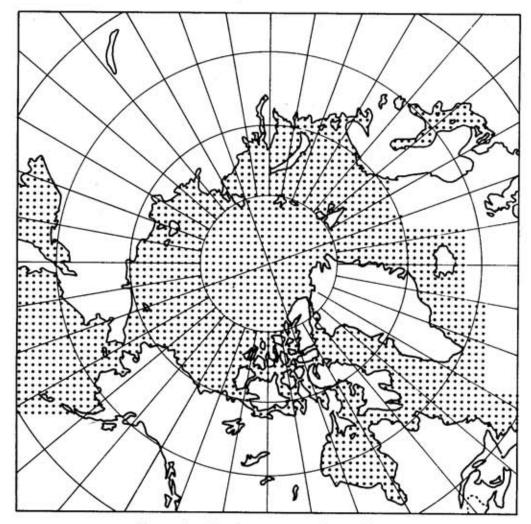


Figure 1. The ice concentration grid.

close" (7/10-9*/10) pack ice. The Canadian and NAVOCEANO charts are based on similar classifications, although the latter two sources superimpose specific concentration values on their charts when the data permit such precision. In areas where only the concentration categories are indicated, the mean concentration of the category is chosen for the digitization in the present work. If the mean is between two integer values, the mean is rounded up to the next tenth.

b. Inconsistencies in overlapping data

When data from more than one source are available for the same region and the same date, there are occasional inconsistencies in the plotted concentration fields. A reliability ranking of the data sources, based on an admittedly subjective examination of the temporal continuity within each individual data set, has therefore been compiled. Priority is assigned, in order of decreasing reliability, to the Canadian, U.S., Danish and British sources. The relative reliability of the Soviet data will be assessed when the Soviet data is in hand.

c. Missing data

For a few months in the early part of the study period, there are no available data in some areas. In particular, there are no data for the Canadian Archipelago for several years in the 1950's. The winter data for the Alaskan sector are also quite sketchy in these early years, especially in those months when observations were limited by darkness. Several months of the North Atlantic data for the years 1955-58 have not been located. The strategy in these cases is to "tag" the digitized data to indicate a missing value. In addition to such a tag, the normal (monthly mean) concentration will be included at grid points for which the data are missing. Users of the data set can then choose either to omit these values entirely or to substitute the monthly normals.

d. Temporal interpolations

Because the data from the sources other than the British Meteorological Office do not always correspond to the final day of the month, the charts constructed in this study are often based on temporal interpolations. In most cases the interpolations are between charts that are 1-3 days to either side of the end of the month. However, since changes in ice conditions over a period of several days are gener-

ally too small to be resolved on a 60 n mi grid, the errors due to the temporal interpolations are felt to be of little consequence.

Potential Applications of the Data Set

The digitization should be complete by mid-1978 for all regions other than the Soviet sector. The digitized version of the completed data set will become part of the data collection at the National Center for Atmospheric Research, Boulder, Colorado. The data will be available to all interested investigators. Possible uses of the data include:

- A determination of the statistical relationships between sea ice anomalies in different geographical regions.
- b. The computation of regional and hemispheric trends in ice extent over the past 24 years.
- c. A determination of normals and extremes of sea ice extent for use in atmospheric model studies of the high-latitude surface energy budget.
- d. A quantification of the extended-range predictability of sea ice extent in terms of the corresponding meteorological fields.

Acknowledgements

The work described here is supported by the National Science Foundation, Division of Polar Programs, under grant no. DPP76-15352. Computing facility support is being provided by National Center for Atmospheric Research, which is sponsored by the National Science Foundation.

References

British Meteorological Office (1960-76) Monthly Ice Charts. London, HMSO, 1960-76.

Budyko, M.I. (1972) The future climate. <u>EOS</u>, v. 53(10), 1972, p. 868-74.

Canada. Dept. of Transport. Meteorological Branch (1966-71) <u>Ice Summary and Analysis, 1964-69.</u>
Toronto, Canada, Dept. of Transport, Meteorological Branch, 1966-71. [published annually two years after observation]

Danish Meteorological Institute (1946-56) The State of the Ice in the Arctic Seas. Appendices to Nautical-Meteorological Annuals. Charlottenlund, Copenhagen, 1946-56. [published annually]

Danish Meteorological Institute (1960-68) The Ice Conditions in the Greenland Waters. Charlottenlund, Copenhagen, 1960-68. [published annually]

Fletcher, Joseph O. (1965) The Heat Budget of the Arctic Basin and its Relation to Climate. Rand Corp. Report R-444-PR, 1965. 179p.

Haupt, I.; Kant, V. (1976) Satellite ice surveillance studies in the Arctic in relationship to the general circulation. (In: COSPAR. Symposium on Meteorological Observations from Space: Their Contribution to the First GARP Global Experiment, Proceedings. Held 8-10 June 1976, Philadelphia, Pa., p. 179-87.)

- U.S. Fleet Weather Facility (1976a) Eastern Arctic Sea Ice Analyses, 1972-75. Suitland, Maryland, U.S. Navy, 1976. 212p. NTIS: AD-A033 344.
- U.S. Fleet Weather Facility (1976b) Western Arctic Sea Ice Analyses, 1972-75. Suitland, Maryland, U.S. Navy, 1976. 212p. NTIS: AD-A033 345.
- U.S. Naval Oceanographic Office (1953-71) Report(s) of the Arctic Ice Observing and Forecasting Program. U.S. Navy. Technical Reports TR-49 through TR-52, TR-66, TR-69; U.S. Navy. Special Publications, SP-70 through SP-81, 1953-71.

Volkov, N.A.; Sleptsov-Shevlevich, B.A. (1972) Cyclic variations of the ice-cover coefficient of the arctic seas. AIDJEX Bulletin, no. 16, 1972, p. 1-34. (Translated from Arkticheskii i Antarkticheskii Nauchno-Issledovatel'skii Institut. Trudy, v. 303, 1971, p. 5-35.)

Winchester, J.W.; Bates, C.C. (1958) Meteorological conditions and the associated sea ice distribution in the Chukchi Sea during the summer of 1955. (In: Sutcliffe, R.E., ed. Polar Atmosphere Symposium, Part I: Meteorology Section. N.Y., Pergamon, 1958, p. 323-34.)

ARCTIC SEA ICE: A SELECTED BIBLIOGRAPHY, 1965-77

Because of the large body of literature on arctic sea ice, we found it necessary to limit the citations included in this bibliography by the date of publication (1965 to 1977), geographic area, and subject scope. Our definition of "arctic" for the purposes of this bibliography is illustrated by the shaded areas in figure 1. The following areas have been excluded unless they were included in more general studies: Bering Sea, Canadian Arctic Archipelago, Baffin Bay (including North Water), Davis Strait, Hudson Bay, Labrador Sea and the Gulf of St. Lawrence.

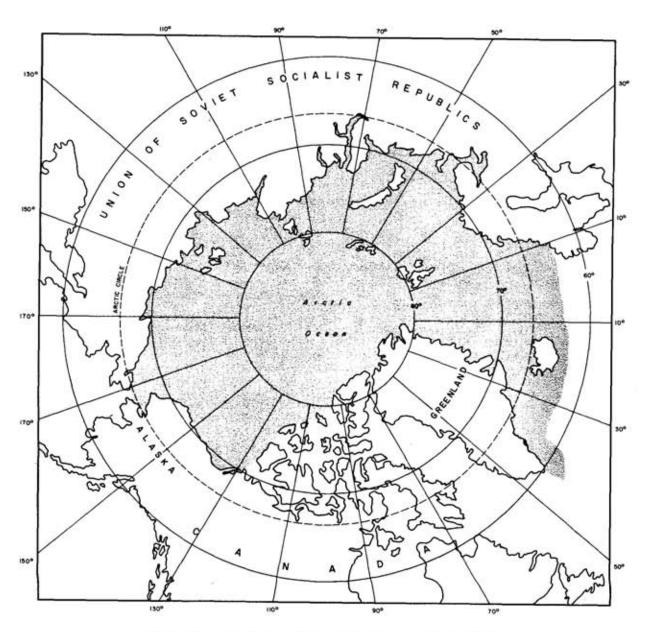


Figure 1. Shaded areas are included in the bibliography.

The citations have been divided into the ten sections described below:

A. GENERAL

Includes entire works on sea ice, terminology, bibliographies, conference proceedings, and textbooks which contain sections on sea ice.

B. MICROSCALE ICE CHARACTERISTICS

Salinity, electrical properties, dielectric permittivity, engineering aspects, ice chemistry, stress in ice, crystalline structure, ice structure, ice temperature, and some aspects of supercooling.

C. MASS BUDGETS

Mass and heat budgets of arctic ice cover, radiation budgets and albedo of ice types, and transmissivity of ice. Some articles on transfers at the air-water-ice interface are cross-referenced with Category H.

D. MESOSCALE AND MACROSCALE ICE CHARACTERISTICS

Ice surface and underside characteristics, including ridging, hummocking, surface forces, and associated ice dynamics; multiyear ice, ice islands; ice morphology; Ellesmere ice shelf.

E. ICE DRIFT

Ice drift, water drag, ice velocity, ice deformation, ocean circulation and tidal exchange, ice redistribution, air stress by winds, planetary boundary layer, and wind profiles related to ice drift, drifting stations and ice island stations.

F. FREEZEUP, ICE GROWTH, AND THICKNESS

Includes articles on the above and on the refreezing of leads (which are cross-indexed with Category G).

G. BREAKUP, LEADS, POLYNAS

Breakup of sea ice, leads, polynas; plus articles on ice decay and river outflow onto the sea ice cover.

H. THE ICE-OCEAN-ATMOSPHERE SYSTEM

Interrelationships in the ice-ocean-atmosphere system including climate-ice relationships, past climates and ice covers of the arctic. Includes many studies on ice distribution and limits, seasonal and longer term fluctuations of sea ice.

I. REMOTE SENSING

Data obtained from satellites, sonar and aircraft overflights, and ice measurements made by devices on the ice. Articles are cross-referenced with other categories if useful results are included.

J. ICE FORECASTING

Forecasting of freezeup, breakup, and other ice characteristics and limits.

Note: Modelling studies are listed in their appropriate category. References where modelling is discussed in general, with no specific research results, are placed in Category A.

Except where the citation deals mainly with one of the above subjects, the following topics have been excluded: icebergs; ice engineering; ice breakers; vehicles on ice; navigation, except where ice conditions are reported; organisms in ice; underwater sound; oil spills; action of ice on structures; ice as a geological agent; artificial growth of sea ice.

The decision to exclude particular geographic areas and subjects was made arbitrarily in order to limit the overall magnitude of the undertaking. We propose to include such topics in future bibliographies.

The bibliography has been compiled from several different sources, including the automated and manual indexing and abstracting services listed below. Many of the citations were found uniquely in one source, indicating the need for this more comprehensive literature survey.

Cold Regions Bibliography, 1965-77.

Meteorological and Geoastrophysical Abstracts, 1965-76.

Oceanic Abstracts, 1965-77.

NTIS (National Technical Information Service), 1965-77.

Polar Record, 1965-72.

Recent Polar Literature, 1973-77.

Catalog of the Scott Polar Research Institute Library, 1976; monthly accessions lists, 1977.

Journal of Glaciology ["Glaciological Literature"], 1965-77.

Arctic Bibliography, 1965-75.

Georef, 1967-July 77.

Bibliography of Geology, 1965-66.

Bibliography of Geology Exclusive of North America, 1965-66.

Scisearch (Science Citation Index), 1974-77.

Dissertation Abstracts, 1965-77.

<u>Libcon</u> (U.S. Library of Congress), 1968-77.

Monthly Catalog of U.S. Government Publications, 1965-77.

Books in Print, 1977.

Catalog of the Scripps Institution Library, 1970, 1973.

Miscellaneous bibliographies.

In the bibliography, we assume that the language of publication is English unless otherwise stated. Because we do not have all of the original material in hand, we cannot be certain of the completeness of each citation, although every effort possible has been made to ensure accuracy. Where keywords or phrases were provided by the sources, we have included them as guides to subject content. Since we realize that the maximum value of a bibliography lies in the availability of the original documents, we have marked each item owned by the World Data Center with an "*". Photocopies of any of these documents can be provided upon request at \$0.10/page (\$1.00 min.) to institutions and individuals. Lengthy publications are available on interlibrary loan to other libraries. Publications with an NTIS number are available in microfiche or photocopy form from: National Technical Information Service, 5285 Port Royal Road, Springfield, Virginia, 22161, U.S.A. Prices vary according to length of the publication.

We urge you to acquire items not owned by the WDC through your regular library channels or from the publishing agency or author. However, if these methods are unsuccessful, please feel free to call or write the WDC for assistance.

If any individuals or institutions see their publications in this list without an "*", the WDC would gratefully appreciate receiving copies of the ones which are still available.

Since we plan to update the bibliography in the future, we greatly appreciate your notifying us of any errors or omissions.

Marilyn J. Shartran Assistant Director World Data Center A for Glaciology [Snow and Ice] A-1
Aagaard, Knut; Coachman, L.K. (1973)
ARCTIC OCEANOGRAPHY. Oceans, v. 6(2), March/April
1973, p. 24-31. Ireview of the scientific and
practical importance of research in arctic
oceanography, of the methods used in such research
and of some results of arctic oceanographic studies;
oceanographic investigation methods involving the
method of drifting ships, drifting ice stations
or ice islands, aircraft surveys, observations
from submarines, ice breakers, and automatic sensing
and transmittal]

A-2
Aagaard, Knut (1975)
OCEANOGRAPHY OF THE ARCTIC SEAS. Reviews of
Geophysics and Space Physics, v. 13(3), July 1975,
p. 614-15. [U.S. research activities in the arctic seas briefly reviewed]

A-3 *
Abrahamson, Kurt V. (1966)
ARCTIC ENVIRONMENTAL CHANGES. Arctic Institute
of North America. Research Paper no. 39, 1966.
79p. Maps, tables.

A-4
Adey, A.W. (1970)
SURVEY OF SEA-ICE-THICKNESS MEASURING TECHNIQUES.
Canada. Dept. of Communications. Communications
Research Centre. Report CRC-1214, 1970. 28p.
NTIS: N71-14827. Cice formation, ocean surface, thickness]

A-5
ADRIFT ON ARCTIC SEAS. ESSA World, v. 4(4), Oct. 1969, p. 9-11. Map. [historical review of drift of floating ice island T-3 and outline of Weather Bureau program on T-3 since 1966]

A-6
Adrov, M.M. (1970)
K GIDROLOGII KANDALAKSHSKOI VPADINY (Hydrology of the Kandalaksha Deep). Poliarnyi Nauchno-Issledovatel'skii i Proektnyi Institut Morskogo Rybnogo Khoziaistva i Okeanografii. Trudy, v. 27, 1970, p. 101-213. 19 ref. In Russian. Locean currents, sea ice distribution, fce formation, water transport, ice cover thickness]

A-7 *
AIDJEX BULLETIN, no. 1-37, Sept. 1970-Sept. 1977.
Individual papers appear under author throughout
this bibliography. Following is a list of the
issues devoted to a single topic:

No. 1 (Sept. 1970). Status Report.

NTIS: AD-713 986.

No. 2 (Oct. 1970). Theoretical Discussions. NTIS: PB-195 636.

No. 3 (Nov. 1970). Selected Soviet Research. NTIS: PB-196 063.

No. 4 (Jan. 1971). Water Stress Studies. NTIS: PB-220 357.

No. 5 (Feb. 1971). Remote Sensing and Ice Morphology.

No. 6 (March 1971). Ice Dynamics. NTIS: PB-220 358. No. 7 (April 1971). Arctic Data Buoy and Positioning Systems.

No. 8 (May 1971). 1971 Pilot Study Narratives. NTIS: PB-231 009.

No. 9 (Aug. 1971). AIDJEX Planning Conference. NTIS: PB-220 574.

No. 10 (Sept. 1971). Translation of Arkticheskii i Antarkticheskii Nauchno-Issledovatel'skii Institut. Trudy, v. 296. NTIS: PB-204 333

No. 14 (July 1972). 1972 AIDJEX Pilot Study. NTIS: PB-220 859.

No. 15 (Aug. 1972). AIDJEX Scientific Plan. NITS: PB-220 744.

No. 16 (Oct. 1972). Translation of Arkticheskii i Antarkticheskii Nauchno-Issledovatel'skii Institut. Trudy, v. 303 (first half).

NTIS: PB-214 164.

No. 17 (Dec. 1972). Translation of Arkticheskii i Antarkticheskii Nauchno-Issledovatel'skii Institut. Trudy, v. 303 (second half). NTIS: PB-214 165.

No. 22 (Aug. 1973). Arctic Data Buoys. NTIS: PB-224 513.

No. 24 (May 1974). Numerical Modeling Report. NTIS: PB-232 231.

No. 32 (June 1976). First Data Report.

A-8 *
Akifieva, K.V. et al (1973)
PIATYI OBSCHESOIUZNYI GLIATSIOLOGICHESKII SIMPOZIUM
(Fifth All-Union Glaciological Symposium).
Akademiya Nauk SSSR. Institut Geografii.
Materialy Glyatsiologicheskikh Issledovanii.
Khronika, Obsuzhdeniya, no. 21, 1973, p. 5-24.
In Russian. [meetings, research projects,
glaciology, snow cover, avalanches, sea ice,

A-9
Alaska. Univ. Arctic Research Laboratory (1966)
ICE STATION POSITIONS. Barrow, Alaska, Univ. of
Alaska, 1966. 49p., mimeo.

A-10
Alaska. Univ. Arctic Research Laboratory (1966)
PROGRESS REPORT FOR THE MONTH OF AUGUST 1966.
Barrow, Alaska, Univ. of Alaska, 1966. 51p.,
mimeo.

A-11 Alaska. Univ. Arctic Research Laboratory (1966) PROGRESS REPORT FOR THE MONTH OF JANUARY 1966. Barrow, Alaska, Univ. of Alaska, 1966. 17p., mimeo.

A-12 *
Alaska. Univ. Geophysical Institute (1977)
ANNUAL REPORT, 1975-76. Fairbanks, Alaska, Univ.
of Alaska, 1977. 184p.

A-13*
Alaska. Univ. Geophysical Institute (1975)
ANNUAL REPORT, 1973-74: 25th YEAR. Fairbanks,
Alaska, Univ. of Alaska, 1975. 169p. Fig.

river icel

A-14 *

Alaska. Univ. Geophysical Institute (1973)
ANNUAL REPORT, 1972-73. Fairbanks, Alaska, Univ.
of Alaska, 1973. 182p. [sea-ice studies, glacier studies, snow cover, remote sensing]

A-15
ARCTIC ENVIRONMENT STUDY: FINAL REPORT. Seattle,
Wash., Boeing Co., Aerospace Group, 1969. 275p.
NTIS: AD-860 389. [sea ice, infrared radiation,
radio waves]

A-16 *

Arctic Ice Dynamics Joint Experiment (1970) BIBLIOGRAPHY ON PACK ICE KINEMATICS AND MECHANICAL BEHAVIOR. <u>AIDJEX Bulletin</u>, no. 2, 1970, p. 61-65. [lists 50 references to papers published 1902-70.]

A-17 *

Arctic Ice Dynamics Joint Experiment (1971)
BIBLIOGRAPHY ON WATER STRESS ON THE UNDER-ICE
SURFACE. <u>AIDJEX Bulletin</u>, no. 4, 1971, p. 54-55.
[lists 19 references published 1960-70]

A-18 *

Arctic Ice Dynamics Joint Experiment (1971)
1971 PILOT STUDY SUMMARIES. AIDJEX Bulletin, no. 5,
Feb. 1971, p. 37-45. [sea ice, remote sensing,
strain measuring instruments, meteorological data,
hydrography, subglacial observations]

A-19*

Arctic Ice Dynamics Joint Experiment (1977)
PRELIMINARY AIDJEX MODEL SIMULATION WITH 1972 DATA.
AIDJEX Bulletin, no. 37, Sept. 1977, p. 1-23. 2
ref.

A-20 *

Arctic Ice Dynamics Joint Experiment (1971)
SCIENTIFIC OPERATIONS OF THE 1972 AIDJEX PILOT
STUDY. <u>AIDJEX Bulletin</u>, no. 11, 1971, p. 25-30.
[tabulated data on the 23 projects and their
investigators, institutions and funding agencies]

A-21 *

Arctic Ice Dynamics Joint Experiment (1971)
WORKING GROUP ON NUMERICAL MODELING AND ANALYSIS:
THIRD WORKING SESSION HELD ON NOV. 13-14, 1970, AT
THE UNIV. OF WASHINGTON. AIDJEX Bulletin, no. 5,
1971, p. 55-58. [air stress from pressure maps,
time-dependent Ekman layer, ice acceleration,
processing remote sensing data, interaction of ice
strain and heat balance, mass balance equation,
ice as a continuum or not, space and time scales on
which strain measurements should be made, finding
a constitutive law and interpretation of stress
and strain data]

A-22*

Arctic Institute of North America (1974)

THE ALASKAN ARCTIC COAST: A BACKGROUND STUDY OF

AVAILABLE KNOWLEDGE. Prepared for the Dept. of the

Army, Alaska District, Corps of Engineers. Contract
no. DACW85-74-C-0029, June 1974. 551p. 49 fig.,
56 tables, ref.

A-23 *

Arctic Institute of North America

ANNUAL REPORT. Montreal, Arctic Institute of
North America. Published annually.

A-24
Arctic Institute of North America (1967)
NAVAL ARCTIC MANUAL ATP-17(A) (PRELIMINARY),
PART 1: ENVIRONMENT. Montreal, Arctic Institute
of North America, 1967. 287p. [part 1 of 3 parts]

A-25 *

Armstrong, Terence Edward; Roberts, Brian; Swithinbank, Charles (1965) COMMENTS ON CANADIAN PROPOSAL FOR CHANGES IN WMO SEA ICE TERMINOLOGY. Polar Record, v. 12(81), 1965, p. 723.

A-26 *

Armstrong, Terence Edward; Roberts, Brian; Swithinbank, Charles (1966) ILLUSTRATED GLOSSARY OF SNOW AND ICE. Cambridge, Scott Polar Research Institute, Special Publication no. 4, 1966. 60p.

A-27 *

Armstrong, Terence Edward (1972)
REVIEW: WMO SEA-ICE NOMENCLATURE, BY THE WORLD
METEOROLOGICAL ORGANIZATION, 1970. Journal of
Glaciology, v. 11(61), 1972, p. 148-149. [book
review]

A-28
Bader, Henri; Van Steenburgh, W.E.; Tyree, David
M. (1967)
ARCTIC RESEARCH. Arctic Institute of North America.
Technical Report no. 1, 1967. 47p.
NTIS: AD-660 372. [U.S. national interest in arctic research examined from three distinct points of view--military, economic, and climatic stability]

A-29*

Baranowski, S. (1972)
REPORT ON THE FIELD WORK OF THE POLISH SPITZBERGEN
EXPEDITION, SUMMER 1970. Arctic, v. 25(1), 1972,
p. 56-57.

A-30

Baskakov, G.A. (1971)
MORSKAIA GRANITSA ARKTIKI (Marine boundaries of the Arctic). Arkticheskii i Antarkticheskii
Nauchno-Issledovatel'skii Institut. Trudy, v. 304,
1971, p. 36-58. 60 ref. In Russian. [sea ice, sea water, chemical composition, water temperature, climatic factors, ocean currents, bibliographies, boundaries]

A-31

Baskakov, G.A. (1973)
SEVERNYI LEDOVITYI OKEAN KAK MORSKAIA CHAST'
ARKTIKI (Arctic Ocean as a marine part of the
Arctic). Arkticheskii i Antarkticheskii NauchnoIssledovatel'skii Institut. Trudy, v. 318, 1973,
p. 6-12. 22 ref. In Russian. [water temperature,
ocean currents, arctic climate, sea ice, maps,
boundaries]

A-32
Belov, M.I. (1970)

PROBLEMS OF POLAR GEOGRAPHY. Washington, D.C.,
National Science Foundation, Special Foreign
Currency Science Information Program, 1970. 277p.
NTIS: TT69-55084. (Translated from "Problemy
polyarnoi geografii," Arkticheskii i
Antarkticheskii Nauchno-Issledovatel'skii Institut.
Trudy, v. 285, 1968.) [weather forecasting,
continental slopes, sea ice]

A-33
Benum, F.W. (1971)
ICE INFORMATION SERVICES IN THE ARCTIC. (In:
Arctic Transportation Conference, Yellowknife, NWT,
Dec. 1970, Proceedings, v. 2. Ottawa, Ont.,
Canada, 1971, p. 335-353.) Esea ice, ice conditions, ice forecasting, climatology, research
projects]

A-34
Beregovoy, G. T. (1972)
FOTOGRAFIROVANIYE ZEMLI IZ KOSMOSA (Photographing the earth from space). (In: Kondrat'ev, K.Ia., ed. Issledovaniya Prirodnoy Sredy a Pilotiruyemykh Orbital'nykh Stantsiy (Investigation of the Environment With Manned Orbital Stations), part 2. Leningrad, Gidrometeoizdat, 1972, p. 67-181.) In Russian. [satellite photographs of earth, satellite photograph analysis, manned space flight photographs]

A-35
Black, W.A. (1965)
CARTOGRAPHIC TECHNIQUES FOR MAPPING SEA ICE.
Canadian Cartographer, v. 2(1), 1965, p. 9-13.
Maps. [describes techniques developed from a 1958-64 survey of icefields in the Gulf of St. Lawrence and St. Lawrence River]

A-36
Blinov, N.I., ed. (1971)
POLYARNAYA OKEANOLOGIYA (Polar Oceanography).
Arkticheskii i Antarkticheskii NauchnoIssledovatel'skii Institut. Trudy, v. 302, 1971.
146p. Fig., tables, ref. In Russian. [solar activity, mathematical modelling]

A-37
Blinov, N.I.; Zakharov, V.F.; Krutskikh, B.A.
(1976)
RAZVITIE ISSLEDOVANII V TSENTRAL'NOI ARKTIKE
(Development of Central Arctic research). Voprosy
Geografii, v. 101, 1976, p. 39-48. In Russian.
[drift stations, measuring instruments, airborne
equipment, oceanographic surveys, ocean currents,
ice cover thickness, ice drills]

A-38*
Borisenkov, E.P.; Treshnikov, A.F.; Volkov, N.A.
et al (1971)
AMERICAN "ARCTIC ICE DYNAMICS JOINT EXPERIMENT"
PROJECT. AIDJEX Bulletin, no. 11, Nov. 1971,
p. 11-22. 20 ref. [aerial reconnaissance, drift
ice conditions, ice forecasting, research projects]

A-39 *
Borisenkov, E.P.; Treshnikov, A.F. (1973)
THE POLAR EXPERIMENT. (<u>In</u>: Treshnikov, A.F.,
ed. <u>Problems of the Arctic and Antarctic</u>, v. 38.
New Delhi, Amerind, 1973, p. 1-8. 4 ref.
NTIS: TT72-52007.) (Also <u>in</u>: <u>AIDJEX Bulletin</u>,
no. 11, Nov. 1971, p. 1-10.)

A-40
Borisenkov, E.P., ed. (1975)
RESEARCH OF POLAR EXPERIMENT PROGRAM, U.S.S.R.
Arlington, Va., U.S. Joint Publications Research
Service, Dec. 1975. 43p. NTIS: JPRS-66251.
(Translated from Ordena Lenina Arkticheskii i
Antarkticheskii Nauchno-Issledovatel'skii Institut.
Trudy, v. 312, 1974.)

A-41
Boyle, R.J. (1965)
ICE GLOSSARY. San Diego, Calif., U.S. Navy
Electronics Laboratory, 1965. 44p. 36 fig.,

A-42
Bradford, J.D.; Smirle, S.M., ed. (1970)
BIBLIOGRAPHY ON NORTHERN SEA ICE AND RELATED
SUBJECTS. Ottawa, Ministry of Transport, Marine
Operations and Dept. of Energy, Mines and Resources,
Marine Sciences Branch, 1970. 188p. [references
cited refer mainly to subjects having a bearing on
the operation of ships in ice]

A-43
Bradford, William J.
PHOTOGRAPHS OF ARCTIC ICE. Washington, D.C.,
Library of Congress, Prints and Photographs Div.
Ithis album contains original photographs taken in
1864 by Messrs. Dunsmore and Critcherson of
Boston during a voyage to Labrador in the schooner
Benjamin S. Wright under the direction of William
Bradford; photographs show icebergs, and their
negatives are available in the Library of Congress]

A-43A
Breslau, Lloyd R.; Johnson, J.D.; McIntosh, J.A.
et al (1970)
ENVIRONMENTAL RESEARCH RELEVANT TO THE DEVELOPMENT
OF ARCTIC SEA TRANSPORTATION. Marine Technology
Society. Journal, v. 4(5), 1970, p. 19-43.
Graphs, maps, tables, 47 ref. Istatus of
environmental research relevant to ice and
weather conditions, currents, tides, daylight,
and ice freezeup and breakupl

A-44
Briazgin, N.N.; Korotkevich, E.S. (1975)
ARCTIC AND THE ANTARCTIC. CRREL Translation no.
474, 1975. 69p. NTIS: AD-AO14 888. (Translated from "Arktika i Antarktika," Mirovvy Balans i Vodnyy Resursy Zemli, 1974, p. 422-75.) Texcerpt from a book on world water balance; describes the arctic and antarctic water supply specifically; effect of glacier runoff, geographical and topographic characteristics as well as the climatological influence on water balance in these areas]

A-45
Brochu, M. (1974)
LES RECHERCHES EN GLACIOLOGIE MARINE POUR LA
PERIODE 1970-1973 ET RETROSPECTIVE DES XIX ET XX
SIECLES (Research on sea ice, 1970-73 and
retrospective summary of the 19th and 20th
centuries). Inter-nord, no. 13-14, Dec. 1974,
p. 332-40. 39 ref. In French.

A-46
Brown, R.A. (1976)
AIDJEX DATA IN PBL SIMILARITY AND MOMENTUM INTEGRAL
MODELS. American Meteorological Society. Bulletin,
v. 57(1), 1976, p. 155.

A-47
Brown, R.A. (1972)
THE CANDIDATE FOR THE AIDJEX PLANETARY BOUNDARY
MODEL. EOS, v. 53(11), 1972, p. 1015. [abstract only]

A-48
Bruemmer, F. (1975)
THE ARCTIC. N.Y., Quadrangle, 1975.

A-49
Burkhanov, V.F. (1965)
ACHIEVEMENTS OF SOVIET GEOGRAPHIC EXPLORATION AND RESEARCH IN THE ARCTIC, JULY 1957.
Ottawa, Canada, Directorate of Scientific Information Services, 1965. NTIS: TT65-61643 and AD-610 908. (Translated from Cherez Okean na Dreifuyushchikh L'dakh. Moscow, 1956.)

A-50
Burkhanov, V.F. (1965)
SOVIET ARCTIC RESEARCH. Ottawa, Canada,
Directorate of Scientific Information Services,
1965. 15p. NTIS: TT65-61668 and AD-610 910.
(Translated from Priroda, v. 46(5), 1957, p. 21-30.)

A-51
Bushuev, A.V.; Volkov, N.A. et al (1974)

ATLAS LEDOVYKH OBRAZOVANIY (Atlas of ice formations). Leningrad, Gidrometizdat, 1974. 138p.

Fig., tables. In Russian.

A-52
Bushuev, A.V. (1976)
KOORDINATNAIA SETKA DLIA VVODA DANNYKH LEDOVYKH
NABLIUDENII V EVM (Coordinate network for computer input of ice observation data). Arkticheskii i
Antarkticheskii Nauchno-Issledovatel'skii Institut.
Trudy, v. 320, 1976, p. 222-26. 2 ref. In Russian.

A-53
Buynitskii, V.Kh. (1972)
MOST IMPORTANT PROBLEMS IN SEA ICE RESEARCH.
Oceanology, v. 11(5), May 1972, p. 689-94.
(Translated from "Vazhneyshiye problemy morskogo ledovedeniya," Okeanologiya, v. 11(5), Sept.-Oct.
1971, p. 827-34.) [ice conditions, sea ice]

Canada. Dept. of Transport. Meteorological Branch. (1967)

PUBLICATIONS ON ICE CONDITIONS IN CANADA. Canada. Dept. of Transport. Meteorological Branch. Documentation Sheet no. 6-67, 1967. 5p. Clists reports of Meteorological Branch describing observed ice conditions and ice regime in Canadian waters under 4 main sections: ice observations; ice summary and analysis; ice thickness; and ice breakup and freezup dates]

A-55 *
CANADIAN POLAR CONTINENTAL SHELF PROJECT, 1963.
Polar Record, v. 12(81), Sept. 1965, p. 738-41.

A-56
CHALLENGES IN THE ALASKAN COASTAL ZONE: A REPORT
ON THE ACTIVITIES OF THE ALASKAN SEA GRANT PROGRAM.
Alaska. Univ. Sea Grant Program Report 72-1, Feb.
1972. 36p. NTIS: COM-72-11419.

A-57
Chebotarev, A.I. (1970)
GIDROLOGICHESKIY SLOVAR'. IZDANIYE VTOROYE,
PERERABOTANNOYE I DOPOLNENNOYE (Hydrological
dictionary. Second edition, revised and augmented).
Leningrad, Gidrometeorologicheskoye Izdatel'stvo,
1970. 307p. In Russian. [land-water terms,
including floating ice]

A-58
Chilingarov, A.N.; Sarukhanian, E.I.; Evseev, M. (1972)
POD NOGAMI OSTROV LEDYANOY (An ice island beneath our feet). Moscow, Molodaya Gvardiya, 1972. 160p.
In Russian. [on the drifting station SP-19, 7 Nov. 1969-25 Oct. 1970]

A-59
Colbeck, S.C.; Thorndike, Alan S.; Whillans, I.M. et al (1975)
SNOW AND ICE. Reviews of Geophysics and Space
Physics, v. 13(3), 1975, p. 435-41; 475-87.
Isnow, sea ice, ice sheets and ice shelves, glaciers, ice physics, river and lake ice, snow and ice applications in commercial enterprise]

A-60 *
Crary, A.P. (1968)
AIR FORCE RESEARCH ACHIEVEMENTS ON DRIFTING
STATIONS. (In: Sater, J.E., ed. Arctic
Drifting Stations: A Report on Activities Supported by the Office of Naval Research. Proceedings of a symposium held 12-15 April 1966 in Warrenton, Va. Washington, D.C., Arctic Institute of North America, 1968, p. 113-25. 119 ref.)
[discusses the contributions of the U.S. Air Force to knowledge of meteorology and heat budget, ice islands, transmission of seismic waves in pack ice and arctic waters, and oceanography, including submarine geology and geophysics]

A-61
Denmark. Meteorologisk Institut (1969)
WMO ISNOMENKLATUR (WMO sea ice nomenclature).
Denmark. Meteorologisk Institut. Meddelelser,
no. 22, 1969. 29p. In Danish. [Danish translation of the Sea Ice Nomenclature, approved by the
World Meteorological Organization (WMO) in 1968]

A-62
Dionne, J.C. (1972)
VOCABULAIRE DU GLACIEL (Drift ice terminology).
Canada. Centre de Recherches Forestieres des
Laurentides. Region de Quebec. Rapport
d'Information Q-F-X-3^h, Dec. 1972. 47p. In
French and English. [French terms (and a few
Russian terms) followed by the English equivalent;
definitions and annotations in French; English
alphabetical listing of the terms with their
French equivalents; list of replaced terms with
preferred French usage]

A-63
Donehoo, Irene A.; Hacla, Henry (1969)
GUIDE TO SOVIET LITERATURE ACCESSIONS IN THE
ATMOSPHERIC SCIENCES LIBRARY AND THE GEOPHYSICAL
SCIENCES LIBRARY. Silver Spring, Maryland, U.S.
Environmental Data Service, 1969. 111p.
NTIS: PB-183 318T. [prepared to aid scientists
who are not well versed in Russian; makes initial
access to content of Russian literature possible
by presenting translated tables of contents and
annotations, authors' abstracts, introductions,
summaries, and conclusions]

A-64
Dremliug, V.V.; Shifrin, L.S. (1970)
NAVIGATSIONNAYA GIDROMETEOROLOGIYA (Navigational hydrometeorology). Moscow, Izdatelstvo Transport, 1970. 296p. In Russian. [textbook on navigational hydrometeorology]

A-65
Dunbar, Maxwell J. (1967)
EXPLORING THE ARCTIC OCEAN. Oceanology International, v. 2(3), May/June 1967, p. 32-35. Fig.

A-66
Dunbar, Moira (1965)
CANADIAN PROPOSAL FOR CHANGES IN WMO SEA ICE
TERMINOLOGY. Polar Record, v. 12(81), 1965,
p. 717-22. NTIS: AD-638 082.

A-67
Dunbar, Moira (1969)
GLOSSARY OF ICE TERMS (WMO TERMINOLOGY). (In:
Ice Seminar, a Conference Sponsored by the
Petroleum Society of C.I.M., Calgary 1968.
Special Volume no. 10. Canadian Institute of
Mining and Metallurgy, 1969, p. 105-10.)
Epresents new WMO nomenclature and points out
significant differences from old terminology]

A-68
Dunbar, Moira (1967)
MEZHDUNARODNAIA LEDOVAIA NOMENKLATURA, PO POVODU
STAT'I V.L. TSURIKOVA (International ice nomenclature, in connection with V.L. Tsurikov's paper).
Okeanologiya, v. 7(6), 1967, p. 1128-31. 6 ref.
In Russian. [comments on new ice species, slush,
fast ice, anchor ice, shore leads and other ice
types with comparison of Russian terminology]

A-69
Egorov, N.I. (1974)
FIZICHESKAIA OKEANOGRAFIIA (Physical Oceanography).
Leningrad, Gidrometeoizdat, 1974. 456p. Ref.
In Russian with English summary. Igeneral
information of physical phenomena and processes in
the ocean

A-70
Einarsson, Trausti (1971)
ALBJÖÖLEG HAFÍSRÁDSTEFNA Í REYKJAVÍK 10.-13. MAÍ
1971. Jökull, v. 21, 1971, p. 71-72. In
Icelandic. [note on International Sea Ice
Conference in Reykjavík, 1971]

A-71
Fairbridge, R.W., ed. (1966)

ENCYCLOPEDIA OF OCEANOGRAPHY. New York, Reinhold, 1966. 1021p. Maps, tables, ref. (Encyclopedia of earth sciences series, v. 1) [articles include discussion of bathymetry, meteorology, tides, currents, water masses, geologic history, sediments, and in some cases, biologic oceanography and geomorphology]

A-72
Feder, H.M.; Shaw, D.G.; Naidu, A.S. (1976)
ARCTIC COASTAL ENVIRONMENT OF ALASKA, V. 2:
A COMPILATION AND REVIEW OF SCIENTIFIC LITERATURE
OF THE ARCTIC MARINE ENVIRONMENT. Alaska. Univ.
Institute of Marine Science. Report no. 76-5,
May 1976. 200p. Ref.

A-73
Fedorov, E.K., ed. (1967)
METEOROLOGIIA I GIDROLOGIIA ZA 50 LET SOVETSKOI
VLASTI (Meteorology and hydrology during 50 years of Soviet regime). Leningrad,
Gidrometeorologichesko Izd-vo, 1967. 277p. Ref.
In Russian. [accounts of meteorological and hydrological studies made by the U.S.S.R. since 1917]

A-74
Finlayson, D.J. (1973)
TECHNIQUES FOR LAYING INSTRUMENTS IN ICE-COVERED WATERS. Canada. Defence Research Establishment Ottawa. DREO Technical Note 73-7, 1973. 3p.
NTIS: AD-781 351. (Also in: Polar Record, v. 16(105), 1973, p. 854-55.)

A-75 *
Fischer, R.J. (1968)
AIR SUPPORT OF DRIFTING STATIONS - A DECADE OF
EXPERIENCE. (In: Sater, J.E., ed. Arctic
Drifting Stations: A Report on Activities
Supported by the Office of Naval Research.
Proceedings of a symposium held 12-15 April 1966
in Warrenton, Va. Washington, D.C., Arctic
Institute of North America, 1968, p. 81-90.)

A-76
Fletcher, Joseph O. (1968)
CHANGING CLIMATE. Rand Corp. Report P-3933,
Sept. 1968. 28p. NTIS: AD-675 950. [climatology, periodic variations, sea ice, statistical analysis]

A-77
Fletcher, Joseph O. (1971)
PROBING THE SECRETS OF ARCTIC ICE. Naval
Research Reviews, v. 24(3), 1971, p. 9-24.

A-78
Fletcher, Joseph O. et al, ed. (1966)
SOVIET DATA ON THE ARCTIC HEAT BUDGET AND ITS
CLIMATIC INFLUENCE. Rand Corp. Research
Memorandum RM-5003-PR, 1966.

A-79
Fletcher, Joseph O., ed. (1966)
SYMPOSIUM ON THE ARCTIC HEAT BUDGET AND ATMOSPHERE
CIRCULATION, PROCEEDINGS. Held 31 Jan.-4 Feb. 1966,
Lake Arrowhead, Calif. Rand Corp. Research
Memorandum RM-5233-NSF, 1966.

A-80
Flohn, H. (1974)
INSTABILITY AND ANTHROPOGENEOUS MODIFICATION OF
THE CLIMATE. Annalen der Meteorologie, Neue Folge
(Deutscher Wetterdienst), no. 9, 1974, p. 25-31.
NTIS: N76-17712. In German. [interpretation]

proposed for the recent cooling-off of the Arctic]

A-81 *

FORTY-NINTH ANNUAL REPORT ON THE WORK OF THE SCOTT POLAR RESEARCH INSTITUTE. Polar Record, v. 18(113), May 1976, p. 193-200. 33 ref.

A-82

Frankenstein, Guenther E., ed. (1975)
INTERNATIONAL SYMPOSIUM ON ICE PROBLEMS, 3RD,
PROCEEDINGS. Held 18-21 Aug. 1975, Hanover, N.H.
International Assn. of Hydraulic Research, 1975.
627p.

A-83

Garrison, G.R.; Pence, E.A. (1973)
STUDIES IN THE MARGINAL ICE ZONE OF THE CHUKCHI
AND BEAUFORT SEAS. Washington. Univ. Applied
Physics Laboratory. Report APL-UW-7223, 1973.
228p. NTIS: AD-908 568.

A-84 *

Gates, W. Lawrence (1974)

NUMERICAL MODELING EXPERIMENTS. (<u>In</u>: <u>U.S.</u>

Contribution to the Polar Experiment (POLEX),

Part 1: POLEX-GARP (North). Washington, D.C.,

National Academy of Sciences, 1974, p. 80-95.

24 ref.) [atmospheric circulation, sea ice,

mathematical models, heat balance, pack ice]

A-85
Gerasimov, I.P., ed. (1976)
INTERNATIONAL GEOGRAPHICAL CONGRESS, 23RD,
PROCEEDINGS, V. 3: GEOGRAPHY OF THE OCEAN. Held
in Moscow, July-Aug. 1976. Moscow, 1976. 102p.
In English and French.

A-86
GLOSSARY OF ICE TERMS. (<u>In</u>: <u>Proceedings of the</u>
Canadian Seminar on Icebergs, 6-7 Dec. 1971,
Halifax, Nova Scotia. Canada, Dept. of Defense,

A-87 *

1971, p. 163-71.)

Goddard, Wilson B. (1972) UNIVERSITY OF CALIFORNIA (DAVIS) FIELD STUDIES. AIDJEX Bulletin, no. 14, 1972, p. 35-36.

A-88

Goldberg, F. (1970)

ISON T-3. Polarboken, 1970, p. 130-40. In Norwegian. Twork undertaken at scientific stations on ice islands, particularly T-31

A-89

Goodman, R.H. (1974)
OFFSHORE EXPLORATION IN THE ARCTIC ENHANCED BY ICE
MEASURING TECHNIQUES. Oilweek, v. 25(6), March
1974, p. 10-11. 18 ref.

A-90 *

Gordienko, P.A. (1967)
DIE POLARFORSCHUNG DER SOWJETUNION (Polar investigations of the Soviet Union). Dusseldorf, Econ-Verlag, 1967. 350p. Maps, tables. In German.

A-91*
Gordienko, P.A. (1966)
SCIENTIFIC OBSERVATIONS FROM, AND THE NATURE OF
DRIFT OF THE "NORTH POLE" STATIONS (ON 25TH ANNIVERSARY OF THE ESTABLISHMENT OF DRIFTING STATION
NORTH POLE-1). (In: Ostenso, Ned A., ed.
Problems of the Arctic and Antarctic, no. 11.
Montreal, Arctic Institute of North America, 1966,
Section B. 19p. Fig., tables, ref.) (Translated
from Problemy Arktiki i Antarktiki, no. 11, 1962.)
Itypes of investigations conducted, types of data
obtained, geographic distribution and composition
of research teams, the periods of observation,
and the instrumentation of North Pole-1 for the
period 1937-62 are discussed]

Grabham, A.L.; Sherman, John W., III (1973)
SKYLAB EARTH RESOURCES EXPERIMENT PACKAGE EXPERIMENTS IN OCEANOGRAPHY AND MARINE SCIENCE. U.S.
National Environmental Satellite Service, Spacecraft Oceanography Group. Technical Memorandum
NESS-51, 1973. 81p. NTIS: COM-74-11740.
[prepared to provide a reference for marine
scientists for coordination and exchange of information in connection with the SKYLAB Earth Resources
Experiment Package (EREP) missions of 1973]

A-93
Grauman, R.J.; Catlin, R.G. (1975)
DESIGN OF AN AUTOMATIC WEATHER STATION FOR THE
ARCTIC OCEAN--REAL TIME ENVIRONMENTAL PREDICTION
SYSTEM FOR BEAUFORT SEA. (<u>In</u>: World Meteorological
Organization. <u>Automated Meteorological Systems</u>.
Geneva, WMO, 1975, p. 114-22. NTIS: N76-28743.)

A-94
Gray, E. (1969)
INCENTIVES KEY TO CONQUERING ICE. Oilweek,
v. 20(15), 2 June 1969, p. 18-23. Idigests of
several papers presented at Man in Cold Water
Conference held at McGill Univ. 1969]

Groen, P. (1967)

THE WATERS OF THE SEA. London, Van Nostrand,
1967. 328p. Fig., ref. (Translated from De
Wateran van de Wereldzee.) [includes icebergs,

ice islands, ground ice, formation, thawing and gravity of sea ice, thickness of polar ice, the "Great Ice Barrier", and ice drift]

A-96

GUIDE TO SOVIET LITERATURE ACCESSIONS IN THE ATMOSPHERIC SCIENCES LIBRARY AND THE GEOPHYSICAL SCIENCES LIBRARY. Silver Spring, Md., Environmental Data Service, 1968. 79p.

NTIS: PB-178 693.

A-97
GUIDE TO WORLD INVENTORY OF SEA, LAKE, AND RIVER
ICE. Paris, UNESCO/IAHS, IAHS Technical Papers
in Hydrology no. 9, 1972. 23p. Fig., ref.
[methods for standardization of data collection]

A-98
Gunn, Wade W. (1973)
BIBLIOGRAPHY OF THE NAVAL ARCTIC RESEARCH LAB.
Arctic Institute of North America. Technical
Paper, no. 16, Technical Publication no. 24, April
1973. 181p. NTIS: AD-759 650. [bibliography,
in two parts, of writings that have evolved from
work conducted at, or assisted by, the Naval Arctic
Research Laboratory at Barrow, Alaska]

A-99
Guthrie, J.J. (1974)
SEA ICE EXPLORATION-THE LAST FRONTIER. (In:
Offshore Technology Conference, 6th, Proceedings,
v. 2. Held in Houston, Texas, 6-8 May 1974.
Dallas, Texas, 1974, p. 89-94.)

A-100
Hamelin, Louis-Edmond (1970)
CONTRIBUTION AU VOCABULAIRE GEOGRAPHIQUE DES PAYS
FROIDS: PERIGLACIAIRE ET GLACES FLOTTANTES.
Revue de Geographie de Montreal, v. 24(3), 1970,
p. 305-09. Tables. In French. [discussion of
French periglacial and floating ice terminology]

A-101
Hanson, Kirby J. (1972)
REMOTE SENSING OF THE OCEAN. (In: Derr, V.E., ed.
Remote Sensing of the Troposphere. Boulder, Colo.,
1972, Chapter 22. 56p.)

A-102
Hare, F. Kenneth (1968)
THE ARCTIC. Royal Meteorological Society.
Quarterly Journal, v. 94(402), Oct. 1968, p. 43959. 10 fig., 2 tables, 63 ref.

A-103
Hartman, C.W.; Carlson, R.F. (1970)
BIBLIOGRAPHY OF ARCTIC WATER RESOURCES. Alaska.
Univ. Institute of Water Resources. Report no.
IWR-11, 1970. 538p.

A-104
Hatchwell, Joseph A. (1972)
CONCEPTS FOR DATA COLLECTION IN THE ARCTIC.
Arctic Institute of North America. Technical
Report, May 1972. 72p. Ref. [new concepts for collecting and processing data gathered above, on, and under sea ice and from contiguous land areas of the Arctic Basin described and evaluated]

A-105 *
Heap, John A. (1972)
INTERNATIONAL CO-OPERATION IN SEA ICE OBSERVING,
RECORDING AND REPORTING. (In: Karlsson, T., ed.
Sea Ice: Proceedings of an International Conference. Held 10-13 May 1971, Reykjavik. National
Research Council, 1972, p. 80-83.) [reviews development of sea ice services, outlines present
position and considers further steps]

A-106 *
Heiberg, Andy (1973)
AIDJEX FIELD OPERATIONS, FALL 1972. AIDJEX
Bulletin, no. 18, 1973, p. 1-4.

A-107 *
Heiberg, Andy (1976)
AIDJEX FIELD OPERATIONS TO AUGUST 1975. (In:
International Conference on Port and Ocean
Engineering under Arctic Conditions, 3rd,
Proceedings. Held 11-15 Aug. 1975, Fairbanks,
Alaska. Institute of Marine Science, Univ. of
Alaska, 1976, p. 487-93.)

A-108
Heiberg, Andy (In press)
AIDJEX FIELD PROGRAM. Presented at Symposium on
Sea Ice Processes and Models, Seattle, Univ. of
Washington, 6-9 Sept. 1977, sponsored by ICSI and
AIDJEX.

A-109*
Heiberg, Andy; Bjornert, R. (1972)
OPERATIONS AND LOGISTICS SUPPORT 1972 AIDJEX
PILOT STUDY. <u>AIDJEX Bulletin</u>, no. 14, 1972, p. 112.

A-110
Herbert, W. (1970)
TRANS-POLAR JOURNEY, FORMULA FOR AN EXPEDITION,
16 MONTHS ON ARCTIC ICE. Geographical Magazine,
v. 42(8), 1970, p. 567-76. Map. Ephotos showing
oblique and ground views of the ice floes,
pressure ridges, mush ice-belt, cracks, hummocks]

A-111
Herlinveaux, R.H.
SOME CROSS-SECTIONS OF BEAUFORT SEA DATA. Victoria,
B.C., Marine Sciences, Pacific Region, 1973.
Unpublished manuscript.

A-112*
Hessler, Victor P. (1968)
CRITIQUE AND EVALUATION OF DRIFTING STATION OPERATION ARLIS III AND ARLIS IV. (In: Sater, J.E.,
ed. Arctic Drifting Stations: A Report on
Activities Supported by the Office of Naval
Research. Proceedings of a symposium held 12-15
April 1966 in Warrenton, Va. Washington, D.C.,
Arctic Institute of North America, 1968, p. 10106.) [recommends drifting stations as ideal
sites for telluric, geomagnetic and auroral studies]

A-113 Hessler, Victor P. (1966) ON A FLOATING ISLAND. <u>Science</u>, v. 151(3716), March 1966, p. 1360-1362. 6 fig.

A-114
Hessler, Victor P. (1966)
VIEWS OF AN ARCTIC DRIFTING STATION. Naval
Research Reviews, v. 19(5), 1966, p. 14-18.
[photographs taken on Arlis IV, March-April 1965]

A-115
Hisdal, V. (1976)
GEOGRAPHY OF SVALBARD: A SHORT SURVEY. Norsk
Polarinstitutt. Polarhandbok no. 2, 1976. 73p.
Map, 10 ref.

A-116
Hudson, T.A. (1973)
ARCTIC OFFSHORE DATA GAPS AND HOW TO FILL THEM.
(In: Offshore Technology Conference, 5th, Papers.
Held in Houston, Texas, 30 April-2 May 1973. OTC
Paper no. 1808, 1973, p. I-717-26. 19 ref.)

A-117
Hunkins, Kenneth L. (1974)
THE AIDJEX OCEANOGRAPHIC PROGRAM. (In: IAPSO First Special Assembly at Melbourne, Proces-Verbaux no. 13, 1974, p. 131.) [abstract only]

A-118
Hunkins, Kenneth L. (1971)
ARCTIC OCEANOGRAPHIC MEASUREMENTS FROM DRIFTING
ICE ISLANDS. Palisades, N.Y., Lamont-Doherty
Geological Observatory, 1971. 129p.
NTIS: AD-728 803. [describes research on various aspects carried out in recent years from camps in arctic waters on T-3 and Arlis II]

A-119
Hunkins, Kenneth L. (1974)
ICE, OCEAN, ATMOSPHERE. Oceanus, v. 27, Spring
1974, p. 37-41. 2 fig.

A-120
Hunkins, Kenneth L. (1972)
LAMONT-DOHERTY GEOLOGICAL OBSERVATORY PRELIMINARY
REPORTS: DYNAMICAL AND PHYSICAL OCEANOGRAPHY UNDER
ARCTIC SEA ICE. AIDJEX Bulletin, no. 14, 1972,
p. 45-58.

A-121 *
Hunkins, Kenneth L. (1975)
THE OCEANOGRAPHIC PROGRAM FOR THE ARCTIC ICE
DYNAMICS JOINT EXPERIMENT. AIDJEX Bulletin, no. 28,
1975, p. 48-59. 2 fig., 7 ref. NTIS: AD-A007 567.
(Also Columbia Univ. Lamont-Doherty Geological
Observatory. Technical Report TR-2, March 1975.
24p.)

A-122
Hunkins, Kenneth L. (1976)
PHYSICAL OCEANOGRAPHY IN AIDJEX PROGRAM. Naval
Research Reviews, v. 29(3), 1976, p. 52-60. 7 ref.

[pack ice, wind stress, drift stations]

A-123
Hunkins, Kenneth L. (In press)
REVIEW OF THE AIDJEX OCEANOGRAPHIC PROGRAM.
Presented at Symposium on Sea Ice Processes and
Models, Seattle, Univ. of Washington, 6-9 Sept.
1977, sponsored by ICSI and AIDJEX.

A-124
Hunt, W.R. (1970)
ANNUAL REPORT 1969-1970. Alaska. Univ.
Institute of Arctic Environmental Engineering.
Annual Report, 1969-70, 1970. 16p. [sea ice, ice islands, heat transfer]

A-125
Hunt, W.R.; Naske, C.M. (1977)
BEAUFORT SEA, CHUKCHI SEA, AND BERING STRAIT
BASELINE ICE STUDY PROPOSAL. (In: Environmental
Assessment of the Alaskan Continental Shelf, v. 3.
Boulder, Colo., Environmental Research Lab., 1977,
p. 689-99.) Lice navigation, ice conditions,
data recording

A-126 *
Iakovlev, G.N. (1966)
ICE RESEARCH IN CENTRAL ARCTIC. (In: Ostenso,
Ned. A., ed. Problems of the Arctic and Antarctic,
no. 11. Montreal, Arctic Institute of North
America, May 1966, Section F. 23p. Fig., 26 ref.)
(Translated from Problemy Arktiki i Antarktiki, no.
11, 1962.) [research on physical properties and
distribution of ice being conducted from drifting
stations]

A-127 *
ICE CHARTS OF THE BRITISH METEOROLOGICAL OFFICE.
Polar Record, v. 14(92), 1969, p. 680. [distribution of floating ice in Northern Hemisphere]

A-128
ICE OBSERVERS TO BEGIN STUDIES AT NAVOCEANO. U.S.
Naval Oceanographic Office. Bulletin no. 25-69,
Dec. 1969, p. 13. Lice forecasting, ice conditions

A-129
ICE SEMINAR: A CONFERENCE SPONSORED BY THE
PETROLEUM SOCIETY OF C.I.M., CALGARY, ALBERTA,
6-7 May 1968, PAPERS. Canadian Institute of
Mining and Metallurgy, Special Volume no. 10, 1969.
110p. Graphs, maps, tables, ref. [papers on recent technology, science, and experience in the field of ice conditions]

A-130
Iceland. National Research Council (1971)
ABSTRACTS OF PAPERS: INTERNATIONAL SEA ICE
CONFERENCE, REYKJAVIK, ICELAND, MAY 10-13, 1971.
Reykjavik, National Research Council of Iceland,
1971. 47p. [abstracts only]

A-131
Ichiye, T. (1965)
OCEANOGRAPHIC PROBLEMS OF UTILIZATION OF SATELLITES.
(In: Oceanography from Space: Proceedings of
Conference on the Feasibility of Conducting
Oceanographic Explorations from Aircraft, Manned
Orbital and Lunar Laboratories. Held at Woods
Hole, Mass., 24-28 Aug. 1964, April 1965, p. 16973. 12 ref.)

A-132
INSTRUKTSIYA O PORYADKE SOOBSHCHENIYA LEDOVYYKH
SVEDENIY S LEDOKOLOV, RABOTAYUSHCHIK V MORE
(Instruction on reporting ice formation from
icebreakers working at sea). Leningrad, Glavnaya
Geofizicheskaya Observatoriya, [no date]. 4p.
In Russian.

A-133
Interagency Arctic Research Coordinating Committee (1974)
FY 1973 REPORT. Arctic Bulletin, v. 1(3), Winter 1974, p. 69-144.

A-134
International Association of Hydraulic Research.
Committee on Ice Problems (1975)
REPORT OF TASK-COMMITTEE ON STANDARDIZING TESTING
METHODS FOR ICE. (In: Frankenstein, Guenther E.,
ed. International Symposium on Ice Problems, 3rd,
Proceedings. Held 18-21 Aug. 1975, Hanover, N.H.
International Assn. of Hydraulic Research, 1975,
p. 607-18.)

A-135

International Association for Hydraulic Research (1972)

SYMPOSIUM ON ICE AND ITS ACTION ON HYDRAULIC STRUCTURES, 2ND, PROCEEDINGS. Held in Leningrad 26-29 Sept. 1972. Leningrad, International Assn. for Hydraulic Research, 1972.

A-136 *

INTERNATIONAL CONFERENCE ON PORT AND OCEAN ENGINEERING UNDER ARCTIC CONDITIONS, 3RD, PROCEEDINGS. Held 11-15 Aug. 1975, Fairbanks, Alaska. Institute of Marine Science, Univ. of Alaska, 1976.

A-137

INTERNATIONAL CONFERENCE ON PORT AND OCEAN ENGINEERING UNDER ARCTIC CONDITIONS, 2ND, PROCEEDINGS. Held 27-30 Aug. 1973 in Reykjavik. Univ. of Iceland, 1974. 80lp. [ports, ice navigation, ocean waves, ice breaking, sea ice, ice surveys]

A-138

INTERNATIONAL CONFERENCE ON PORT AND OCEAN ENGINEERING UNDER ARCTIC CONDITIONS, 1ST, PROCEEDINGS. Held 23-30 Aug. 1971 in Norway. Trondheim, Technical Univ. of Norway, 1972. 1457p. [ports, ocean waves, sea ice, ice pressure, ice strength, fast ice, pack ice, hydraulics]

A-139

INTERNATIONAL ICE PATROL. Marine Observer, v. 36(212), 1966, p. 82-85 and v. 37(216), 1967, p. 71-74.

A-140

INTERNATIONAL ICE PATROL. Naval Research Reviews, v. 20(8), Aug. 1967, p. 23-25. 1 fig.

A-141

INTERNATIONAL ICE PATROL SERVICES 1969.
Mariners Weather Log, v. 13(2), March 1969, p. 5556. 2 fig.

A-142

Jahn, A. (1971)

LOD I ZLODOWACENIA (Ice and glaciation). Warsaw, Panstwowe Wydawnictwo Naukowe, 1971. 316p. Ref. In Polish.

A-143

Japan. Meteorological Agency (1975)
RESULTS OF MARINE METEOROLOGICAL AND OCEANOGRAPHICAL OBSERVATIONS, NO. 55, JAN.-JUNE, 1974.
Tokyo, Sept. 1975. 222p.

A-144 *

Johannessen, Ola M., ed. (1969)
ICE AND RELATED STUDIES. WORKSHOP SEMINAR,
MONTREAL, MARCH 1969, ABSTRACTS. McGill Univ.
Marine Sciences Centre. Manuscript Report Series
no. 13, 1969. 78p. Maps, ref. [15] abstracts of
papers on various aspects of sea ice research in
the Arctic, sea ice reconnaissance and prediction,
ice drift, growth and decay]

A-145

Johnson, G.L. (1976)
THE FRIDTJOF NANSEN DRIFT STATION. Naval Research
Reviews, v. 29(5), 1976, p. 64-76. [describes
proposal to freeze ship into arctic pack ice for
multidisciplinary study, including determination
of heat and mass balance of ice cover in Eurasian
basin]

A-146

Kan, S.I. (1974)

MORSKIYE L'DY (Sea ice). Leningrad, Gidrometeoizdat, 1974. 124p. In Russian. Egeneral study of sea ice in Soviet seas and the Antarctic]

A-147

Kapitsa, A.P.; Lineykin, P.S.; Losev, K.S., ed. (1974)

OCEANOLOGY, V. 1: GEOPHYSICS SERIES. Boston,

Mass., G.K. Hall, 1974. 127p.

A-148

Kaplan, H.R. (1967)

THE INTERNATIONAL ICE PATROL - A MEMORIAL TO THE TITANIC. Mariners Weather Log, v. 11(3), May 1967, p. 87-88. Fig.

A-149 *

Karlsson, T. (1971)
INTERNATIONAL SEA ICE CONFERENCE. REYKJAVIK,
ICELAND, 10-13 MAY 1971. Jökull, v. 21, 1971,
p. 70-71.

A-150 *

Karlsson, T., ed. (1972)

SEA ICE: PROCEEDINGS OF AN INTERNATIONAL CONFERENCE. Held 10-13 May 1971, Reykjavik. National Research Council, 1972. 309p.

[Conference was organized into seven sessions dealing with regional studies, ice observation and reporting techniques, sea ice and climate, sea ice mechanics, remote sensing, and a general topics session]

A-151

Keeler, Charles M. (1971)
SNOW AND ICE. American Geophysical Union.
Transactions, v. 52(6), 1971, p. 295-302.
[general review with extensive bibliography]

A-152

Kellogg, William W. (1975)
CLIMATE CHANGE AND THE INFLUENCE OF MAN'S
ACTIVITIES ON THE GLOBAL ENVIRONMENT. (In:
Singer, S. Fred, ed. Changing Global Environment.
Dordrecht, Holland, Reidel, 1975, p. 13-23.
Ref. NTIS: PB-213 676.) [history of changes in
the earth's climate is traced to the present, as
recorded in the rocks and ice caps]

A-153 *

Ketchum, Robert D., Jr. (1971)
NAVOCEANO PARTICIPATION IN AIDJEX. AIDJEX
Bulletin, no. 5, Feb. 1971, p. 32-33. [sea ice, remote sensing, infrared photography, aerial photography, lasers]

A-154
Khodakov, V.G. (1969)
SNEGA I L'DYA ZEMLI (Snow and ice of the earth).
Moscow, Nauka, 1969. 163p. 26 fig., 3 tables,
21 ref. In Russian.

A-155
King, Joseph W. (1975)
SUN-WEATHER RELATIONSHIPS. Aeronautics and Astronautics, v. 13(4), April 1975, p. 10-19. Ref.
(Also in: Solar-Terrestrial Physics and Meteorology: A Working Document, July 1975, p. 109.) Leffect of sun-weather relationships on drift of sea ice]

A-156
Klopov, V.P. (1975)
CHELOVEK V ARKTIKE (Man in the Arctic). Chelovek
i Stikhiya, no. 13, 1975, p. 112-13. In Russian.
[brief account of conditions of life on Soviet
drifting stations]

A-157
Konstantinov, Iu.B. (1968)
NAS NESET K OSTROV ZHANNETTY (We are carried to Ostrov Zhannetty). Leningrad,
Gidrometeorologicheskoe Izdatel'stvo, 1968. 80p.
Map. In Russian.

A-158
Koslowski, G. (1969)
WMO-EISNOMENKLATUR (The WMO ice terminology).
Deutsche Hydrographische Zeitschrift, v. 22(6),
1969, p. 256-67. 2 ref. In German and English.
[German version of the WMO, Maritime Meteorology
Commission's Ice nomenclature of 1967]

A-159 *
Kotliakov, V.M. (1977)
COMPILATION IN THE USSR OF A WORLD ATLAS OF SNOW
AND ICE RESOURCES. Polar Record, v. 18(115),
1977, p. 395. [describes project to be completed
in the early 1980's]

A-160 *
Kotliakov, V.M.; Lapina, I.Ia. (1973)
SOVETSKIE GLYATSIOLOGICHESKIE ISSLEDOVANIYA V
1972 GODU (Soviet glaciological studies in 1972).
Akademiya Nauk SSSR. Institut Geografii.
Materialy Glyatsiologicheskikh Issledovaniy.
Khronika, Obsuzhdeniya, no. 22, 1973, p. 5-13. In
Russian.

A-161 Kovacs, Austin; Kalafut, J. (1970) SEA ICE DATA REPORT. U.S. Coast Guard, 1970.

A-162
Kremer, B.A. (1971)
L'DY ILI SUDA? K ISTORII DREYFUYUSHCHIKH
STANTSIY (Ice or ships? A history of drifting
stations). Letopis' Severa, v. 5, 1971, p. 11431. In Russian. [general history of drifting
stations in polar regions]

A-163
Kremer, B.A. (1969)
239 DNEY NA LEDYANOM OSTROVE (239 days on an ice island). Priroda, no. 8, 1969, p. 96-100. In Russian. Cchronological review of arctic expeditions beginning with the year 1869]

A-164 *
Krutskikh, B.A. et al, ed. (1976)
ICE FORECASTING TECHNIQUES FOR THE ARCTIC SEAS.
New Delhi, Amerind, 1976. NTIS: TT72-52077.
(Translated from Ordena Lenina Arkticheskii i Antarkticheskii Nauchno-Issledovatel'skii Institut.
Trudy, v. 292, 1970.)

A-165
Krutskikh, B.A. (1972)
OSNOVNYE PROBLEMY NAUCHNO-ISSLEDOVATEL SKIKH RABOT
AANII V DEVIATOI PIATILETKE (Basic trends in the scientific research of the Arctic and Antarctic Research Institute in the ninth five-year-plan).
Problemy Arktiki i Antarktiki, v. 39, 1972, p. 510. In Russian. [weather forecasting, ice forecasting, long range forecasting, ice reporting, air water interactions, sea ice, arctic climate, meteorological data]

A-166
Kupetskii, V.N. (1974)
ISPOL'ZOVANIYE SOLNECHNO-ZEMNYKH SVYAZEY DLYA
DOLGOSROCHNOGO PREDVIDENIYA
GIDROMETEOROLOGICHESKIKH YAVLENIY (Use of sunearth relationship for long-term prediction of
hydrometeorological phenomena). (In: Vsesoyuznogo
Soveshchaniya po Soinechno-Atmosfernyye Svyazi v
Teorii Klimata i Prognozakh Pogody, 1st, Moscow,
Oct. 30-Nov. 1, 1972, Trudy. Leningrad,
Gidrometeoizdat, 1974, p. 452-62. Ref.) In
Russian. [solar activity-climate relationships,
solar-weather forecasting relationships]

A-167
Kupetskii, V.N. (1976)
O NAUCHNOM OBESPECHENII NAVIGATSII NA VOSTOKE
ARKTIKI V 1974 G. (Scientific provisions for navigation in the eastern Arctic in 1974).
Geograficheskoe Obshchestvo SSSR. Izvestiya, v. 108(6), Nov.-Dec. 1976, p. 562-65. 4 ref.
In Russian. [ice navigation, weather forecasting, ice reporting]

A-168 Kurelek, William (1975) THE LAST OF THE ARCTIC. Pagurian, 1975.

A-169 *
Laktionov, A.F.; Romanovich, Z.S. (1966)
ABRIDGED LIST OF SOVIET LITERATURE ON ARCTIC
BASIN RESEARCH BY HIGH-LATITUDE EXPEDITIONS AND
DRIFTING STATIONS, 1937-1962. (In: Ostenso,
Ned A., ed. Problems of the Arctic and Antarctic,
no. 11. Montreal, Arctic Institute of North
America, May 1966, Section P. 46 p.) (Translated
from Problemy Arktiki i Antarktiki, no. 11, 1962.)
[Soviet arctic research, drifting stations]

A-170
Lamb, H.H. (1974)
PROCEEDINGS OF THE INTERNATIONAL CONFERENCE ON MAPPING THE ATMOSPHERIC AND OCEANIC CIRCULATIONS AND OTHER CLIMATIC PARAMETERS AT THE TIME OF THE LAST GLACIAL MAXIMUM ABOUT 17,000 YEARS AGO, AND COMPARISONS WITH TODAY'S CONDITIONS AND THOSE OF THE SO-CALLED LITTLE ICE AGE IN RECENT CENTURIES. Held at Norwich on 22 May 1973. Collected Abstracts. East Anglia. Univ. Climate Research Unit. Research Publication no. 2, 1974. 136p. NTIS: PB-245 573.

A-171
Langleben, M.P.; Pounder, Elton R. (1969)
THE ICE COVER-OCCURRENCE, THICKNESS AND MOBILITY.
(In: Man in Cold Water Conference, Proceedings.
Montreal, McGill Univ., 1969, p. 36-37.)
[Outlines main facts concerning sea ice conditions such as occurrence, thickness, distribution, drift]

A-172
LaViolette, Paul E.; Seim, Sandra E. (1969)
SATELLITES CAPABLE OF OCEANOGRAPHIC DATA ACQUISITION - A REVIEW. U.S. Naval Oceanographic Office.
Technical Report no. 215, May 1969. 90p.
NTIS: AD-856 133.

A-173
Lenz, W. (1973)
WAS SICH AUS DEN EISANGABEN IN DEN TÄGLICHEN
FANGMELDUNGEN DER DEUTSCHEN HOCHSEEFISCHEREI
HERAUSLESEN LÄSST-BEISPIEL GRÖNLAND.
Information für die Fishwirtschaft, v. 20(6),
1973, p. 165-67. In German. Idiscusses usefulness
of floating ice observations contained in daily
German fisheries reports with examples from
Greenland waters in 1971-72 and 1972-731

A-174
Lewis, Edward L. (1971)
INTRODUCTION TO ARCTIC SEA ICE. Engineering
Journal, v. 54(1-2), Jan.-Feb. 1971, p. 10-14.
15 ref.

A-175

Lewis, Edward L.; Weeks, Wilford F. (1971)
SEA ICE: SOME POLAR CONTRASTS. (In: Deacon,
Sir George, ed. Symposium on Antarctic Ice and
Water Masses, Tokyo, Japan, 19 Sept. 1970, Papers.
Cambridge, Scientific Committee on Antarctic
Research, 1971, p. 23-34. 3 fig., 44 ref.)
Lreviews difference between ice of land-locked
Arctic Ocean and that of unrestricted Southern
Ocean]

A-176
Lindsay, D.G. (1975)
SEA ICE ATLAS OF ARCTIC CANADA, 1961-1968.
Ottawa, Canada, Dept. of Energy, Mines and
Resources, 1975. 213p. Maps.

A-177 Loewe, Fritz (1970) SCHELFEIS ODER EISSCHELF? (Shelf ice or ice shelf?) Erdkunde, v. 24(2), 1970, p. 144-45. In German.

A-178
McGill Univ. MacDonald Physics Laboratory. Ice
Research Project
ANNUAL REPORT. Montreal, Canada, McGill Univ.
Published annually. [reports research progress,
mainly on sea ice]

A-179
McGill Univ. Marine Sciences Centre
ANNUAL REPORT. Montreal, Canada, McGill Univ.
Published annually. [research studies in sea ice
physics, pollution]

A-180 *
MAIN CONCLUSIONS AND RECOMMENDATIONS OF THE SEA
ICE CONFERENCE. Jökull, v. 19, 1970, p. 158-59.

MAN IN COLD WATER CONFERENCE, MONTREAL, MAY 12-13, 1969, PROCEEDINGS. Montreal, McGill Univ. and Canada, Dept. of Industry, Trade and Commerce, 1969. 51p. Maps. Available from Canadian Society of Oceanology, P.O. Box 2442, Station D, Ottawa KIP

5W5, Canada. Econtains 23 papers presented at this conference of Canadian scientists, engineers and officials]

A-183

Mathieu, Guy (1967)
OCEANOGRAPHY FROM FLETCHER'S ICE ISLAND, T-3.
Geo-Marine Technology, v. 3(2), 1967, p. 14-18.
Thistory of and research on T-33

A-184 *
Mitchell, Peter A. (1976)
AERIAL ICE RECONNAISSANCE AND SATELLITE ICE
INFORMATION MICROFILM FILE. U.S. Naval Oceanographic Office. Reference Publication no. 17,
1976. [1976 supplement, its Reference Publication
17(76), published May 1977; Reference Publication
17(77) is in press]

A-185
MODEL OF A PAST ICE AGE MAY HELP PREDICT CLIMATE
OF THE FUTURE. Maritimes, v. 19(4), Nov. 1975,
p. 10-13.

A-186
Molloy, Arthur E. (1969)
THE ARCTIC OCEAN AND MARINE SCIENCE IN THE NORTH
POLAR REGION. Oceans Magazine, v. 1(2), Feb.
1969, p. 66-77. 10 fig., 6 ref., maps.

A-187

MONTHLY WEATHER REVIEW. Boston, Mass., American Meteorological Society. Published monthly. I journal contains articles describing original research results in meteorology, with particular emphasis on numerical weather prediction, satellite meteorology, general circulation of the atmospheres, atmospheric turbulence and diffusion and air-sea interactions]

A-188
Morse, R.M. (1965)
RECOMMENDATIONS OF PANEL ON SEA ICE. (In:
Oceanography from Space: Proceedings of Conference
on the Feasibility of Conducting Oceanographic
Explorations from Aircraft, Manned Orbital and
Lunar Laboratories. Held at Woods Hole, Mass.,
24-28 Aug. 1964, April 1965, p. 339-40.) [presents
summary of discussions and recommendations to
consider remote sensing of sea ice]

A-189 *
Mustafin, N.V. (1973)
OCEANOLOGICAL INVESTIGATIONS IN THE ARCTIC. (In:
Treshnikov, A.F., ed. Problems of the Arctic and
Antarctic, v. 36-37. New Delhi, Amerind, 1973,
p. 18-45. 63 ref. NTIS: TT72-52006.) (Translated from "Okeanologicheskii issledovaniia v
arktiki," Problemy Arktiki i Antarktiki, v. 36-37,
1970, p. 19-38.)

A-190
Narraway, L.M.; Walker, G.W.; Lakusta, E.M.
(1972)
OFFSHORE CONDITIONS AND PROBLEMS. Canada.
National Research Council. Associate Committee on Geotechnical Research. Technical Memorandum no. 104, 1972, p. 47-56. 2 ref. In English with French summary.

A-191
NATIONAL ACADEMY OF SCIENCES, PROCEEDINGS. Washington, D.C., National Academy of Sciences, 1972.
[weather modification conferences, ocean-atmosphere relationship, role of ocean ice as determinant of world climate]

A-192
Nelson, Richard K. (1969)
HUNTERS OF THE NORTHERN ICE. Chicago and London,
Univ. of Chicago Press, 1969. 429p. Maps.
Cincludes sections describing different kinds of
sea icel

A-193
Nevel, Donald Eugene; Weeks, Wilford F. (1970)
THE VOYAGE OF THE S.S. "MANHATTAN." Military
Engineer, v. 62(406), 1970, p. 80-82. Map.

A-194 *
Nikolaev, S.G. (1976)

EXPERIMENT IN ORGANIZING OCEANOGRAPHIC INVESTIGATIONS OF THE ICE-EDGE ZONE OF THE CHUKCHI SEA.

(In: Treshnikov, A.F., ed. Problems of the Arctic and Antarctic, v. 42. New Delhi, Amerind, 1976, p. 36-43. 5 ref. NTIS: TT75-52018.) (Translated from "Opyt organizatsii okeanograficheskikh issledovanii v prikromochnoi oblasti Chukotskogo moria," Problemy Arktiki i Antarktiki, v. 42, 1973, p. 31-36.) [fast ice, ice edge, oceanographic surveys, water temperature]

A-195
Nikolaev, V.D. (1966)
PODVIG I NAGRADA (Heroism and reward). <u>Druzhba</u>
Narodov, no. 11, 1966, p. 198-218. In Russian.
Edescribes the hardships besetting drifting
station North Pole-14, set up April 1965 on a
2x3 km ice island

A-196
NOMENKLATURA MORSKIKH L'DOV: USLOVNYE
OBOZNACHENIIA DLIA LEDOVYKH KART (Sea ice
nomenclature: Conventional terms used on ice
maps). Leningrad, Gidrometeoizdat, 1974. 85p.
Maps. In Russian and English. Cover two hundred
terms relating to ice are defined in Russian, their
English equivalents given]

A-197
Norina, A.M. (1968)
HYDROLOGICAL CHARACTERISTICS OF THE NORTHERN
BARENTS SEA. U.S. Naval Oceanographic Office.
Translation no. 373, 1968. 42p. 9 fig., 7 tables, 18 ref. NTIS: AD-669 876. (Translated from "Gidrokhimicheskaya kharakteristika severnoi chasti Barentseva morya," Gosudarstvenni Okeanograficheskii Institut. Trudy, v. 83, 1965, p. 243-271.) [Seasonal variations, phytoplankton, nitrites, ice conditions]

A-198
Nusser, Franz (1965)
NEUE EISBEZEICHNUNGEN FÜR UNTERSEEBOOTFAHRTEN
UNTER DEM EIS (New ice terminology for submarine
trips under ice). Deutsche Hydrographische
Zeitschrift, v. 17(5), April 1965, p. 236-37.
Ref. In German with English and French summaries.
Inavigation underneath the ice cover offers
problems of how to designate the subsurface ice
formations from submariner's point of view]

A-199
OCEAN '74: IEEE INTERNATIONAL CONFERENCE ON
ENGINEERING IN THE OCEAN ENVIRONMENT, RECORD, v. 1.
Held 21-23 Aug. 1974, in Halifax, Nova Scotia.
New York, Institute of Electrical and Electronic
Engineers, Publication no. 74 CHO 873-0 OCC, 1975.
430p. Ref.

A-200
OCEANOGRAPHIC CRUISE USCGC NORTHWIND--CHUKCHI,
EAST SIBERIAN AND LAPTEV SEAS, AUGUST-SEPTEMBER
1963. U.S. Coast Guard. Oceanographic Report
no. 6, March 1965. 69p. [data, oceanography,
ice meteorology, bathymetry, cruises]

A-201
OCEANOGRAPHIC DATA REPORT: D'IBERVILLE FIORD,
ELLESMERE ISLAND, N.W.T.: MARCH TO APRIL 1974:
AUGUST 1974. Canada. Marine Sciences Directorate.
Pacific Region. Pacific Marine Science Report 75-1,
Feb. 1975. 126p. [conductivity, oceanographic data, pressure variations, sea ice, sound velocity, temperature variations]

A-202
OCEANOGRAPHICAL OBSERVATIONS FROM DANISH LIGHTVESSELS AND COASTAL STATIONS. Charlottenlund,
Denmark, Danish Meteorological Institute, 1972.
151p. NTIS: N73-29386. In English and Danish.
Idata on surface temperatures of the North Atlantic
in tabular form; salinity and current observations]

A-203
OCEANOGRAPHY. U.S. Defense Documentation Center.
Report Bibliography Jan. 1969-April 1973, TAS-73-55,
1973. 405p. NTIS: AD-766 200. [selection of unclassified-unlimited distribution references]

A-204
OCEANOGRAPHY. U.S. Defense Documentation Center.
Report Bibliography Jan. 1963-June 1968,
'TAS-69-36-1, 1969. 645p. NTIS: AD-689 700 and
AD-855 000. [two-volume bibliography includes references to marine life, ocean waves, tides, currents, properties of sea water and ice ocean-bottom topography and composition, equipment, and oceanographic vessels]

A-205 OCEANOGRAPHY/ACOUSTICS. Naval Ship Systems Command Technical News, v. 16(1), Jan. 1967, p. 42-43. 3 fig. [acoustics, sea ice, engineering sonar]

A-206
OFFSHORE TECHNOLOGY CONFERENCE, 5TH, PAPERS, v. 1.
Held in Houston, Texas, 30 April-2 May 1973.
888p. Ref. [sea ice, engineering, meteorological factors, ice navigation]

A-207
Olenicoff, Sergei M. (1971)
THE SOVIET DARMS. Rand Corp. Paper P-4679, 1971.
20p. NTIS: AD-738 073. (Also in: AIDJEX
Bulletin, no. 7, April 1971, p. 5-23.) [Soviet scientists have developed and deployed Drifting Automatic Radio-Meteorological Stations (DARMS) specially designed to operate and gather data in the pack-ice environment of the Arctic]

A-208 *
Olenicoff, Sergei M. (1973)
THE SOVIET DARMS PROGRAM: TWENTY YEARS OF
DEVELOPMENT, DEPLOYMENT, AND DATA. AIDJEX
Bulletin, no. 22, 1973, p. 8-34. [describes Soviet
work in Arctic Ocean since 1953 with DARMS]

A-209*
Olenicoff, Sergei M. (1968)
SOVIET DEVELOPMENT AND USE OF DRIFTING AUTOMATIC
RADIOMETEOROLOGICAL STATIONS FOR ARCTIC RESEARCH.
Rand Corp. Research Memorandum RM-5624-PR, May
1968. 74p. 21 fig., 6 tables, ref.
NTIS: AD-669 802. [ice drift, instrumentation, meteorological measurement]

A-210 *
Olenicoff, Sergei M. (1975)
SOVIET LABORATORY FOR SEA ICE RESEARCH. Arctic
Bulletin, v. 1(5), 1975, p. 208-17. 4 fig., ref.
Elow temperature research, artificial ice, lab
techniques, ice models, ice breaking]

A-211 *
Ostenso, Ned A., ed. (1966)
PROBLEMS OF THE ARCTIC AND ANTARCTIC, no. 11.
Montreal, Arctic Institute of North America, May 1966.

A-212
Paulson, Clayton A. (In press)
AIDJEX ATMOSPHERIC PROGRAM REVIEW. Presented
at Symposium on Sea Ice Processes and Models,
Seattle, Univ. of Washington, 6-9 Sept. 1977,
sponsored by ICSI and AIDJEX.

A-213 *
PERENNIAL ICE AND SNOW MASSES. UNESCO, Technical
Papers in Hydrology, v. 1, 1970. 59p.

A-214
Peschanskii, I.S. (1968)
ICE SCIENCE AND TECHNOLOGY. CRREL Translation
no. 117, 1968. 67p. NTIS: AD-715 026.
(Translated from Ledovedeniye i Ledoteknika.
Leningrad, Izdatel'stvo, revised ed., 1967, p. 134379.) [proposed classification of the ice cover
cn the basis of its origin]

A-215 *
Peschanskii, I.S.; Iakovlev, G.N.; Petrov, I.G.
et al (1970)
PROSPECTS AND RESULTS OF ICE RESEARCH. (In:
Treshnikov, A.F., ed. Problems of the Arctic and
Antarctic, v. 36-37. New Delhi, Amerind, 1970,
p. 149-73. NTIS: TT72-52006.) (Translated from
"Itogi i perspektivy ledoissledovatel'skikh rabot,"
Problemy Arktiki i Antarktiki, v. 36-37, 1970,
p. 116-34.) [recent Soviet work in studying
properties of floating ice]

A-216
Petrov, I.G. (1976)
IZUCHENIE L'DOV NA DREIFUISHCHIKH STANTSIIAKH (Studying ice from drift stations). Voprosy Geografii, v. 101, 1976, p. 70-86. 14 ref. In Russian. [drift stations, ocean currents, ice cover thickness, ice structure, ice composition, ice temperature, ice surface, ice air interface, heat transfer]

A-217 *
Pounder, Elton R.; Langleben, M.P. (1972)
MCGILL ICE PHYSICS GROUP ACTIVITIES. AIDJEX
Bulletin, no. 14, 1972, p. 37.

A-218
Proskuriakov, B.V. (1965)
OSNOVNYE NAPRAVELENIIA NAUCHNYKH ISSLEDOVANII
V SSSR V OBLASTI LEDOTERMIKI (Basic trends in ice research in the U.S.S.R.). Vsesoiuznyi Nauchno-Issledovatel'skii Institut Gidrotekhniki.

Izvestiya, v. 78, 1965, p. 59-70. 44 ref. In Russian with English and French summaries. [ice thermal properties, ice jams, sea ice, ice pressure]

A-219
Purrett, L. (1971)
THE SHIFTING WORLD OF ARCTIC SEA ICE. Science
News, v. 100(5), July 1971, p. 80-81. Coutlines
aims of AIDJEXJ

A-220 Quam, Louis O. (1966) ARCTIC BASIN RESEARCH. Naval Research Reviews, v. 19(10), 1966, p. 1-15. [oceanographic research since 1947; history of ice island drifts]

A-221
Rasmussen, Knud J. (1968)
ACROSS ARCTIC AMERICA, NARRATIVE OF THE FIFTH
THULE EXPEDITION. Westport, Conn., Greenwood,
1968.

A-222
Reed, John C.; Sater, J.E., ed. (1975)

THE COAST AND SHELF OF THE BEAUFORT SEA.

Proceedings of a symposium held in San Francisco, 7-9 Jan. 1974. Arlington, Va., Arctic Institute of North America, 1975. 750p.

A-223
REPORT OF COMMITTEE A TO PLENARY ON ITEM 8: SEA
ICE. (In: World Meteorological Organization.
Commission for Maritime Meteorology, 5th Session.
Held in Kingston, R.I., 1968. WMO, Unbound Papers,
no. CMM-V/PINK 1, 1968. 14p. 3 ref.) [meteorological data, exploration, international cooperation]

A-225
Roots, E.F. (1976)
DATA AVAILABILITY FROM THE ARCTIC ICE DYNAMICS
JOINT EXPERIMENT (AIDJEX). Canadian Geophysical
Bulletin, v. 29, 1976, p. vii-xi. [describes
what is available in the data bank and how it may
be obtained]

A-226*
Sackinger, William M. (1977)
ARCTIC COASTAL RESEARCH ON SEA ICE AND OFFSHORE
PERMAFROST. Arctic Bulletin, v. 2(10), 1977,
p. 169-76. 35 ref. [ice mechanics]

A-227
Samoilenko, Vladimir (1966)
ENERGY FROM THE ARCTIC. <u>Discovery</u>, v. 25(6),
June 1966, p. 17-20. 3 fig., map. [weather,
energy, ice elimination, heat balance, theoretical]

A-228*
Santeford, Henry S.; Smith, J.L., comp. (1974)
ADVANCED CONCEPTS AND TECHNIQUES IN THE STUDY OF
SNOW AND ICE RESOURCES: 'An Interdisciplinary
Symposium Held at Monterey, Calif., 2-6 Dec. 1973.
Washington, D.C., National Academy of Sciences,
1974. 789p. NTIS: AD-787 130. [information
needs and distinguishing characteristics, information systems, radar techniques, remote sensing
techniques, nuclear techniques, and miscellaneous
techniques]

A-229 Sater, J.E. (1969) THE ARCTIC BASIN. Washington, D.C., Arctic Institute of North America, 1969. 337p.

A-230*
Sater, J.E., ed. (1968)

ARCTIC DRIFTING STATIONS: A Report on Activities
Supported by the Office of Naval Research. Proceedings of a symposium held 12-15 April 1966
in Warrenton, Va. Washington, D.C., Arctic
Institute of North America, 1968. 475p. Esea
ice islands, drift stations, logistics, atmospheric physics]

A-231 Sater, J.E. (1974) BEAUFORT SEA SYMPOSIUM REPORT. Coastal Research Notes, v. 4(2), 1974, p. 1-3.

A-232
Sater, J.E. (1970)
NAVAL SURFACE SHIP ARCTIC MISSIONS, V. 3:
ENVIRONMENT OF THE ARCTIC OCEAN AND THE RIMLAND.
Arctic Institute of North America. Technical
Report TR-N3001, Appendix B, 1970. 326p.
NTIS: AD-716 416. Esea ice, ocean currents,
climatology, geology of Arctic Ocean and coastal
areas]

A-233*
Schwarz, J. (In press)
NEW DEVELOPMENTS IN MODELING ICE PROBLEMS.
Presented at International Conference on Port and Ocean Engineering under Arctic Conditions,
4th, Memorial Univ. of Newfoundland, 26-30 Sept.
1977.

A-234
SCIENTIFIC PLAN FOR THE PROPOSED NANSEN DRIFT
STATION. Washington, D.C., National Academy of
Sciences, 1976. 247p. Edrift stations, sea ice,
ice physics]

A-235
SEA ICE. (In: World Meteorological Organization.
Commission for Maritime Meteorology, 5th Session.
Held in Kingston, R.I., 1968. WMO, Unbound
Papers, no. CMM-V/DOC. 7, 1968. 6p. 2 ref.

A-236
SEA ICE: REESTABLISHMENT OF THE WORKING GROUP ON SEA ICE. (In: World Meteorological Organization. Commission for Maritime Meteorology, 5th Session. Held in Kingston, R.I., 1968. WMO, Unbound Papers, CMM-V/DOC. 38, 1968. 5p. 7 ref.

A-237
Sergin, S.Ia. (1974)
GEOFIZICHESKIE ISSLEDOVANIIA PLANETARNOI MODELI
SISTEMY "LEDNIKI-OKEAN-ATMOSFERA." Vladivostok,
1974. 196p. In Russian with English summaries.

A-238
Shamont'ev, V.A.; Tsurikov, V.L. (1973)
PROBLEMY MORSKOGO LEDOVEDENIIA. KONFERENTSIIA V
LENINGRADE (Problems in studying sea ice.
Conference in Leningrad). Akademiya Nauk SSSR.
Vestnik, no. 10, Oct. 1973, p. 108-110. In
Russian. [arctic sea ice, ice forecasting, aerial reconnaissance, drifting, navigating chemistry, ice cover dynamics, operation of drift stations]

A-239
Shoemaker, B.H. (1976)
SHIPS OF ICE. U.S. Naval Institute. Proceedings, v. 102(2), Feb. 1976, p. 103-06. [pack ice, history, drift stations]

A-240*
Shpaikher, A.O. (1966)
LEDOVYY ATLAS KANADSKOY ARKTIKI (Ice atlas of the Canadian Arctic). Problemy Arktiki i
Antarktiki, v. 23, 1966, p. 50-51. In Russian.
Treview of C.W.M. Swithinbank's atlas published in 1960]

A-241 *
Shpaikher, A.O. (1973)
U.S. NAVAL ARCTIC RESEARCH LABORATORY IN ALASKA.

(In: Treshnikov, A.F., ed. Problems of the Arctic and the Antarctic, v. 40. Jerusalem, Israel Program for Scientific Translations, 1973, p. 132-33.
3 ref. NTIS: TT72-50089.) (Translated from "Arkticheskaia Nauchno-Issledovatel'skaia laboratoriia VMF S.Sh.A. na Aliaske," Problemy Arktiki i Antarktiki, v. 40, 1972, p. 131-32.
3 ref.) [drift stations, oceanography, aerial reconnaissance]

A-242 *
Slessers, Martin A. (1970)
LIST OF TRANSLATIONS. Washington, D.C., U.S. Naval
Oceanographic Office, Supplement no. 1, 1970. 32p.
NTIS: AD-714 912. [supplement to Naval
Oceanographic Office's <u>List of Translations</u> from
1 July 1968 to 1 Nov. 1970]

A-243 Smith, Willard J. (1966) INTERNATIONAL ICE PATROL. Sperryscope, v. 17(5), 1966, p. 1-4. 5 fig. A-244
Smith, Willard J. (1968)
INTERNATIONAL ICE PATROL. Oceanology International,
v. 3(4), June 1968, p. 37. 1 fig.

A-245 Staib, Bjørn O. (1966) ARCTIC JOURNEY. Explorers Journal, v. 44(3), 1966, p. 188-99. Eattempt to cross Arctic Ocean by dog sledge, which ended at Arlis II in 1964]

A-246
Stateman, Murray J. (In press)
AIDJEX DATA BANK. Presented at Symposium on Sea
Ice Processes and Models, Seattle, Univ. of
Washington, 6-9 Sept. 1977, sponsored by ICSI and
AIDJEX.

A-247 *
Stateman, Murray J. (1977)
DATA AVAILABLE FROM AIDJEX AS OF 1 MAY 1977.
AIDJEX Bulletin, no. 36, 1977, p. 203-10. [lists data files and explains how data may be obtained]

Stateman, Murray J. (1974)
ERTS-1 IMAGERY ACQUIRED BY THE AIDJEX BANK.
AIDJEX Bulletin, no. 25, 1974, p. 29-48. 10 fig.
Eset of 628 photographs of Beaufort Sea, MarchSept. 1973; describes method of cataloging,
indexing, displaying and analyzing these to study
ice concentration and movement]

A-249 *
STATION POSITIONS, AZIMUTHS, WEATHER 1972 AIDJEX PILOT STUDY-PRELIMINARY DATA. <u>AIDJEX Bulletin</u>, no. 14, 1972, p. 63-69.

A-250
Stewart, R.W. (1965)
RECOMMENDATIONS OF THE PANEL ON CURRENTS. (In:
Oceanography from Space: Proceedings of Conference
on the Feasibility of Conducting Oceanographic
Explorations from Aircraft, Manned Orbital and
Lunar Laboratories. Held at Woods Hole, Mass.,
24-28 Aug. 1964, April 1965, p. 19-20.) [surface,
sea level, mapping, communication, satellites]

A-251
Storrs, A.H.G.; Pullen, T.C. (1970)
S.S. MANHATTAN IN ARCTIC WATERS. Canadian
Geographical Journal, v. 80(5), 1970, p. 166-81.
Map. Edefines first-year and multiyear icel

A-252 *
Stringer, J.R. (1976)
FEDERAL ARCTIC RESEARCH: FISCAL 1975 REPORT OF
THE INTERAGENCY ARCTIC RESEARCH COORDINATING
COMMITTEE. Arctic Bulletin, v. 2(8), 1976, p. 41124.

A-253
SYMPOSIUM ON BENEFICIAL MODIFICATIONS OF THE MARINE
ENVIRONMENT, PROCEEDINGS. Washington, D.C.,
National Academy of Sciences, 1972. 116p. Ref.

A-254 *
SYMPOSIUM ON DRIFT ICE AND CLIMATE, REYKJAVIK 1969:
LECTURES AND DISCUSSION. <u>Jökull</u>, v. 19, 1969.
160p. Graphs, maps, tables. [presents an abridged version, in English, of 21 of the 30 papers given at the symposium, 27 Jan.-17 Feb. 1969]

A-255

SYMPOSIUM ON REMOTE SENSING IN THE POLAR REGIONS. Held at Easton, Md., 6-8 March 1968. Washington, D.C., Arctic Institute of North America, 1968. 70p. NTIS: AD-682 240. Esymposium was designed to foster an exchange of ideas between the users and potential users of remote sensing, and instrumentation and interpretation specialists]

A-256
SYMPOSIUM ON SEA ICE PROCESSES AND MODELS. Held
at Seattle, Univ. of Washington, 6-9 Sept. 1977,
sponsored by International Commission on Snow and
Ice (ICSI) and Arctic Ice Dynamics Joint Experiment
(AIDJEX). In press.

A-257
Thomsen, H. (1972)
MARITIM METEOROLOGI OG FYSISK OCEANOGRAFI. (In:
Denmark. Dansk Meteorologisk Institut.
Meteorologisk Institut Gennem Hundrede År, 18721972. Kobenhavn, 1972, p. 165-98.) In Danish
with English summary. [meteorological and oceanographical work in the North Atlantic since 1879,
including ice observations in Greenland waters]

A-258 *
Thorndike, Alan S.; Cheung, J.Y. (1977)
AIDJEX MEASUREMENTS OF SEA ICE MOTION 11 APRIL TO
14 MAY 1976. AIDJEX Bulletin, no. 35, 1977. 149p.

A-259
Tolstikov, Evgeni (1968)
DRIFTING OVER THE ARCTIC. Geographical Magazine,
v. 40(12), April 1968, p. 1058-63. 6 fig.
[account of Soviet drifting stations in Arctic]

A-260 *
Treshnikov, A.F.; Borisenkov, E.P.;
Volkov, N.A. et al (1973)
THE AMERICAN "ARCTIC ICE DYNAMICS JOINT EXPERIMENT"
PROJECT. (In: Treshnikov, A.F., ed. Problems
of the Arctic and Antarctic, v. 38. New Delhi,
Amerind, 1973, p. 9-18. 20 ref.
NTIS: TT72-52007.) (Also in: AIDJEX Bulletin,
no. 11, Nov. 1971, p. 11-22.) (Translated from
"Ob amerikanskom proyekte "Ob" yedinennyy
eksperiment po izucheniyu dinamiki arkticheskikh
1'dov," Problemy Arktiki i Antarktiki, v. 38,
1971, p. 14-21.)

A-261
Treshnikov, A.F., ed. (1965)
DVENADTSAT' PODVIGOV (Twelve exploits).
Leningrad, Izdatelstvo Gidrometeorologicheskoe,
1965. 321p. Ref. In Russian. [Soviet drifting station accounts from 1937]

A-262
Treshnikov, A.F. (1967)
IZUCHENIE SOVETSKOĬ ARKTIKI (Study of Soviet
Arctic). (<u>In</u>: Fedorov, E.K., ed. <u>Meteorologiia</u>
<u>i Gidrologiia za 50 Let Sovetskoi Vlasti, Sbornik</u>
<u>Statei</u>. Leningrad, Gidrometeoizdat, 1967, p. 173186. Photo.) In Russian. Ehistory of Soviet
research on the Arctic since 1918 in the fields
of hydrography, meteorology, hydrology, and
oceanography]

A-263 *
Treshnikov, A.F. (1966)
NAUCHNE ISSLEDOVANIIA V ARKTIKE I ANTARKTIKE V
1965 G. (Scientific investigations in the Arctic and Antarctic in 1965). Problemy Arktiki i
Antarktiki, v. 24, 1966, p. 5-10. In Russian.

A-264
Treshnikov, A.F. (1972)
OCEANOLOGICAL INVESTIGATIONS IN THE ARCTIC AND
ANTARCTIC DURING THE SOVIET REGIME. Oceanology,
v. 11(5), May 1972, p. 684-89. (Translated from
Okeanologiya, v. 11(5), 1972.)

A-265 *
Treshnikov, A.F., ed. (1970)
PROBLEMS OF THE ARCTIC AND ANTARCTIC, V. 29-32.
Jerusalem, Israel Program for Scientific Translations, 1970. 536p. NTIS: TT70-50017.
(Translated from Problemy Arktiki i Antarktiki, v. 29-32, 1968-69.) [arctic climate, sea ice, ice navigation, polar regions]

A-266 *
Treshnikov, A.F., ed. (1973)
PROBLEMS OF THE ARCTIC AND ANTARCTIC, V. 33-35.
Jerusalem, Israel Program for Scientific Translations, 1973. 403p. NTIS: TT72-50006.
(Translated from Problemy Arktiki i Antarktiki, v. 33-35, 1970.)

A-267 *
Treshnikov, A.F., ed. (1973)
PROBLEMS OF THE ARCTIC AND ANTARCTIC, V. 36-37.
New Delhi, Amerind, 1973. 327p. Fig., tables, ref. NTIS: TT72-52006. (Translated from Problemy Arktiki i Antarktiki, v. 36-37, 1970.)

A-268 *
Treshnikov, A.F., ed. (1973)
PROBLEMS OF THE ARCTIC AND ANTARCTIC, V. 38.
New Delhi, Amerind, 1973. 187p. NTIS: TT72-52007.
(Translated from Problemy Arktiki i Antarktiki, v. 38, 1971.) [climate, sea ice, meteorology]

A-269 *
Treshnikov, A.F., ed. (1973)
PROBLEMS OF THE ARCTIC AND ANTARCTIC, V. 40.
Jerusalem, Israel Program for Scientific
Translations, 1973. 447p. NTIS: TT72-50089.
(Translated from Problemy Arktiki i Antarktiki, v. 40, 1972.)

A-270 *
Treshnikov, A.F., ed. (1975)
PROBLEMS OF THE ARCTIC AND ANTARCTIC, V. 41.
New Delhi, Amerind, 1975. 152p. Fig., tables, ref. NTIS: TT74-52009. (Translated from Problemy Arktiki i Antarktiki, v. 41, 1973.)

A-271 *
Treshnikov, A.F., ed. (1976)
PROBLEMS OF THE ARCTIC AND ANTARCTIC, V. 42.
New Delhi, Amerind, 1976. 138p. NTIS: TT75-52018
and PB-261 149T. (Translated from Problemy
Arktiki i Antarktiki, v. 42, 1973.)

A-272
Treshnikov, A.F. (1976)
RECENT SOVIET RESEARCH IN THE ARCTIC. Alaska.
Univ. Institute of Marine Science. Occasional
Publication no. 4, 1976, p. 55-59. 1 ref.
[ice breaking, meteorology]

A-273
Treshnikov, A.F. (1972)
SOVETSKIYE ISSLEDOVANIYA V ARKTIKE (Soviet investigations in the Arctic). Akademiya Nauk SSSR.
Izvestiya. Seriya Geograficheskaya, no. 3,
May/June 1972, p. 26-37. In Russian. Chistory of Soviet investigations in the Arctic, which began on July 2, 1918]

A-274
Treshnikov, A.F. (1965)
SOVIET RESEARCH IN THE ARCTIC. WMO Bulletin,
v. 14(1), 1965, p. 15-18. [summary of meteorological and oceanographical work in recent years, including observations from drifting stations and studies of ice cover and ice movement]

A-275
Trowbridge, R. (1976)
THE ARCTIC ICE DYNAMICS JOINT EXPERIMENT (AIDJEX).
Naval Research Reviews, v. 29(5), 1976, p. 8-17.
Idescribes development and aims of experiment

A-276
Tsurikov, V.L. (1966)
K VOPROSU O MEZHDUNARODNOY LEDOVOY NOMENKLATURE
(On an international ice nomenclature).
Okeanologiya, v. 6(2), 1966, p. 372-78. In Russian.
Ediscussion of Canadian proposals to amend WMO sea ice nomenclature]

A-277
Tsurikov, V.L. (1971)
MORSKIYE L'DY (Sea ice). Itogi Nauki. Geofizika.
Okeanologiya, no. 1, 1971, p. 89-107. 104 ref.
In Russian. [methods of observation of sea ice, its seasonal distribution and its properties]

A-278
Tsurikov, V.L. (1969)
SCIENTIFIC CONFERENCE ON SEA ICE. Oceanology,
v. 8(6), Sept. 1969, p. 859-62. (Translated from Okeanologiya, v. 8(6), 1968.)

A-279
Uda, M., ed. (1971)
OCEAN WORLD: PROCEEDINGS OF THE ASSEMBLY. Joint
Oceanographic Assembly, IAPSO, IABO, CMG, SCOR.
Held 13-25 Sept. 1970, Tokyo, Japan. Tokyo, Japan
Society for the Promotion of Science, Dec. 1971.
562p. Lice formation, pack ice]

A-280 * Underwood, Dorothy (1975)
NAVAL ARCTIC RESEARCH LABORATORY. Arctic Bulletin, v. 1(5), 1975, p. 197-199. Ref.

A-281 U.S. Coast Guard (1967) INTERNATIONAL ICE PATROL, 1966. Marine Observer, v. 37(216), April 1967, p. 71-74. A-316
Wells, R.D. (1966)
SURVEYING THE EURASIAN ARCTIC. U.S. Naval
Institute. Proceedings, v. 92(10), Oct. 1966,
p. 79-85. 4 fig.

A-317
Wilimovsky, N.J.; Wolfe, J.N., ed. (1966)
ENVIRONMENT OF THE CAPE THOMPSON REGION, ALASKA.
U.S. Committee on Environmental Studies for Project
Chariot. Oak Ridge, Tennessee, U.S. Atomic Energy
Commission, Division of Technical Information,
1966. 1250p. [bioenvironment, engineering
geology, patterned ground, drill core analysis,
slope processes, frost heave, soil classification,
sea ice, oceanography, radioactivity]

A-318 *
Williams, G.P. (1972)
SUMMARY OF CURRENT RESEARCH ON SNOW AND ICE IN
CANADA. Canada. National Research Council.
Associate Committee on Geotechnical Research.
Technical Memorandum no. 106, 1972. 30p.

A-319 *
Wittmann, Walter I. (1972)
NAVOCEANO FIELD PARTICIPATION. AIDJEX Bulletin,
no. 14, 1972, p. 22-23.

A-320
WMO ISNOMENKLATUR. DANSK UDGAVE (The WMO sea ice nomenclature. Danish edition). Dansk Meteorologisk Institut. Meddelelser, no. 22, 1969. 29p. NTIS: N71-22544. In Danish with English summary.

A-321
World Meteorological Organization (1967)
REPORT OF THE FIRST SESSION OF THE WORKING GROUP
ON SEA ICE OF THE COMMISSION FOR MARITIME
METEOROLOGY. Geneva, World Meteorological
Organization, 1967. 62p. [proposals for ice
nomenclature, symbols, and codes, made at meeting,
18-23 Sept. 1967, Geneva]

A-322
World Meteorological Organization (1967)
WMO-SCAR-ICDM SYMPOSIUM ON POLAR METEOROLOGY.
World Meteorological Organization, 1967.

A-323*
World Meteorological Organization (1970)
WMO SEA ICE NOMENCLATURE. World Meteorological
Organization. Technical Publication no. 145, 1970.
152p.

A-324*
Yakovlev, G.N., ed. (1973)
STUDIES IN ICE PHYSICS AND ICE ENGINEERING, v. 300.
Jerusalem, Israel Program for Scientific Translations, 1973. 192p. NTIS: TT72-50005.
(Translated from Arkticheskii i Antarkticheskii Nauchno-Issledovatel'skii Institut. Trudy, v. 300, 1971.) Cice physics, ice navigation, ice reporting, ice forecasting, ice cover thickness, ice cover strength, snow cover effect]

A-325
Zavatti, Silvio (1966)
LA NOMENCLATURA ITALIANA PER I GHIACCI DI MARE.

Il Polo, v. 12(1-4), Jan.-Dec. 1966, p. 1-5. In
Italian, English and German.

See also: B-12, B-464
D-40, D-46, D-120, D-152
E-1, E-62, E-102, E-210
H-1, H-45, H-66, H-76, H-80, H-86, H-159
I-7, I-12, I-19, I-22, I-115, I-116, I-183, I-275,

B. MICROSCALE ICE CHARACTERISTICS

B-1 *
Addison, J.R. (1969)
ELECTRICAL PROPERTIES OF SALINE ICE. <u>Journal of Applied Physics</u>, v. 40(8), 1969, p. 3105-14.
NTIS: AD-704 269. [study of complex dielectric permittivity of artificial sea ice as a function of frequency, temperature and salinity]

B-2 Addison, J.R. (1967) ELECTRICAL PROPERTIES OF SALINE ICE. Montreal, McGill Univ., 1967. Ph.D. thesis.

B-3*
Addison, J.R.; Pounder, Elton R. (1967)
THE ELECTRICAL PROPERTIES OF SALINE ICE. (In:
Oura, Hirobumi, ed. Physics of Snow and Ice:
Proceedings of the International Conference on Low
Temperature Science, v. 1, part 1. Sapporo,
Institute of Low Temperature Science, Hokkaido
Univ., 1967, p. 649-60. NTIS: AD-704 268.)
Imeasurements of dielectric constant and resistivity of laboratory-grown saline ice from 20 Hz
to 10 Khz and various salinities]

B-4
Addison, J.R. (1975)
ELECTRICAL PROPERTIES OF SALINE ICE AT 1 KHZ, DOWN
TO -150 C. <u>Journal of Applied Physics</u>, v. 46,
1975, p. 513-22.

B-5
Addison, J.R. (1970)
ELECTRICAL RELAXATION IN SALINE ICE. Journal of
Applied Physics, v. 41(1), 1970, p. 54-63.
NTIS: AD-705 788. [frequency dispersion of
dielectric coefficient used to determine spectrum
of relaxation times which is interpreted in terms
of properties of ice and brine]

B-6*
Addison, J.R. (1977)
IMPURITY CONCENTRATIONS IN SEA ICE. Journal of Glaciology, v. 18(78), 1977, p. 117-27. 26 ref.
In English with French and German summaries.
[impurities, ice composition, ion density (concentration)]

B-7
Addison, J.R.; Stalinski, P.; Pounder, Elton R.
(1974)
STUDIES ON THE ELECTRICAL PROPERTIES OF SALINE
ICE: FINAL REPORT. Montreal, McGill Univ.
Macdonald Physics Laboratory, Ice Research Project,
1974. 69p. 47 ref. NTIS: AD-780 463/6.
[presents results of measurements of electrical
properties at 1 Khz at temperatures down to -150°C
and at UHF and microwave frequencies]

B-8
Afanas'ev, V.P. (1971)
DIMENSIONAL FACTOR AND ITS INFLUENCE UPON
DETERMINATION OF THE COMPRESSIVE STRENGTH OF ICE.
Hydrotechnical Construction, no. 11, 1971, p. 104649. 8 ref. (Translated from Gidrotekhnicheskoe
Stroitel'stvo, Nov. 1970.) [compressive strength,
tests, laboratory techniques]

B-9 *
Allan, A.J.; Bilham, R.G.; Goodman, D.J. (1975)
WIRE STRAINMETERS ON ICE. Nature, v. 255(5503),
May 1975, p. 45-46. [creep processes, wire
strainmeter, glaciers, ice forces, measuring
instruments]

B-10 *
Acta, Masaaki; Tabata, Tadashi; Ishikawa, M.
(1976)
HOKKYOKU-KEN KAIHYŌ CHŌSA, 2: ASSHUKU KYŌDO,
ŌRYOKU KANWA NO SOKUTEĪ (Arctic sea ice research,
Part 2: Measurement of compressive strength and
relaxation of stress). Teion Kagaku, Series A,
no. 34, 1976, p. 209-20. 6 ref. In Japanese with
English summary. Lice cover strength, compressive
strength, relaxation (mechanics), temperature
effects]

B-11
Appel', I.L.; Gudkovich, Z.M.; Frolov, I.E. (1976)
O SILAKH SZHATIIA I VNUTRENNEGO SOPROTIVLENIIA V
LEDIANOM POKROVE PRI NAZHIMNOM DREIFE
(Compression strength and internal resistance in ice cover during pressure drift). Arkticheskii
i Antarkticheskii Nauchno-Issledovatel'skii
Institut. Trudy, v. 320, 1976, p. 153-60. 12 ref.
In Russian. [ice cover strength, compressive strength, ice deformation, drift, rheology]

B-12
ARCTIC BASIN. Washington, D.C., Arctic Institute of North America, revised edition, 1969. 337p.
Ref. [ice physics, sea ice, permafrost distribution, permafrost structure, cold weather construction]

B-13
Arikainen, A.I. (1976)
SOLENOST' I TEPLOVOE SOSTOIANIE BERINGOVOMORSKIKH
VOD KAK POKAZATELI STEPENI RAZVITIIA CHUKOTSKOI
ZAPRIPAINOI PROGALINY V IIUNE (Salinity and
thermal state of Bering Sea water as indicators
of the extent of ice-free beaches in the Chukchi
Sea in June). Problemy Arktiki i Antarktiki,
v. 48, 1976, p. 64-69. 16 ref. In Russian.
[polynyas, sea ice distribution, ice forecasting,
water temperature, sea water, salinity]

B-14
Ashton, George D. (1974)
HYDRAULIC ROUGHNESS OF ICE COVERS. American
Society of Civil Engineers. Proceedings. Journal
of the Hydraulics Division, v. 100(HY2), Feb. 1974,
p. 321-23. 2 ref. [ice water interface, heat
transfer, ice bottom surface, ice structure,
floating ice, ice friction]

B-15 *

Assur, Andrew (1967)
FLEXURAL AND OTHER PROPERTIES OF SEA ICE SHEETS.
(In: Oura, Hirobumi, ed. Physics of Snow and Ice: Proceedings of the International Conference on Low Temperature Science, v. 1, Part 1. Sapporo, Institute of Low Temperature Science, 1967, p. 557-67. 5 ref.) Ioutlines mathematical treatment of composite properties of sea ice to permit computer or nomogram methods of predicting properties to be developed]

B-16 *

Assur, Andrew (1972)
ICE ENGINEERING IN THE AMERICAN EXPERIENCE. (In:
I.A.H.R. Symposium on Ice and Its Action on
Hydraulic Structures, 2nd, Proceedings, v. 1.
Held in Leningrad 26-29 Sept. 1972. Leningrad,
International Assn. for Hydraulic Research, 1972,
p. 81-82.) [brief outline of current studies on
floating ice (fresh and sea)]

B-17 *

Assur, Andrew (1976)
SEA ICE ENGINEERING. (In: International
Conference on Port and Ocean Engineering under
Arctic Conditions, 3rd, Proceedings. Held 11-15
Aug. 1975, Fairbanks, Alaska. Institute of Marine
Science, Univ. of Alaska, 1976, p. 231-34.)
Evertical and horizontal forces, icebreaking ships,
pressure ridges, ice erosion and scouring,
icebergs, ice islands, modeling]

B-18

Beliakov, L.N. (1974)
GIDROMEKHANICHESKIYE OSOBENNOSTI PODLEDNOGO SLOYA
(PO EKSPERIMENTAL'NYM DANNYM) (Hydromechanical features of the sub-ice layer (from experimental data)). Problemy Arktiki i Antarktiki, v. 43-44, 1974, p. 147-52. In Russian.

B-19
Belysheva, E.V. (1976)
SOLEVOY SOSTAV VOD V ARKTICHESKOM BASSEYNE I YEGO
VLIYANIYE NA SOLENOST' MORSKOGO L'DA (Salt
content of water in the Arctic Basin and its
influence on salinity of sea ice). Arkticheskii
i Antarkticheskii Nauchno-Issledovatel'skii
Institut. Trudy, v. 331, 1976, p. 157-65. 5 ref.
In Russian. [ice salinity, ice formation, ion
density (concentration)]

B-20 *
Bennington, Kenneth O. (1968)
CRYSTAL AND BRINE RELATIONSHIPS IN SEA ICE. (In:
Sater, J.E., ed. Arctic Drifting Stations: A
Report on Activities Supported by the Office of
Naval Research. Proceedings of a symposium held
12-15 April 1966 in Warrenton, Va. Washington,
D.C., Arctic Institute of North America, 1968,
p. 181-87. 11 ref. NTIS: AD-685 573.) (Also
Washington. Univ. Dept. of Atmospheric Sciences.
Contribution no. 142 and its Technical Report
no. 39, 1969.)

B-21 *
Bennington, Kenneth O. (1967)
DESALINATION FEATURES IN NATURAL SEA ICE. Journal of Glaciology, v. 6(48), 1967, p. 845-57.
NTIS: AD-663 611. (Also Washington. Univ. Dept. of Atmospheric Sciences. Technical Report no. 30 and its Contribution no. 146, 1967.)

B-22 *
Berger, R.H.; Marshall, S.J.; Munis, R.H. et al (1975)
HOLOGRAPHIC TECHNIQUE FOR MEASUREMENTS OF STRAIN.
CRREL Special Report no. 227, 1975. 325p.
NTIS: AD-A011 247.

B-23
Bernard, R. (1965)
PENETRATION STUDIES OF ICE WITH APPLICATION TO
ARCTIC AND SUBARCTIC WARFARE. Stanford Research
Institute. Report, Nov. 1965. 41p. 9 ref.
NTIS: AD-630 122. [floating ice, ice cover thickness, ice temperature]

B-24
Biewer, F.N.; Grinius, V.G.; Hammett, D.S. (1973)
ICE MODEL TESTING. (In: Offshore Technology
Conference, 5th, Papers, v. 1. Held in Houston,
Texas, 30 April-2 May 1973, p. 1/757-62. 8 ref.
OTC Paper no. 1812.) [ice models, sea ice, ice mechanics, ice elasticity]

B-25
Biggs, Albert W. (1975)
VOLUME SCATTERING FROM ICE AND WATER IN INHOMOGENEOUS TERRAIN. (In: AGARD Conference Proceedings, no. 144. Neuilly sur Seine, North Atlantic Treaty Organization, Advisory Group for Aerospace Research and Development, 1975, p. 16-1 to 16-13.)

B-26
Biggs, Albert W. (1970)
VOLUME SCATTERING FROM SEA ICE AND GLACIER SNOW.
Kansas. Univ. Technical Report no. 137-2, 1970.
46p. NTIS: AD-A021 393. Ephysical properties of sea ice and dielectric properties of glacier snow described in terms of dielectric mixtures and the relaxation spectra of water at microwave frequencies]

B-27
Blinov, L.K. (1968)
SALT CONTENT OF SEAWATER AND ICE. U.S. Naval
Oceanographic Office. Translation no. 370, 1968.
66p. (Also Marine Hydrochemistry. Hanover, N.H.,
CRREL, 1970. NTIS: AD-711 925.) (Translated
from Gosudarstvennyi Okeanograficheskii Institut.
Trudy, v. 83, 1965, p. 5-55.) [discusses the salt
composition of ocean waters, salinity in sea ice
in relation to processes of phase transitions;
formation of ice from sea water as a complex
solution]

B-28
Bogorodskii, V.V.; Smirnov, G.E.; Smirnov, S.A.
(1975)
ACOUSTICAL PROPERTIES OF SEA ICE IN ULTRASONIC
FREQUENCY RANGE. (In: Ocean '74: IEEE International Conference on Engineering in the Ocean
Environment, Record, v. 1. Held 21-23 Aug. 1974,
in Halifax, Nova Scotia. New York, Institute of
Electrical and Electronic Engineers, 1975, p. 12124. 5 ref.) [ice acoustics, sea ice, ultrasonic
tests, elastic waves, absorption]

B-29
Bogorodskii, V.V.; Gavrilo, V.P.; Gusev, A.V.
(1974)
AKUSTICHESKI EFFEKTY PRI TRENII L'DA (Acoustic effects of ice friction). Arkticheskii i Antarkticheskii Nauchno-Issledovatel'skii Institut.
Trudy, v. 324, 1974, p. 97-103. 12 ref. In Russian. [sea ice, drift, ice floes, ice friction, ice breakup, noise (sound), acoustic measuring instruments]

B-30
Bogorodskii, V.V.; Gusev, A.V. (1968)
AMBIENT NOISE UNDER ICE. REVIEW. Akusticheskii
Zhurnal, v. 14(2), April-June 1968, p. 153-62.

9 fig., 16 ref. In Russian.

B-31 *
Bogorodskii, V.V.; Smirnov, G.E.; Smirnov, S.A.
(1976)
ATTENUATION AND SCATTERING OF SOUND WAVES BY SEA
ICE. CRREL Translation no. 539, Aug. 1976, p. 12632. 4 ref. NTIS: AD-A030 818.

B-32
Bogorodskii, V.V.; Gusev, A.V. (1973)
ATTENUATION OF SOUND IN ICE IN THE FREQUENCY RANGE 200-1100 KHZ. Soviet Physics. Acoustics, v. 19(2), Sept.-Oct. 1973, p. 97-100. (Translated from Akusticheskii Zhurnal, 1973.)

B-33
Bogorodskii, V.V.; Tripol'nikov, V.P. (1974)
O KONTRASTE ELEKTROMAGNITNYKH KHARAKTERISTIK NA
GRANITSE MORSKOY LED-VODA (Contrast of electromagnetic characteristics of the sea-ice-water
boundary). Zhurnal Tekhnicheskoy Fiziki, v. 44(4),
1974, p. 835-38. In Russian. [observations on
pack ice and one-year ice]

B-34
Bogorodskii, V.V.; Khokhlov, G.P. (1969)
ELEKTRICHESKIE KHARAKTERISTIKI DREIFUIUSHCHEGO
ARKTICHESKOGO L'DA V DIAPAZONE CHASTOT 100 GTS1 MGTS. (Electrical properties of drifting
arctic ice in the frequency range of 100-1 MHz).
Akademiya Nauk SSSR. Doklady. Seriya Matematika,
Fizika, v. 189(1/6), 1969, p. 1230-32. Ref.
In Russian.

B-35
Bogorodskii, V.V.; Tripol'nikov, V.P. (1973)
ELEKTORMAGNITNYYE KHARAKTERISTIKI MORSKOGO L'DA
V DIAPAZONE 30-400 MGTS (Electromagnetic characteristics of sea ice in the 30-400 MHz range).
Akademiya Nauk SSSR. Doklady. Seriya Matematika,
Fizika, v. 213(1/3), 1973, p. 577-79. In Russian.

B-36
Bogorodskii, V.V.; Gaitskhoki, B.Ia.; Tripolnikov, V.I. (1973)
ELECTROMAGNETIC AND OPTIC CHARACTERISTICS OF SEA
ICE. (In: Orvig, Svenn, ed. Energy Fluxes over Polar Surfaces. Proceedings of the IAMAP/IAPSO/
SCAR/WMO symposium held in Moscow, 3-5 Aug. 1971.
Geneva, World Meteorological Organization, 1973, p. 281-99.) [discusses remote methods of measuring thickness of drifting sea ice]

B-37*
Bogorodskii, V.V.; Koslov, A.I.; Tuchkov, L.T.
(1976)
EMISSIVITY OF ICE, TERRESTRIAL, AND SEA SURFACES
MODELED BY STRATIFIED HETEROGENEOUS STRUCTURES.
CRREL Translation no. 539, Aug. 1976, p. 29-35.
14 ref. NTIS: AD-AO30 818. (Translated from
"Izluchatel'naia sposobnost' ledianykh, zemnykh i
morskikh poverkhnostei, modeliruemykh sloistoneodnorodnymi strukturami," Arkticheskii i
Antarkticheskii Nauchno-Issledovatel'skii Institut.
Trudy, v. 326, 1975, p. 32-38.)

B-38
Bogorodskii, V.V.; Gavrilo, V.P. (1974)
FIZICHESKIE METODY ISSLEDOVANIIA NAPRIAZHENNOGO
SOSTOIANIIA LEDIANOGO POKROVA (Physical methods of studying stresses in pack ice). Arkticheskii i Antarkticheskii Nauchno-Issledovatel'skii Institut.
Trudy, v. 316, 1974, p. 59-69. 26 ref. In Russian.

B-39
Bogorodskii, V.V.; Khokhlov, G.P. (1971)
INTERLAYER POLARIZATION IN ICE WITH NaCl INCLUSIONS.
Arkticheskii i Antarkticheskii NauchnoIssledovatel'skii Institut. Transactions, v. 295,
1971, p. 88-91. 5 ref. NTIS: TT70-50158.
(Translated from "Mezhdusloinaia poliarizatsiia vo
1'du soderzhaschem vkliucheniia NaCl," Arkticheskii
i Antarkticheskii Nauchno-Issledovatel'skii
Institut. Trudy, v. 295, 1970, p. 103-07.)

B-40
Bogorodskii, V.V.; Khokhlov, G.P. (1974)
INTERPRETATSIIA EKSPERIMENTAL'NYKH DANNYKH PRI
IZMERENII NEODNORODNYKH OBRAZTSOV MORSKOGO L'DA
V SANTIMETROVOM DIAPAZONE (Experimental data
interpretation in measuring inhomogeneous samples
of sea ice in the microwave range). Arkticheskii
i Antarkticheskii Nauchno-Issledovatel'skii
Institut. Trudy, v. 324, 1974, p. 28-32. In
Russian.

B-41
Bogorodskii, V.V.; Galkin, E.I. (1966)
INVESTIGATION OF THE INTERNAL FRICTION OF ICE SLABS
WITH A LAYER OF SNOW DURING FLEXURAL VIBRATIONS.
Soviet Physics. Acoustics, v. 12(4), 1967, p. 360-63. (Translated from "Issledovaniye vnutrennego tremya plastin 1'da so sloyem pri izgibnykh kolebaniyakh," Akusticheskii Zhurnal, v. 12(4), 1966, p. 411-15.) Linvestigations on slabs frozen in a tank of water in the laboratoryl

B-42
Bogorodskii, V.V.; Khokhlov, G.P. (1974)
ISSLEDOVANIE ELEKTRICHESKIKH SVOISTV MORSKOGO L'DA
SETCHATYMI KONDENSATORAMI (Grid capacitors for
studying electrical properties of sea ice).
Arkticheskii i Antarkticheskii NauchnoIssledovatel'skii Institut. Trudy, v. 324, 1974,
p. 46-49. 6 ref. In Russian.

B-43
Bogorodskii, V.V.; Khokhlov, G.P. (1971)
MEASUREMENTS OF THE PERMITTIVITY AND CONDUCTIVITY
OF SEA ICE WITHOUT CONTACT ELECTRODES.
Arkticheskii i Antarkticheskii NauchnoIssledovatel'skii Institut. Transactions, v. 295,
1971, p. 71-75. 4 ref. NTIS: TT70-50158.
(Translated from "Analiz beskontaktnogo metoda
izmereniia dielektricheskoi pronitsaemosti i
provodimosti morskogo l'da," Arkticheskii i
Antarkticheskii Nauchno-Issledovatel'skii Institut.
Trudy, v. 295, 1970, p. 83-88.)

B-44

Bogorodskii, V.V.; Gavrilo, V.P.; Gusev, A.V. (1971)

NONLINEAR EFFECTS ACCOMPANYING ICE BREAKING IN A LIQUID. Arkticheskii i Antarkticheskii Nauchno-Issledovatel'skii Institut. Transactions, v. 295, 1971, p. 133-38. 6 ref. NTIS: TT70-50158. (Translated from "O nelineinykh effektakh pri razrushenii l'da v zhidkosti," Arkticheskii i Antarkticheskii Nauchno-Issledovatel'skii Institut.

Trudy, v. 295, 1970, p. 159-65.)

B-45 *

Bogorodskii, V.V. (1976)
PHYSICAL METHODS OF STUDYING ICE AND SNOW. CRREL
Translation no. 539, Aug. 1976. 248p. Ref.
NTIS: AD-A030 818. (Translated from "Fizicheskie
metody issledovaniia 1'da i snega," Arkticheskii i
Antarkticheskii Nauchno-Issledovatel'skii Institut.
Trudy, v. 326, 1975. 228p.) [proceedings of a
scientific symposium which was held in Leningrad
on 1-5 Oct. 1973]

B-46
Bogorodskii, V.V. (1971)

THE PHYSICS OF ICE. Jerusalem, Israel Program for Scientific Translations, 1971. 157p.

NTIS: TT70-50158. (Translated from Arkticheskii i Antarkticheskii Nauchno-Issledovatel'skii Institut. Trudy, v. 295, 1970.) [ice physics, glacier ice, sea ice, ice crystals]

B-47
Bogorodskii, V.V.; Smirnov, G.E.; Smirnov, S.A.
(1975)
POGLOSHCHENIE I RASSEIANIE ZVUKOVYKH VOLN MORSKIM
L'DOM (Absorption and scattering of acoustic
waves in sea ice). Arkticheskii i Antarkticheskii
Nauchno-Issledovatel'skii Institut. Trudy, v. 326,
1975, p. 128-34. 4 ref. In Russian.

B-48 *
Bogorodskii, V.V.; Gavrilo, V.P.; Gusev, A.V.
et al (1972)
STRESSED ICE COVER STATE DUE TO THERMAL WAVE AND
RELATED UNDERWATER NOISE IN THE OCEAN. (In:
I.A.H.R. Symposium on Ice and Its Action on
Hydraulic Structures, 2nd, Proceedings, v. 2.
Held in Leningrad 26-29 Sept. 1972. Leningrad,
International Assn. for Hydraulic Research, 1972,
p. 28-33.) [physical-statistical relationships
of underwater noise, recorded under ice, with
variations of air temperature and surface wind
speeds; underwater noise being caused by thermal
cracks]

B-49
Bogorodskii, V.V.; Khokhlov, G.P. (1971)
EFFECT OF SOME SALT COMPONENTS AND THEIR
COMPOSITION ON THE ELECTRICAL PROPERTIES OF ICE.
Arkticheskii i Antarkticheskii NauchnoIssledovatel'skii Institut. Transactions, v. 295,
1971, p. 76-81. 3 ref. NTIS: TT70-50158.
(Translated from "Vliianie nekotorykh solevykh
komponent i ikh sostava na elektricheskie svoistva
l'da," Arkticheskii i Antarkticheskii NauchnoIssledovatel'skii Institut. Trudy, v. 295, 1970,
p. 89-95.) [ice composition, ice physics, ice
electrical properties]

B-50
Bondarev, E.A.; Kolmogorov, A.V. (1974)
DINAMIKA LEDIANYKH MASS (Ice dynamics). (In:
Fizika L'da i Ledotekhnika (Ice physics and ice
engineering). Yakutsk, 1974, p. 60-86. 17 ref.)
In Russian. [ice structure, impurities, ice
strength, polycrystalline ice, ice creep, ice
mechanics, viscoelasticity, deformation, ultrasonic
tests, models]

B-51
Bourkland, Martin T. (1968)
OCEANOGRAPHIC CRUISE SUMMARY, WESTERN GREENLAND
SEA, AUG.-SEPT. 1965. U.S. Naval Oceanographic
Office. Informal Report no. 10, March 1968. 18p.
NTIS: AD-671 058.

B-52
Bradley, D.L.; Colvin, G.M. (1972)
ACOUSTIC MEASUREMENTS IN THE WEST GREENLAND SEA.
U.S. Naval Ordnance Laboratory. Technical Report
NOLTR-72-134, June 1972. 17p. NTIS: AD-746 839.
Lice acoustics, underwater acoustics, acoustic measuring equipment]

B-53
Bradley, D.L.; Colvin, G.M. (1973)
LONG RANGE ACOUSTIC TRANSMISSION LOSS IN THE
MARGINAL ICE ZONE OF ICELAND. U.S. Naval
Ordnance Laboratory. Technical Report
NOLTR-72-217, April 1973. 33p. NTIS: AD-763 662.
[Sound transmission, ice acoustics, acoustic measurement]

B-54
Bradley, D.L.; Colvin, G.M. (1972)
LONG RANGE ACOUSTIC TRANSMISSION LOSS IN THE
NORTHERN DENMARK STRAIT. U.S. Naval Ordnance
Laboratory. Technical Report NOLTR-72-178, 1972.
24p. NTIS: AD-754 394.

B-56
Brown, J.R.; Milne, A.R. (1967)
REVERBERATION UNDER ARCTIC SEA-ICE. Acoustical
Society of America. Journal, v. 42(1), 1967,
p. 78-82. Fig., 8 ref. Imeasurements of backscattering strength and correlation with surface
roughness]

B-57
Brown, J.R.; Brown, D.W. (1966)
REVERBERATION UNDER ARCTIC SEA-ICE. Acoustical
Society of America. Journal, v. 40(2), 1966,
p. 399-404. 8 fig., 7 ref. [strong dependence of under-ice back-scattering on surface roughness]

B-58 *
Buck, Beaumont M. (1965)
ICE DRILLING IN FLETCHER'S ICE ISLAND (T-3) WITH A PORTABLE MECHANICAL DRILL. Arctic, v. 18(1), 1965, p. 51-54. [operational details using Houston Model V-100 drill in "pressure mode"; temperature and chlorinity measurements on ice]

B-59
Byrd, Robert C. (1971)
DIELECTRIC PROPERTIES OF SEA ICE IN THE FREQUENCY
RANGE FROM 26GHZ TO 40GHZ. (In: Alaska. Univ.
Institute of Arctic Environmental Engineering.
Report no. 7203, 1971. 88p. 15 ref. M.S. thesis.
NTIS: AD-736 593.) Lice dielectrics, temperature
effects, salinity, electromagnetic prospecting,
radar echoes, ice surface, topographic features]

B-60
Campbell, Kerry J.; Orange, Arnold S. (1974)
ELECTRICAL ANISOTROPY OF SEA ICE IN THE HORIZONTAL
PLANE. Journal of Geophysical Research, v. 79(33),
Nov. 1974, p. 5059-63. 7 ref. [electrical
properties of sea ice]

B-61
Chapman, R.P.; Scott, H.D. (1966)
BACKSCATTERING STRENGTHS OF SEA ICE. Acoustical
Society of America. Journal, v. 39(6), 1966,
p. 1191-93. 5 ref. [measurements for "point"
sources of sound in sea-water scattered back from
smooth young ice and heavily rafted winter ice]

B-62
Cherepanov, N.V. (1973)
CLASSIFICATION OF THE CRYSTALLINE STRUCTURE OF
ARCTIC ICE. (In: Treshnikov, A.F., ed. Problems
of the Arctic and Antarctic, v. 40. Jerusalem,
Israel Program for Scientific Translations, 1973,
p. 75-80. Map. NTIS: TT72-50089.) (Translated from "Sistemalizatsiya kristallicheskikh
struktur 1'dov v Arktiki," Problemy Arktiki i
Antarktiki, v. 40, 1972, p. 78-83.)

B-63 *
Cherepanov, N.V. (1975)

MAIN RESULTS OF AN INVESTIGATION OF THE CRYSTAL STRUCTURE OF SEA ICE. (In: Treshnikov, A.F., ed. Problems of the Arctic and Antarctic, v. 41. New Delhi, Amerind, 1975, p. 55-68. 6 fig., ref. NTIS: TT74-52009.) (Translated from "Osnovnyye rezul'taty issledovaniya kristallicheskoy struktury morskikh 1'dov," Problemy Arktiki i Antarktiki, v. 41, p. 43-54.)

B-64 *
Cherepanov, N.V. (1970)
ROLE OF THE THERMAL REGIME OF A WATER BODY IN THE FORMATION OF THE CRYSTAL STRUCTURE OF ICE. (In: Treshnikov, A.F., ed. Problems of the Arctic and Antarctic, v. 29-33. Jerusalem, Israel Program for Scientific Translations, 1970, p. 56-64.
6 ref. NTIS: TT70-50017.) (Translated from "Rol' termicheskogo rezhima vodoema v formirovanii kristallicheskoistruktury 1'da," Problemy Arktiki i Antarktiki, v. 29, 1968, p. 55-63.)

B-65 *
Cherepanov, N.V. (1973)
SPATIAL ARRANGEMENT OF SEA ICE CRYSTAL STRUCTURE.
(In: Treshnikov, A.F., ed. Problems of the Arctic and Antarctic, v. 38. New Delhi, Amerind, 1973, p. 176-81. 2 fig., 6 ref. NTIS: TT72-52007.)
(Translated from "Prostranstvennaia uporiadochennost' kristallicheskoi struktury morskikh 1'dov," Problemy Arktiki i Antarktiki, v. 38, 1971, p. 137-40.) [ice crystal structure, ice crystal optics, ice crystal size]

B-66
Cherepanov, N.V. (1966)
STRUCTURE OF SEA ICE OF GREAT THICKNESS. Canada.
Defence Research Board. Directorate of Scientific Information Services. Translation, no. T-448-R, Jan. 1966. 7p. 4 fig., 5 ref. NTIS: AD-631 236. (Translated from "Skruktura morskikh 1'dov bol'shoi tolshchiny," Arkticheskii i Antarkticheskii Nauchno-Issledovatel'skii Institut.
Trudy, v. 267, 1964, p. 13-18.) [thickness, ice island, sea ice structure]

B-67
Chikovskii, S.S. (1976)
O RASCHETE TEMPERATURY MORSKOGO L'DA NA
STANDARTNYKH GORIZONTAKH NABLIUDENII (Calculation of sea ice temperature at standard depths of observation). Arkticheskii i Antarkticheskii
Nauchno-Issledovatel'skii Institut. Trudy, v. 331,
1976, p. 185-88. 4 ref. In Russian. Cice
temperature, ice cover strength, thermal conductivity, ice salinity, air temperature, analysis (mathematics)]

B-68 *
Chikovskii, S.S. (1973)
SUPERCOOLING OF SEA WATER UNDER NATURAL AND
LABORATORY CONDITIONS. (In: Yakovlev, G.N., ed.
Studies in Ice Physics and Ice Engineering, v. 300.
Jerusalem, Israel Program for Scientific Translations, 1973, p. 121-34. 35 ref.
NTIS: TT72-50005.) (Translated from "O
percokhlazhdenii morskikh vod v prirodnykh i
laboratornykh usloviiakh," Arkticheskii i
Antarkticheskii Nauchno-Issledovatel'skii Institut.
Trudy, v. 300, 1971, p. 137-52.) [Supercooled
water, ice formation, ice growth, ocean currents,
water temperature, ice water interface]

B-69
Chugui, I.V.; Legen'kov, A.P.; Eremin, N.N.
(1975)
TEMPERATURE MEASUREMENTS FROM DRIFTING ICE ISLAND
"NORTH POLE 19." Oceanology, v. 14(4), May 1975,
p. 495-98. (Translated from Okeanologiya, v. 14(4),
1975.)

B-70
Coon, Max D.; Mohaghegh, Mohammed M. (1972)
PLASTIC ANALYSIS OF COULOMB PLATES AND ITS
APPLICATION TO THE BEARING CAPACITY OF SEA ICE.
Washington. Univ. Dept. of Atmospheric Sciences.
Scientific Report no. 12, 1972. 159p.
NTIS: AD-745 764. Ebearing capacity of floating
ice sheets was determined by application of
analysis methods]

B-72 *
Cox, G.F.N.; Weeks, Wilford F. (1975)
BRINE DRAINAGE AND INITIAL SALT ENTRAPMENT IN
SODIUM CHLORIDE ICE. CRREL Research Report
no. 345, Dec. 1975. 85p. 33 fig., 8 tables,
41 ref. NTIS: AD-A021 765.

B-73
Cox, G.F.N. (1974)
BRINE DRAINAGE IN SODIUM CHLORIDE ICE. Hanover, N.H., Dartmouth College, 1974. Ph.D. thesis.
Univ. Microfilm order no. 74-23090.

B-74 *
Cox, G.F.N.; Weeks, Wilford F. (1973)
SALINITY VARIATIONS IN SEA ICE. CRREL Research
Report no. 310, 1973. 23p. Fig., ref. (Also
in: Journal of Glaciology, v. 13(67), 1974,
p. 109-20 and AIDJEX Bulletin, no. 19, 1973,
p. 1-17.)

B-75
Cox, G.F.N. (1972)
VARIATION OF SALINITY IN THE MULTI-YEAR SEA ICE
AT THE AIDJEX 1972 CAMP. Hanover, N.H., Dartmouth
College, 1972. M.S. thesis.

B-76
Craig, H.; Hom, B. (1968)
RELATIONSHIPS OF DEUTERIUM, OXYGEN 18, AND
CHLORINITY IN THE FORMATION OF SEA ICE. American
Geophysical Union. Transactions, v. 49(1), March
1968, p. 216-17. [abstract only]

B-77
Croasdale, K.R. (1974)
CRUSHING STRENGTH OF ARCTIC ICE. (<u>In</u>: Reed,
John C.; Sater, J.E., ed. <u>The Coast and</u>
Shelf of the Beaufort Sea. Proceedings of a
symposium held in San Francisco, 7-9 Jan. 1974.
Arlington, Va., Arctic Institute of North
America, 1974, p. 377-99.)

B-78 *
Croasdale, K.R. (In press)
ICE ENGINEERING FOR OFFSHORE PETROLEUM
EXPLORATION IN CANADA. Presented at International
Conference on Port and Ocean Engineering under
Arctic Conditions, 4th, Proceedings, Memorial
Univ. of Newfoundland, 26-30 Sept. 1977. 32p.

B-79 *
Croasdale, K.R. (1970)
THE NUTCRACKER ICE STRENGTH TESTER AND ITS
OPERATION IN THE BEAUFORT SEA. (In: I.A.H.R.
Symposium on Ice and Its Action on Hydraulic
Structures, 1st, Proceedings. Held in Reykjavik,
Iceland, 7-10 Sept. 1970. International Assn. for
Hydraulic Research, 1970, Part 6.4. 10p.) In
English with French summary.

B-80
Darby, D.A. et al (1974)
AIRBORNE DUST ON THE ARCTIC PACK ICE, ITS
COMPOSITION AND FALLOUT RATE. Earth and Planetary
Science Letters, v. 24(2), 1974, p. 166-72.
21 ref. [fall-out rates show marked decrease in
atmospheric dust from area off Ellesmere Island to
sampling stations north of Point Barrow, Alaska,
1,400 km west]

B-81
Davis, H.; Munis, R.H. (1973)
EFFECT OF SALINITY ON THE OPTICAL EXTINCTION OF
SEA ICE AT 6328A. CRREL Research Report no. 308,
July 1973. 17p. NTIS: AD-763 882.

B-82*
Davis, H.; Munis, R.H. (1976)
EFFECT OF SEA ICE SALINITY ON OPTICAL EXTINCTION
AT WAVELENGTH 6328A. CRREL Translation no. 539,
Aug. 1976, p. 63-68. 2 ref. NTIS: AD-A030 818.
(Translated from "Vliianie solenosti morskogo
l'da na opticheskuiu ekstinktsiiu s dlinoi volny
6328A," Arkticheskii i Antarkticheskii NauchnoIssledovatel'skii Institut. Trudy, v. 326, 1975,
p. 66-70.)

B-83*
de Jong, J.J.A.; Stigter, C.; Steyn, B. (1976)
DESIGN AND BUILDING OF TEMPORARY ARTIFICIAL
ISLANDS IN THE BEAUFORT SEA. (In: International
Conference on Port and Ocean Engineering under
Arctic Conditions, 3rd, Proceedings, v.2. Held
11-15 Aug. 1975, Fairbanks, Alaska. Institute
of Marine Science, Univ. of Alaska, 1976, p. 75389.)

B-84
DenHartog, S.L. (1971)

SS MANHATTAN TESTS: A REVIEW OF THE ICE PROGRAM.

(In: International Conference on Port and Ocean
Engineering under Arctic Conditions, 1st, Proceedings, v. 1. Held 23-30 Aug. 1971, in Norway.

Trondheim, Technical Institute of Norway, 1971,
p. 101-11. 2 ref.) [sea ice, tensile strength,
ice breaking, ice temperature, ice salinity]

B-85 *
Dixit, Bharat; Pounder, Elton R. (1975)
SPECIFIC HEAT OF SALINE ICE. <u>Journal of</u>
Glaciology, v. 14(71), 1975, p. 459-465. Ref.
In English with French and German summaries.

B-86
Dorsey, N. Ernest (1968)
PROPERTIES OF ORDINARY WATER SUBSTANCE IN ALL ITS
PHASES: WATER-VAPOR, WATER, AND ALL THE ICES.
New York, Hafner Publishing Co., 1968. 696p.
13 fig., tables, ref. (American Chemical Society
Monograph Series no. 81.)

B-87
Dykins, J.E. (1971)
ICE ENGINEERING--MATERIAL PROPERTIES OF SALINE
ICE FOR A LIMITED RANGE OF CONDITIONS, FINAL
REPORT, JULY 1969-MAY 1970. U.S. Naval Civil
Engineering Laboratory. Technical Report,
no. R-720, April 1971. 101p. NTIS: AD-887 640.
[linear equation relating flexural strength
(rupture modulus) with brine volume developed for
temperature range -2C to -10C for normal seawater
ice]

B-88
Dykins, J.E. (1966)
ICE ENGINEERING--TENSILE AND BENDING PROPERTIES
OF SEA ICE GROWN IN A CONFINED SYSTEM. U.S. Naval
Civil Engineering Laboratory. Technical Report
no. R-415, Jan. 1966. 74p. 43 fig., 3 tables,
12 ref. NTIS: AD-626 585.

B-89
Dykins, J.E. (1970)
ICE ENGINEERING-TENSILE PROPERTIES OF SEA ICE
GROWN IN A CONFINED SYSTEM. U.S. Naval Civil
Engineering Laboratory. Technical Report
no. R-689, July 1970. 60p. Claboratory study
using axially loaded test specimens of artificially grown polycrystalline ice, frozen from
natural sea water and distilled water diluted
with natural sea water]

B-90*
Dykins, J.E. (1969)
TENSILE AND FLEXURE PROPERTIES OF SALINE ICE.
(In: Riehl, N.; Bullemer, B. et al, ed.
Proceedings of the International Symposium on
Physics of Ice. Munich, Germany, Sept. 9-14, 1968
N.Y., Plenum, 1969, p. 251-270. 18 fig., 6 ref.)

B-91*
Dykins, J.E. (1967)
TENSILE PROPERTIES OF SEA ICE GROWN IN A CONFINED SYSTEM. (In: Oura, Hirobumi, ed. Physics of Snow and Ice: Proceedings of the International Conference on Low Temperature Science, v. 1, part 1. Sapporo, Institute of Low Temperature Science, Hokkaido Univ., 1967, p. 523-37.) [test on laboratory-grown sea ice compared with natural sea ice; grain structure most important parameter]

B-92
Efimov, V.A. (1974)
K RASCHETU GLAVNYKH OSEI TENZORNYKH ELLIPSOV
VNESHNIKH NAPRIAZHENII, DEISTVUIUSHCHIKH NA
LEDIANOI POKROV (Calculating the principal axes
of stress-tensor ellipses for pack ice).
Arkticheskii i Antarkticheskii NauchnoIssledovatel'skii Institut. Trudy, v. 316, 1974,
p. 52-58. 3 ref. In Russian.

B-93*
Eide, Lars Ingolf; Martin, Seelye (1975)
THE FORMATION OF BRINE DRAINAGE FEATURES IN
YOUNG SEA ICE. <u>Journal of Glaciology</u>, v. 14(70),
1975, p. 137-154. 10 fig., ref.
NTIS: AD-A011 190. Claboratory experiments on
the growth of sea ice clearly show formation and
development of brine drainage channels]

B-94
Evans, R.J. (1972)
CORRECTION TO "CRACKS IN PERENNIAL SEA ICE DUE TO
THERMALLY INDUCED STRESS." Journal of Geophysical
Research, v. 77(9), 1972, p. 1701.

B-95*
Evans, R.J. (1971)
CRACKS IN PERENNIAL SEA ICE DUE TO THERMALLY
INDUCED STRESS. Journal of Geophysical Research,
v. 76(33), 1971, p. 8153-55. NTIS: AD-737 452.
Clowering of surface temperature below that of
the water temperature underneath a floating seaice sheet often results in thermal cracking]

B-96 *
Evans, R.J.; Parmerter, R. (1976)
GRAVITATIONAL STRESSES IN FLOATING ICE SHEETS.
AIDJEX Bulletin, no. 31, March 1976, p. 86-91.
4 fig., 3 ref.

B-97*
Evans, R.J. (1970)
NOTES ON A POSSIBLE CONSTITUTIVE LAW FOR ARCTIC
SEA ICE. <u>AIDJEX Bulletin</u>, no. 2, 1970, p. 13-17.
NTIS: AD-715 450. (Also in: Washington. Univ.
Dept. of Atmospheric Sciences. Annual report
no. 2, Dec. 1970, p. A15-A19.)

B-98*
Evans, R.J. (1975)
ON THE CONTINUUM APPROXIMATION FOR THE AIDJEX
MODEL. <u>AIDJEX Bulletin</u>, no. 28, 1975, p. 99-117.
5 fig., ref. [drift, dynamic properties,
mathematical models, viscous flow]

B-99
Evans, R.J.; Rothrock, D.A. (1975)
STRESS FIELDS IN PACK ICE. (<u>In</u>: Frankenstein,
Guenther E., ed. <u>International Symposium on Ice</u>
Problems, 3rd, Proceedings. Held 18-21 Aug. 1975,
Hanover, N.H. International Assn. of Hydraulic
Research, 1975, p. 527-39. 8 ref.)

B-100 *
Evans, R.J.; Untersteiner, Norbert (1971)
THERMAL CRACKS IN FLOATING ICE SHEETS. <u>Journal</u>
of Geophysical Research, v. 76(3), 1971, p. 694703. NTIS: AD-721 414. [quantitative aspects of
thermal cracking from a strength of materials
viewpoint]

B-101
EXPERIMENTAL INVESTIGATION OF ICE FLOE UNDER WAVE
ACTION. Pasadena, Calif., National Engineering
Science Co., Final Report, Jan. 1965. 35p.
NTIS: AD-456 969. Ethermal stresses,
polyethylene plastics, brittleness, model tests,
strain gauges, transducers, gravity]

B-102
Farrar, John; Hamilton, W.S. (1965)
NUCLEATION AND GROWTH OF ICE CRYSTALS. U.S.
Dept. of the Interior. Research and Development
Progress Report, no. 127, 1965. 51p. Lice growth
in supercooled water measured as function of
crystal orientation, temperature, flow, salt
concentration and additives; mechanism of ice
formation in sea water]

B-103
Fedotov, V.I. (1976)
STROYENIYE ODNOLETNEGO L'DA MORYA LAPTEVYKH V
VESENNYY PERIOD (Structure of one-year-old firstyear ice in the Laptev Sea in spring).
Arkticheskii i Antarkticheskii NauchnoIssledovatel'skii Institut. Trudy, v. 331, 1976,
p. 151-56. In Russian.

B-104
Feldman, H.R.; Garrison, G.R.; Pence, E.A.;
Shah, S.R. (1973)
STUDIES IN THE MARGINAL ICE ZONE OF THE CHUKCHI SEA:
ANALYSIS OF 1972 DATA. Washington. Univ. Applied
Physics Laboratory. Report no. APL-UW-7309, July
1973. 157p. NTIS: AD-767 043. [ice floes,
microstructure, sea ice, sound propagation, sound
scattering, temperature profiles]

Feldman, H.R.; Garrison, G.R.; Pence, E.A. et al (1974)
STUDIES IN THE MARGINAL ICE ZONE OF THE CHUKCHI SEA: ANALYSIS OF 1972 DATA. Washington. Univ. Applied Physics Laboratory. Report no. APL-UW-7311, March 1974. 142p. NTIS: AD-779 856. [ice floes, oceanographic data, sound propagation, sound pulses, sound scattering, sound transmission, temperature profiles, thermoclines]

B-106
Fertuck, L.; Spyker, J.W.; Husband, W.H.W. (1972)
COMPUTING SALINITY PROFILES IN ICE. Canadian
Journal of Physics, v. 50(3), 1972, p. 264-67.
Lequation obtained for calculating ice salinity
for temperature gradients up to 1.3°C/cmJ

B-107
Finke, Siegfried (1972)
UNTERSUCHUNGEN ZUM VERFORMUNGSVERHALTEN DES
MEEREISES IM ECLIPSE SOUND (BAFFIN ISLAND) UND
MESSUNGEN DES REIBUNGSKOEFFIZIENTEN STAHL-EIS
(Investigation on the deformation behavior of sea
ice in Eclipse Sound (Baffin Island) and measurements of the coefficient of friction of steel-ice).
Polarforschung, Jahrg. 42, Bd. 7, Nr. 2, 1972,
p. 75-81. In German. Cobservations on plastic
behavior of sea ice, samples being subjected to
various methods of deformation; describes measurement of friction parameter steel-ice, referring to
drilling holes]

B-108
Finkel'shtein, M.I.; Glushnev, V.G.; Petrov, A.N. et al (1970)
ANISOTROPIC ATTENUATION OF RADIO WAVES IN SEA ICE.
Akademiya Nauk SSSR. Izvestiya. Atmospheric and Oceanic Physics, v. 6(3), 1970, p. 175-76. 2 ref.
(Translated from "Ob anizotropii zatukhaniya radiovoln v morskom l'du," Akademiya Nauk SSSR.
Izvestiya. Fizika Atmosfery i Okeana, v. 6(3),
March 1970, p. 311-13.)

B-109
Finkel'shtein, M.I.; Glushnev, V.G. (1973)
ELECTROPHYSICAL PROPERTIES OF SEA ICE MEASURED BY
RADAR SOUNDING IN THE ONE-METER WAVE RANGE.
Akademiya Nauk SSSR. Doklady. Earth Science
Section, v. 203(1/6), 1973, p. 7-9. 3 ref.
(Translated from "O nekotorykh elektrofizicheskikh kharakteristikakh morskogo 1'da, izmerennykh putem radiolokatsionnogo zondirovaniia v metrovom diapazone voln," Akademiya Nauk SSSR. Doklady, v. 203(3), March 1972, p. 578-80.)

B-110
Finkel'shtein, M.I.; Kozlov, A.I.; Mendel'son, V.L.
(1970)
MODELLING OF REFLECTION OF RADIO WAVES FROM SEA
ICE. Radio Engineering and Electronic Physics,
v. 15(11), 1970, p. 1999-2005. (Translated from
"O modelirovanii otrazheniya radiovoln ot
morskogo 1'da," Radiotekhnika i Elektronika,
v. 15(11), 1970, p. 2282-88.) [from a rigorous
solution of the problem of reflection of a plane
electromagnetic wave from sea ice, equivalent
frequency characteristics are constructed for
signals reflected from the upper and lower edges]

B-111
Finkel'shtein, M.I. (1970)
OPTIMUM FORM OF PULSES IN RADAR SOUNDING OF SEA
ICE. Radio Engineering and Electronic Physics,
v. 15(12), 1970, p. 2179-82. (Translated from
"Ob optimal'noy forme impul'sov pri
radiolokatsionnom zondirovanii morskogo l'da,"
Radiotekhnika i Elektronika, v. 15(12), 1970,
p. 2468-72.) [presents optimum wave form for
which the resolving characteristics of the signal
are retained after reflection from the edges of
the ice]

B-112 *
Finkel'shtein, M.I.; Glushnev, V.G.; Petrov, A.N. (1970)
ON THE ANISOTROPY OF THE RADIOWAVE ATTENUATION
IN THE SEA ICE. SERIES ON THE PHYSICS OF THE
ATMOSPHERE AND THE OCEAN. (In: Gudmandsen, P.,
ed. Proceedings of the International Meeting on
Radioglaciology, Lyngby, May 1970. Lyngby,
Technical Univ. of Denmark, Laboratory of
Electromagnetic Theory, 1970, p. 159-65.)

B-113
Firouzabadi, A.H. (1968)
PROPAGATION OF RADIO WAVES OVER ICE WITH UNDER-LYING SEA WATER. College Park, Maryland,
Maryland Univ., 1968. 82p. Ph.D. thesis. Univ.
Microfilms order no. 68-6524. [analyzes the
problem theoretically by using Maxwell's field
equations and satisfying the appropriate conditions imposed by the various boundaries]

B-114
Fletcher, Neville H. (1970)
CHEMICAL PHYSICS OF ICE. Cambridge, Cambridge
Univ. Press, 1970. (Monographs on physics series.)

B-115
Foldvik, A.; Kvinge, T. (1974)
CONDITIONAL STABILITY OF SEA WATER AT THE FREEZING
POINT. <u>Deep-sea Research</u>, v. 21(3), March 1974,
p. 169-74. 6 ref. Isea water freezing, ice
crystal formation, convection, water temperature,
salinity; thermohaline convection mechanism
based on the depression of the freezing point of
sea water with increasing pressure discussed]

B-116
Foster, Theodore D. (1969)
EXPERIMENTS ON HALINE CONVECTION INDUCED BY THE FREEZING OF SEA WATER. <u>Journal of Geophysical Research</u>, v. 74(28), 1969, p. 6967-74. Claboratory study of convection below freezing layer of sea icel

B-117
Foster, Theodore D. (1968)
HALINE CONVECTION INDUCED BY THE FREEZING OF SEA
WATER. Journal of Geophysical Research, v. 73(6),
1968, p. 1933-38. Conset of haline convection
investigated, and applied to formation of sea ice]

B-118
Foster, Theodore D. (1972)
HALINE CONVECTION IN POLYNYAS AND LEADS. Journal
of Physical Oceanography, v. 2, 1972, p. 462-69.

B-119 *

Frankenstein, Guenther E.; Garner, Robert (1970) DYNAMIC YOUNG'S MODULUS AND FLEXURAL STRENGTH OF SEA ICE. CRREL Technical Report no. 222, May 1970. 19p. Ref. NTIS: AD-710 975.

B-120 *

Frankenstein, Guenther E.; Garner, Robert (1967)
EQUATIONS FOR DETERMINING THE BRINE VOLUME OF SEA
ICE FROM -0.5 DEGREES TO -22.9 DEGREES C. Journal
of Glaciology, v. 6(48), Oct. 1967, p. 943-44.
1 ref. In English with French and German
summaries.

B-121

Frankenstein, Guenther E. (1970)
FLEXURAL STRENGTH OF SEA ICE AS DETERMINED FROM SALINITY AND TEMPERATURE PROFILES.
Canada. National Research Council. Associate
Committee on Geotechnical Research. Technical
Memorandum no. 98, Nov. 1970, p. 66-73.

B-122 *

Frankenstein, Guenther E. (1969)
RING TENSILE STRENGTH STUDIES OF ICE. CRREL
Technical Report no. 172, 1969. 36p. 8 ref.
NTIS: AD-686 284.

B-123 *

Frederking, R. (1974)
DOWNDRAG LOADS DEVELOPED BY A FLOATING ICE COVER:
FIELD EXPERIMENTS. Canadian Geotechnical Journal,
v. 11(3), Aug. 1974, p. 339-47. 10 fig., 6 ref.
Linformation obtained on dependence of pile
displacement rate on applied stress for snow ice
at temperature within 10°C of melting point]

B-124

Frederking, R. (1976)
MECHANICAL PROPERTIES OF ICE AND THEIR APPLICATION
TO ARCTIC ICE PLATFORMS. (In: Ice Tech 75:
Symposium on Icebreaking and Related Technologies.
Held 9-11 April 1975 in Montreal, Canada. New
York, Society of Naval Architects and Marine
Engineers, 1976, p. K/1-K/18.)

B-125 *

Frolov, A.D.; Slesarenko, Iu.E. (1974)
CHARACTERISTICS OF ELASTICITY OF SEA ICE OF
DIFFERENT COMPOSITIONS. (In: I.A.H.R. Symposium
of Ice and Its Action on Hydraulic Structures,
2nd, Proceedings. Held in Leningrad, 26-29 Sept.
1972. Leningrad, International Assn. for
Hydraulic Research, 1972, p. 88-90.) [application
of ultrasonic pulse method]

B-126 *

Frolov, A.D. (1972)
VLIYANIYE FAZOVOGO SOSTAVA I STRUKTURY MORSKOGO
L'DA NA EGO UPRUGIYE I DIELEKTRICHESKIYE SVOYSTVA
(The influence of phase composition and sea ice
structure upon its dielectric and strength
properties). Akademiya Nauk SSSR. Institut
Geografii. Materialy Glyatsiologicheskikh
Issledovaniy. Khronika, Obsuzhdeniya, no. 19,
1972, p. 203-09. In Russian with English summary.

B-127 *
Fujino, Kazuo (1970)
DIELECTRIC PROPERTIES OF SEA ICE. Hanover, N.H.,
CRREL, 1970. 54p. NTIS: AD-877 403. (Translated from "Kaikyo no yudenteki seishitsu ni
kansuru kenkyu," Teion Kagaku, Series A, no. 25,
1967, p. 127-69.) [ice dielectrics, conductivity]

B-128 *

Fujino, Kazuo (1967)
ELECTRICAL PROPERTIES OF SEA ICE. (<u>In</u>: Oura,
Hirobumi, ed. <u>Physics of Snow and Ice: Proceedings of the International Conference on Low Temperature Science, v. 1, part 1. Sapporo, Institute
of Low Temperature Science, Hokkaido Univ., 1967,
p. 633-48.) [measurements of permittivity and
conductivity of sea ice 100 Hz-50 kHz from -5° to
-70°C; relation with geometrical arrangement of
brine cells]</u>

B-129
Gaitskhoki, B.Ia.; Morozov, P.T.; Sovalkov, L.I.
(1970)
ISSLEDOVANIE STROENIIA I SOSTAVA MORSKIKH L'DOV
V ARKTICHESKOM BASSEINE (Investigation of the
structure and composition of sea ice in the Arctic
Basin). Arkticheskii i Antarkticheskii NauchnoIssledovatel'skii Institut. Trudy, v. 295, 1970,
p. 108-15. In Russian.

B-130 *
Gaitskhoki, B.Ia. (1976)
OPTICAL CHARACTERISTICS OF SOME VARIETIES OF
NATURAL ICE. CRREL Translation no. 539, Aug.
1976, p. 69-72. 2 ref. NTIS: AD-A030 818.
(Translated from "Opticheskie kharakteristiki
nekotorykh raznovidnostei estestvennykh 1'dov,"
Arkticheskii i Antarkticheskii NauchnoIssledovatel'skii Institut. Trudy, v. 326, 1975,
p. 71-73.)

B-131
Gaitskhoki, B.Ia.; Spitsyn, V.A. (1971)
SOME RESULTS OF TEMPERATURE MEASUREMENT IN ICE ON
THE DRIFTING STATIONS NP-13F. Arkticheskii i
Antarkticheskii Nauchno-Issledovatel'skii Institut.
Transactions, v. 295, 1971, p. 154-58.
NTIS: TT70-50158. (Translated from "Nekotorye rezultaty izmereniia temperatury lda na dreifuiushchei stantsii Severnyi Polius-13F,"
Arkticheskii i Antarkticheskii NauchnoIssledovatel'skii Institut. Trudy, v. 295, 1970, p. 129-32.)

B-132
Gaitskhoki, B.Ia. (1971)
SPECTRAL TRANSMISSION OF SNOW AND SOME ICE
VARIETIES. Arkticheskii i Antarkticheskii
Nauchno-Issledovatel'skii Institut. Transactions,
v. 295, 1971, p. 44-47. 4 ref. NTIS: TT70-50158.
(Translated from "Spektral'naia prozrachnost'
snega i nekotorykh raznovidnostei 1'da,"
Arkticheskii i Antarkticheskii NauchnoIssledovatel'skii Institut. Trudy, v. 295, 1970,
p. 50-54.)

B-133
Gaitskhoki, B.Ia.; Morozov, P.T.; Sovalkov, L.I.
(1971)
STUDIES OF THE STRUCTURE AND COMPOSITION OF SEA
ICE IN THE ARCTIC BASIN. Arkticheskii i
Antarkticheskii Nauchno-Issledovatel'skii Institut.
Transactions, v. 295, 1971, p. 92-97. 4 ref.
NTIS: TT70-50158. (Translated from "Issledovanie
stroeniia i sostava morskikh l'dov v Arkticheskom
basseine," Arkticheskii i Antarkticheskii NauchnoIssledovatel'skii Institut. Trudy, v. 295, 1970,
p. 109-15.)

B-134
Gaitskhoki, B.Ia.; Tikhonov, Iu.P. (1974)
TERMOMETRICHESKAIA USTANOVKA DLIA IZMERENIIA
TEMPERATORY LEDIANOGO POKROVA (Temperature
measuring device for establishing ice cover
temperatures). Arkticheskii i Antarkticheskii
Nauchno-Issledovatel'skii Institut. Trudy, v. 324,
1974, p. 193-96. 2 ref. In Russian.

B-135
Galkina, A.I.; Spitsyn, V.A. (1971)
MEASURING THE TEMPERATURE OF THE SURFACE OF WATER,
SNOW, AND ICE WITH A RADIATION THERMOMETER.
Arkticheskii i Antarkticheskii NauchnoIssledovatel'skii Institut. Transactions, v. 295,
1971, p. 56-59. NTIS: TT70-50158. (Translated
from "Izmerenie temperatury poverkhnosti vody,
snega i l'da radiatsionnym termometrom,"
Arkticheskii i Antarkticheskii NauchnoIssledovatel'skii Institut. Trudy, v. 295, 1970,
p. 64-68.)

B-136
Ganton, J.H.; McMillin, D.J.; Milne, A.R. (1967)
AMBIENT NOISE UNDER SEA ICE AND FURTHER MEASUREMENTS OF WIND AND TEMPERATURE DEPENDENCE.

Acoustical Society of America. Journal, v. 41(2),
Feb. 1967, p. 525-28. Fig., 3 ref. [wind effects, under ice, air temperature, ambient noise]

B-137
Ganton, J.H.; Milne, A.R. (1965)
TEMPERATURE- AND WIND-DEPENDENT AMBIENT NOISE
UNDER MIDWINTER PACK ICE. Acoustical Society of
America. Journal, v. 38(3), 1965, p. 406-11.
[measurement of noise reveals two sources,
cracking due to thermal stresses and wind effects]

B-138
Garbaccio, Donald H. (1967)
CREEP OF FLOATING ICE SHEET, U. San Marino,
Calif., Science Engineering Associates, April 1967.
52p. 8 fig., 14 ref. (Also U.S. Naval Civil
Engineering Laboratory. Report no. CR-67.025,
1967. NTIS: AD-654 742.) Elinear viscoelasticity, floating ice sheet, creeping plate
behavior, nonlinear creep]

B-139
Garrison, G.R.; Pence, E.A.; Early, E.W. (1976)
ACOUSTIC STUDIES FROM AN ICE FLOE NEAR BARROW,
ALASKA, IN APRIL 1974. Washington. Univ. Applied
Physics Laboratory. Report no. APL-UW-7514, 1976.
139p. NTIS: AD-B014 157. Cacoustic measurements, ice floes, low frequencies, magnesium sulfates, microstructure, sea ice transducers]

B-140
Garrison, G.R.; Francois, R.E.; Pence, E.A.
(1975)
SOUND ABSORPTION MEASUREMENTS AT 10-60 KHZ IN
NEAR-FREEZING SEA WATER. Acoustical Society of
America. Journal, v. 58(3), Sept. 1975, p. 60819. Ref. Isound propagation measurements at
various frequencies between 10 and 60 kHz were
made in April 1974 under the pack ice near Point
Barrow, Alaskal

B-143
Gavrilo, V.P.; Gusev, A.V.; Poliakov, A.P. (1971)
ACOUSTIC RECORDING ON THE CRITICAL STATE OF STRESS
IN ICE. Arkticheskii i Antarkticheskii NauchnoIssledovatel'skii Institut. Transactions, v. 295,
1971, p. 139-45. ll ref. NTIS: TT70-50158.
(Translated from "O vozmozhnosti akusticheskoi
registratsii kriticheskogo napriazhennogo
sostoianiia ledianogo pokrova," Arkticheskii i
Antarkticheskii Nauchno-Issledovatel'skii Institut.
Trudy, v. 295, 1970, p. 166-73.) [acoustic wave
generation, sea ice temperatures, sea ice breakup]

B-144
Gavrilo, V.P. (1974)
FRIKTSIONNYE KHARAKTERISTIKI MORSKOGO L'DA
(Friction properties of sea ice). Arkticheskii
i Antarkticheskii Nauchno-Issledovatel'skii
Institut. Trudy, v. 316, 1974, p. 107-12. 7 ref.
In Russian. [pack ice, ice friction, pressure
ridges, experimental data, drift stations]

B-145
Gavrilo, V.P.; Gaitskhoki, B.Ia. (1971)
STATISTICS OF AIR INCLUSIONS IN ICE. Arkticheskii
i Antarkticheskii Nauchno-Issledovatel'skii
Institut. Transactions, v. 295, 1971, p. 125-28.
2 ref. NTIS: TT70-50158. (Translated from
"K voprosu o statistike vozdushnykh vkliuchenii
vo l'du," Arkticheskii i Antarkticheskii NauchnoIssledovatel'skii Institut. Trudy, v. 295, 1970,
p. 149-53.)

B-146
Gerard, Robert (1975)
A SIMPLE FIELD MEASURE OF ICE STRENGTH. (In: Frankenstein, Guenther E., ed. International
Symposium on Ice Problems, 3rd, Proceedings. Held
18-21 Aug. 1975, Hanover, N.H. International Assn. of Hydraulic Research, 1975, p. 589-600.) [penetration test for testing strength of floating ice]

B-147
Getman, James H.; Moffett, Mark B. (1973)
DEVELOPMENT OF A SEA-ICE THICKNESS GAGE. AN
ATTEMPT TO USE SHEAR WAVES. <u>U.S. Coast Guard</u>.

<u>Report</u> USCG-D-44-75. Kingston, Rhode Island Univ.,
1973. 218p. NTIS: AD-A006 599. [experimental apparatus for the measurement of the thickness of sea ice by the use of a shear wave reflection technique]

B-148 *
Glen, John W. (1974)
PHYSICS OF ICE. CRREL Monograph II-C2a, April
1974. 81p.

B-149 *
Gold, Lorne W. (1972)
FAILURE PROCESS IN COLUMNAR-GRAINED ICE. Canada.
National Research Council. Division of Building
Research. Technical Paper 369, May 1972. 108p.

B-150
Gold, Lorne W. (1965)
THE INITIAL CREEP OF COLUMNAR-GRAINED ICE--PART 1:
OBSERVED BEHAVIOR; PART 2: ANALYSIS. Canadian
Journal of Physics, v. 43(8), 1965, p. 1414-34.
Table.

B-151 *
Gollandtseva, A.N.; Glukhova, N.V. (1973)
A STUDY OF THE STRUCTURE OF SEA ICE. (In:
Yakovlev, G.N., ed. Studies in Ice Physics and
Ice Engineering, v. 300. Jerusalem, Israel Program
for Scientific Translations, 1973, p. 177-80.
3 ref. NTIS: TT72-50005.) (Translated from
"Issledovanie struktury morskogo 1'da,"
Arkticheskii i Antarkticheskii NauchnoIssledovatel'skii Institut. Trudy, v. 300, 1971,
p. 205-09.)

B-152
Golovkov, M.P. (1972)
THE HYDROCHEMISTRY OF NATURAL ICE. Washington,
D.C., Arctic Institute of North America, Jan. 1972.
13p. NTIS: AD-738 188. (Translated from "O gidrokhimii prirodnykh 1'dov," Gidrokhimicheskie
Materialy, v. 20, 1953, p. 46-48.) [need of further study of the diverse kinds of natural ice discussed]

B-153 Goodman, D.J. (1977) SURFACE STRAIN RATE MEASUREMENTS ON SEA-ICE AND GLACIERS. Geophysical Journal, v. 49(1), 1977, p. 268.

B-154
Goodrich, L.E. (1975)
NUMERICAL MODEL FOR CALCULATING TEMPERATURE
PROFILES IN AN ICE COVER. Canada. National
Research Council. Associate Committee on
Geotechnical Research. Technical Memorandum
no. 114, Jan. 1975, p. 44-59. 5 ref. [ice
temperature, profiles, mathematical models,
floating ice, ice cover thickness, temperature
variations]

B-155
Gorbunov, Iu.A. (1973)
MAJOR ELEMENTARY HYDROLOGICAL PROCESSES IN THE
ARCTIC SEAS. (In: Treshnikov, A.F., ed.
Problems of the Arctic and Antarctic, v. 40.
Jerusalem, Israel Program for Scientific Translations, 1973, p. 1-8. NTIS: TT72-50089.) (Translated from "Osnovnye elementarnye gidrologicheskie protsessy v arkticheskikh moriakh," Problemy Arktiki i Antarktiki, v. 40, 1972, p. 5-12.) [ice conditions, water temperature, sea water, salinity, ocean currents, sea level]

B-156 *
Gosink, T.A.; Pearson, J.G.; Kelley, John J.
(1976)
GAS MOVEMENT THROUGH SEA ICE. Nature, v. 263(5572),
1976, p. 41-42. Eletter; data indicate gas migration is important factor in ocean-atmosphere winter communication particularly when surface temperature is above -10°CJ

B-157 *
Gow, Anthony J.; Sheehy, W. (1975)
EFFECT OF POROSITY ON THE HYDROSTATIC COMPRESSION
OF ICE. CRREL Special Report no. 234, Oct. 1975.

B-158 *
Gow, Anthony J.; Williamson, T.C. (1972)
LINEAR COMPRESSIBILITY OF ICE. <u>Journal of Geophysical Research</u>, v. 77(32), 1972, p. 6348-52.

B-159
Grenfell, T.C.; Maykut, Gary A. (In press)
THE OPTICAL PROPERTIES OF ICE AND SNOW IN THE
ARCTIC BASIN. Submitted to the <u>Journal of</u>
Glaciology.

B-160
Grishchenko, V.D. (1976)
O MIKROREL'EFE RIZHNEI POVERKHNOSTI MORSKIKH
DREIFUIUSHCHIKH L'DOV (Microrelief of the bottom
surface of drifting sea ice). Arkticheskii i
Antarkticheskii Nauchno-Issledovatel'skii Institut.
Trudy, v. 320, 1976, p. 208-13. 2 ref. In
Russian. [microrelief, ice bottom surface, sea
ice, seasonal variations, drift]

B-161
Gudkovich, A.M.; Nikiforov, E.G. (1966)
SOME IMPORTANT FEATURES OF THE FORMATION OF WATER
DENSITY ANOMALIES AND THEIR EFFECT ON ICE AND
HYDROLOGICAL CONDITIONS IN THE ARCTIC BASIN AND
MARGINAL SEAS. Oceanology, v. 5(2), 1966, p. 4957. 11 ref. (Translated from Okeanologiya,
v. 5(2), 1965.)

B-162
Gudmandsen, P. (1970)
ELECTROMAGNETIC STUDIES OF SEA ICE. <u>International Scientific Radio Union</u>. <u>Information Bulletin</u>, no. 177, 1970, p. 7-9. [further studies required on dielectric properties of sea ice, remote sensing of sea ice, and wave propagation in inhomogeneous anisotropic ice structures]

B-163 *
Gudmandsen, P. (1972)
RADIO ECHO SOUNDING OF POLAR ICE. Lvngby,
Technical Univ. of Denmark. Report D-170, 1972.
27p.

B-164 *
Hanagud, S.; Sidhu, G.; Ross, Bernard (1971)
IMPACT PENETRATION OF ARCTIC SEA ICE. (In:
I.A.H.R. Symposium on Ice and Its Action on
Hydraulic Structures, 1st, Proceedings. Held in
Reykjavik, Iceland, 7-10 Sept. 1970. International
Assn. for Hydraulic Research, 1971, Paper 5.5.
8p.) [development of large-deformation theory
techniques involving use of computer code]

B-165
Hanse, J.G.; Bunney, R.E. (1974)
A CALCULATION OF THE ACOUSTIC SHEAR WAVE ATTENUATION IN SEA ICE. Washington. Univ. Applied
Physics Laboratory. Report APL-UW-7310, July
1974. 46p. NTIS: AD-786 707. Eattenuation of
an acoustic disturbance propagating in ice]

B-166
Harrison, J.D. (1965)
MEASUREMENT OF BRINE DROPLET MIGRATION IN ICE.

Journal of Applied Physics, v. 36(12), 1965,
p. 3811-15. Cobservations of velocity and changes
of size and shape of droplets of NaCl, KF, and
KI through ice from -6° to 0°Cl

B-167
Harrison, J.D. (1965)
SOLUTE TRANSPIRATION PORES IN ICE. <u>Journal of Applied Physics</u>, v. 36(1), Jan. 1965, p. 326-27.
13 ref. [ice grown by progressive freezing of water samples containing various solutes at different concentration]

B-168 *
Hattersley-Smith, G. (1969)
OPERATION "HAZEN-TANQUARY" 1965-68. Canada.
Defence Research Board. Geophysics Section,
Hazen 37, DREO Report no. 580, 1969. 20p.
[field studies outlined in northern Ellesmere
Island, including glacier studies and sea ice
physics]

B-169 *
Haynes, F. Donald (1973)
TENSILE STRENGTH OF ICE UNDER TRIAXIAL STRESSES.
CRREL Research Report no. 312, Dec. 1973. 21p.

B-170

Heinrich, H. (1965) ELASTISCHEN WELLEN IN EIS (Elastic waves in ice). Zeitschrift für Geophysik, v. 31(6), 1965, p. 293-99. In German. Emeasurements of propagation and dispersion of elastic waves in floating ice; influence of water on group velocity of flexural waves] B-171 Hendrickson, James A. (1966) INTERACTION THEORY FOR A FLOATING ELASTIC SHELF OF FINITE LENGTH WITH GRAVITY WAVES IN WATER OF FINITE DEPTH, INCLUDING A COMPARISON WITH EXPERI-MENTAL DATA. Port Hueneme, Calif., U.S. Naval Civil Engineering Laboratory, 1966. 178p. Cassessment of internal stress state in an ice floe due to wave action and degree to which such forces are major cause of breakup]

B-172
Henry, Charles J. (1968)
WAVE-ICE INTERACTION MODEL EXPERIMENTS. Stevens
Institute of Technology. Davidson Laboratory.
Report no. 1314, Dec. 1968. 52p.
NTIS: AD-680 449. Imeasurements of amplitude and bottom pressure were made over a range of free-surface wave lengths incident upon simulated floes of varying solidity and size]

B-173 *
Hibler, William D., III; Weeks, Wilford F.;
Ackley, S.F. et al (1972)
MESO-SCALE STRAIN MEASUREMENTS ON THE BEAUFORT
SEA PACK ICE (AIDJEX 1971). AIDJEX Bulletin,
no. 13, 1972, p. 35-76. (Also in: Journal of
Glaciology, v. 12(65), 1973, p. 187-206.) (Translated into "Izmerenie srednemasshtabnoi deformatsii morskikh 1'dov v more Boforta (Aidzheks-1971),"
Problemy Arktiki i Antarktiki, v. 43-44, 1974,
p. 119-38. In Russian.) [pack ice, ice
deformation, drift, aerial reconnaissance, ice
reporting, aerial photographs]

B-174 *
Hoekstra, Pieter; Capillino, Patrick (1971)
DIELECTRIC PROPERTIES OF SEA AND SODIUM CHLORIDE
ICE AT UHF AND MICROWAVE FREQUENCIES. <u>Journal</u>
of Geophysical Research, v. 76(20), 1971, p. 492231. Fig., 20 ref.

B-175 *
Hoekstra, Pieter (1970)
THE DIELECTRIC PROPERTIES OF SEA ICE AT UHF AND
MICROWAVE FREQUENCIES. (In: Gudmandsen, P., ed.
Proceedings of the International Meeting on Radioglaciology, Lyngby, May, 1970. Lyngby, Technical
Univ. of Denmark, Laboratory of Electromagnetic
Theory, 1970, p. 32-53.)

B-176 *
Hockstra, Pieter; Osterkamp, T.E.; Weeks, Wilford F.
(1965)
THE MIGRATION OF LIQUID INCLUSIONS IN SINGLE ICE
CRYSTALS. <u>Journal of Geophysical Research</u>,
v. 70(20), 1965, p. 5035-41. (Also <u>CRREL</u>
<u>Research Report</u> no. 183, 1965. 8p.) <u>Emigration</u>
of brine pockets under influence of temperature
gradient investigated; results help in understanding composition of sea ice]

B-177 *
Hoekstra, Pieter; Miller, R.D. (1965)
MOVEMENT OF WATER IN A FILM BETWEEN GLASS AND ICE.
CRREL Research Report no. 153, May 1965. 8p.
Fig., ref. [properties of the film between glass and ice]

B-178*
Holdsworth, G.; Traetteberg, A. (1973)
THE DEFORMATION OF AN ARCTIC ICE ISLAND. (In:
International Conference on Port and Ocean
Engineering under Arctic Conditions, 2nd, Proceedings. Held 27-30 Aug. 1973, Reykjavik. Univ. of
Iceland, 1974, p. 419-40. 14 fig., 1 table,
6 ref.)

B-179 *
Holdsworth, G. (1969)
FLEXURE OF A FLOATING ICE TONGUE. <u>Journal of Glaciology</u>, v. 8(54), Oct. 1969, p. 385-97. Fig., ref. In English with French and German summaries. Eseveral analyses for the flexure of a floating polar ice tongue]

B-180
Hoskins, E.R.; Shapiro, Lewis H. (1976)
RESULTS OF PRELIMINARY FLAT JACK TESTS FOR DETERMINING THE ELASTIC AND CREEP PROPERTIES OF IN SITU
SEA ICE. <u>EOS</u>, v. 57(3), 1976, p. 151. [abstract
only; experimental studies, creep curves, elastic
moduli, stress]

B-181
Huang, J.S. (1975)
EFFECT OF NATURAL CONVECTION ON ICE CRYSTAL
GROWTH IN SALT SOLUTIONS. Syracuse, N.Y.,
Syracuse Univ., 1975. 118p. Ph.D. thesis. Univ
Microfilms order no. 76-18524. [ice crystal
growth, solutions, convection, salt water]

3-182 *

Hunkins, Kenneth L. (1975)
GEOSTROPHIC DRAG COEFFICIENTS FOR RESISTANCE
BETWEEN PACK ICE AND OCEAN. AIDJEX Bulletin,
no. 28, 1975, p. 61-67. 3 fig., ref.

B-183

Hunkins, Kenneth L.; Bauer E.; Amos, Anthony F. (In press) SALINITY AND TEMPERATURE MEASUREMENTS FROM THE AIDJEX MANNED ARRAY. Presented at Symposium on Sea Ice Processes and Models, Seattle, Univ. of Washington, 6-9 Sept. 1977, sponsored by ICSI and AIDJEX.

B-184

Hunkins, Kenneth L. (1965)
THE SEASONAL VARIATION IN THE SOUND-SCATTERING
LAYER OBSERVED AT FLETCHERS ICE ISLAND T-3 WITH
A 12-KC/S ECHO SOUNDER. Deep-Sea Research and
Oceanographic Abstracts, v. 12(6), Dec. 1965,
p. 879-81. 4 fig., 1 ref. (Also Columbia Univ.
Lamont Geological Observatory. Contribution
no. 847.)

B-185 *

Hutter, Kolumban (1975)
FLOATING SEA ICE PLATES AND THE SIGNIFICANCE OF
THE DEPENDENCE OF THE POISSON RATIO ON BRINE
CONTENT. Royal Society of London. Proceedings,
no. 343, 1975, p. 85-108. 6 fig., 8 ref. In
English with French and German summaries.

B-186 *

Hutter, Kolumban (1974)
ON THE SIGNIFICANCE OF POISSON'S RATIO FOR FLOATING SEA ICE. Zurich. Eidgenossische Technische Hochschule. Versuchsanstalt für Wasserbau, Hydrologie und Glaziologie. Mitteilung no. 11, May 1974. 78p. 11 ref. In English with German and French summaries. Einvestigates influence of temperature profile in ice plates on plate characteristic coefficients for dynamical theory of flexible plates that accounts for such effects as variation of Poisson's ratio across plate thickness]

B-187 *

Hutter, Kolumban (1976)
THE SIGNIFICANCE OF THE SHEAR RIGIDITY AND OF
THE POISSON RATIO FOR SEA ICE PLATES. (In:
International Conference on Port and Ocean
Engineering under Arctic Conditions, 3rd, Proceedings. Held 11-15 Aug. 1975, Fairbanks, Alaska.
Institute of Marine Science, Univ. of Alaska, 1976, p. 247-68.)

B-188
Iakunin, A.E. (1974)
CALCULATION OF ICE-COVER BENDING ALLOWING FOR VISCOUS PROPERTIES OF ICE. CRREL Translation no. 425, Sept. 1974. 9p. NTIS: AD-A002 378. (Translated from "K voprosu ob izgibe ledianogo prokrova s uchetom viazkikh svoistv 1'da," Novosibirsk. Institut Inzhenerov Zhelezhodorozhnogo Transporta. Trudy, v. 79, 1968, p. 72-82.) Elinear viscoelastic deflections and stresses of floating ice sheet]

B-189
Ibchenko, V.O.; Kheisin, D.E. (1974)
OPREDELENIYE VNUTRENNIKH NAPRYAZHENIY V LEDYANOM
POKROVE, VOZNIKAYUSHCHIKH PRI DREYFA L'DA
(Measurement of internal strains in ice cover
occurring during ice drift). Problemy Arktiki i
Antarktiki, v. 43-44, 1974, p. 84-91. In Russian.

B-190
ICE IS SAFE ONLY IN A GLASS. <u>Canadian Mining</u>
<u>Journal</u>, v. 95(1), 1974, p. 11. Itable showing
load-carrying capacity of floating ice of various
thicknesses for loads ranging from one person on
skis to 7-8 ton truck]

B-191

Iizuka, K.; Nguyen, V.K.; Ogura, H. (1971)
REVIEW OF THE ELECTRICAL PROPERTIES OF ICE AND
HISS DOWN-LOOKING RADAR FOR MEASURING ICE THICKNESS. Canadian Aeronautics and Space Journal,
v. 17(10), Dec. 1971, p. 429-30. [ice cover
thickness, ice electrical properties, radar
echoes, airborne radar, ice dielectrics,
measuring instruments, holography]

B-192

Illich, H.A.; Davis, G.A.; Hill, W.L. (1974)
CRYSTAL FABRIC VARIATIONS IN ARCTIC SEA ICE.
(In: Reed, John C.; Sater, J.E., ed. The Coast and Shelf of the Beaufort Sea. Proceedings of a symposium held in San Francisco, 7-9 Jan. 1974.
Arlington, Va., Arctic Institute of North America, 1974, p. 205-19.) [results from examination of sea ice collected off southwest coast of Amund Ringnes]

B-193 *

Ishida, Tamotsu; Tabata, Tadashi; Suzuki, Y. et al. (1972)
PRELIMINARY TESTS OF STRESS AND STRAIN MEASURE-MENT WITHIN ICE SHEET. (In: Karlsson, T., ed. Sea Ice: Proceedings of an International Conference. Held 10-13 May 1971, Reykjavik. National Research Council, 1972, p. 174-75.)

B-194

Ishida, Tamotsu (1966)
VIBRATIONS OF A SEA ICE SHEET ON THE OCCASION OF
ITS BREAKING. Teion Kagaku, Series A, no. 24,
1966, p. 239-48. In Japanese with English summary.

B-195
Ivchenko, V.O.; Kheisin, D.E. (1974)
OPREDELENIYE VNUTRENNIKH NAPRYAZHENIY V LEDYANOM
POKROVE, VOZNIKAYUSHCHIKH PRI DREYFE L'DA
(Measurement of internal strains in ice cover
occurring during ice drift). Problemy Arktiki i
Antarktiki, v. 43-44, 1974, p. 84-91. In Russian.

B-196
Jellinek, H.G.G. (1972)
ICE INTERFACE. (<u>In</u>: Horne, R.A., ed. <u>Water and Aqueous Solutions</u>: Structure, Thermodynamics, and <u>Transport Processes</u>. N.Y., Wiley-Interscience, 1972, p. 65-107.)

B-197 *
Johnson, Philip R. (1976)
AN EARLY DESALINATION AND ICE STRUCTURES PROJECT
USING NATURAL FREEZING. (In: International
Conference on Port and Ocean Engineering under
Arctic Conditions, 3rd, Proceedings. held 11-15
Aug. 1975, Fairbanks, Alaska. Institute of Marine
Science, Univ. of Alaska, 1976, p. 285-86.)

B-198 *
Johnson, Phillip R. (1972)
MODULUS OF ELASTICITY OF SEA ICE SHOWN BY DIRECT
TENSION AND COMPRESSION TESTS OF SMALL SPECIMENS.
(In: I.A.H.R. Symposium on Ice and Its Action on
Hydraulic Structures, 2nd, Proceedings. Held in
Leningrad 26-29 Sept. 1972. Leningrad, International Assn. for Hydraulic Research, 1972,
p. 8-16.)

B-199
Kaleri, E.Iu.; Kluga, A.M.; Petrov, A.N. et al (1971)
ANISOTROPY OF RADIO-WAVE DELAY IN SEA ICE.
Akademiya Nauk SSSR. Izvestiya. Atmospheric and Oceanic Physics, v. 7(10), Oct. 1971, p. 738.
(Translated from "Ob anizotropii zapazdyvaniya radiovoln v morskom 1'du," Akademiya Nauk SSSR.
Izvestiya. Fizika Atmosfery i Okeana, v. 7(10), 1971, p. 115-16.)

B-200
Kamb, Barclay (1966)
EXPERIMENTAL RECRYSTALLIZATION OF ICE UNDER
DEFORMATION. American Geophysical Union. Transactions, v. 47(1), 1966, p. 187-88. [abstract only]

B-201
Kapitkin, B.T. (1972)
ISSLEDOVANIYA DIELEKTRICHESKIKH SVOYSTV MORSKOGO
L'DA V DIAPAZONE SVCh (Research into the dielectric properties of sea ice in the VHF spectrum). Arkticheskii i Antarkticheskii Nauchno-Issledovatel'skii Institut. Trudy, v. 298, 1972, p. 116-20. In Russian.

B-202*
Kaplar, C.W. (1966)
LABORATORY DETERMINATION OF THE DYNAMIC MODULI OF
FROZEN SOILS AND OF ICE. (In: Permafrost International Conference, Lafayette, Ind., 1963,
Proceedings. National Research Council.
Publication no. 1287, 1966, p. 293-301.) (Also
CRREL Research Report no. 163, 1969. 45p.)

B-203
Kashtelian, V.I.; Pozniak, I.I.; Ryvlin, A.Ia. (1968)
SOPROTIVLENIE L'DA DVIZHENIU SUDNA (Ice resistance to the ship's movement). Leningrad, Izdatelstvo Sudostroenie, 1968. 238p. Tables, 110 ref. In Russian. [theoretical and experimental problems of a vessel's movement through loose pack, solid, and hummocky sea ice]

B-204 *
Kashtelian, V.I.; Ryvlin, A.Ia. (1966)
UCHET PRIRODNYKH KHARAKTERISTIK SPLOSHNOGO L'DA
PRI OTSENKE EGO PROKHODIMOSTI LEDOKOLOM (Calculation of natural properties of close pack ice
by appraisal of its penetrability by icebreakers).
Problemy Arktiki i Antarktiki, v. 22, 1966,
p. 75-80. In Russian. Licebreaker movement in
Arctic Basin ice where transit is significantly
affected by the ice thickness, degree of decay,
hummocking, etc.]

B-205
Katona, Michael G.; Vaudrey, K.D. (1973)
ICE-ENGINEERING-SUMMARY OF ELASTIC PROPERTIES
RESEARCH AND INTRODUCTION TO VISCOELASTIC AND
NONLINEAR ANALYSIS OF SALINE ICE. U.S. Naval
Civil Engineering Laboratory. Technical Report
no. 797, Aug. 1973. 72p. NTIS: AD-768 279.
[previous studies on elastic behavior with
emphasis placed on plate analysis]

B-206
Katona, Michael G. (1974)
ICE ENGINEERING: VISCOELASTIC FINITE ELEMENT
FORMULATION. U.S. Naval Civil Engineering
Laboratory. Technical Report no. 803, Jan. 1974.
60p. NTIS: AD-774 482. Isea ice, viscoelasticity, loads (forces), stress strain relations, landing fields, boundary value problems, computerized simulation]

B-207
Katsaros, K.B. (1973)
SUPERCOOLING AT THE SURFACE OF AN ARCTIC LEAD.
Journal of Physical Oceanography, v. 3(4), 1973,
p. 482-86. Effield observations verify the supposition that supercooling of the surface water on open leads acts as a source of water for observed sub-surface freezing]

B-208
Kennedy, R.J. (1968)
ON THE EXPANSION OF A FLOATING ICE SHEET WITH
TEMPERATURE CHANGE. Canada. National Research
Council. Associate Committee on Geotechnical
Research. Technical Memorandum no. 92, March 1968,
p. 185-87.

B-209 *
Kerr, Arnold D. (1975)
THE BEARING CAPACITY OF FLOATING ICE PLATES
SUBJECTED TO STATIC OR QUASI-STATIC LOADS: A
CRITICAL SURVEY. CRREL Research Report no. 333,
March 1975. 43p. 28 fig., tables, 157 ref.
NTIS: AD-A009 363.

B-210
Kerr, Arnold D.; Palmer, W.T. (1970)
THE DEFORMATIONS AND STRESSES IN FLOATING ICE
PLATES. New York. Univ. School of Engineering
and Science. Dept. of Aeronautics and Astronautics.
Report no. S-70-3, NYU-AA-70-17, 1970. 22p.
[further mathematical development of Assur's work
on flexural and other properties of sea ice sheets]

B-211 *
Kerr, Arnold D. (1966)
ON PLATES SEALING AND INCOMPRESSIBLE LIQUID.
International Journal of Mechanical Sciences,
v. 8(4), 1966, p. 295-304. (Also CRREL Research
Report no. 260, 1968. 11p.) [mathematical study
of problem of bearing capacity of ice floes on

B-212

Ketcham, W.M.; Hobbs, P.V. (1967)
THE PREFERRED ORIENTATION IN THE GROWTH OF ICE
FROM THE MELT. Journal of Crystal Growth, v. 1,
1967, p. 263-70.

which melt water has partially refrozen]

B-213

Kheisin, D.E. (1969)
DYNAMICS OF THE ICE COVER. U.S. Air Force Systems
Command. Foreign Technology Division. WrightPatterson Air Force Base. Translation no.
FTD-HT-23-485-69, Sept. 1969. 252p. (Translated from Dinamika Ledyanogo Pokrova. Leningrad,
Gidrometeorologicheskoye Izdatel'stvo, 1967.)

B-214 *

Kheisin, D.E. (1972)
EXCITATION OF COMPRESSIVE STRESSES IN ICE DURING
THE HYDRODYNAMIC STAGE OF COMPACT ICE DRIFT.

AIDJEX Bulletin, no. 16, Oct. 1972, p. 97-107.

Texternal and internal forces affecting the drift of ice floes; time scales required to describe ice

B-215

drift]

Kheisin, D.E.; Cherepanov, N.V. (1970)
IZMENENIYE STRUKTURY L'DA V ZONE UDARA TVERDOGO
TELA O POVERKHNOST' LEDYANOGO POKROVA (Change of ice structure in a region where a solid object has struck the ice cover). Problemy Arktiki i
Antarktiki, v. 34, 1970, p. 79-84. In Russian.
Istudies with floating ice, with possible application to shipping problems

B-216

Kheisin, D.E. (1969)
ON THE PROPOGATION OF FLEXURAL GRAVITATIONAL WAVES ON AN ICE-COVERED SEA. Akademiya Nauk SSSR.

Izvestiya. Atmospheric and Oceanic Physics,
v. 5(12), Dec. 1969, p. 173. (Translated from "O rasprostranenii izgibno-gravitatsionnykh voln v more, pokrytom l'dom," Akademiya Nauk SSSR.

Izvestiya. Fizika Atmosfery i Okeana, v. 5(12),
Dec. 1969, p. 1334.)

B-217

Kheisin, D.E.; Ivchenko, V.O. (1976)

OPREDELENIE TANGENTSIAL'NYKH NAPRIAZHENII NA
NIZHNEI POVERKHNOSTI L'DA PRI CHISTO VETROVOM
DREIFE (Calculating tangential stress on the
lower surface of ice during drift due entirely to
wind). Arkticheskii i Antarkticheskii NauchnoIssledovatel'skii Institut. Trudy, v. 332, 1976,
p. 51-59. 7 ref. In Russian. [drift, turbulence,
ice mechanics, stresses, sea ice, analysis
(mathematics), wind factors]

B-218*
Kheisin, D.E. (1971)
O VOZBUZHDENII USILII LEDOVOGO SZHATIIA NA
GIDRODINAMICHESKOI STADII DREIFA SPLOCHENNYKH
L'DOV (Activation of ice compaction stresses at
the hydrodynamic stage of packed ice drift).
Arkticheskii i Antarkticheskii NauchnoIssledovatel'skii Institut. Trudy, v. 303, 1971,
p. 89-97. 11 ref. In Russian. Cice compression,
drift, pack ice, stresses, analysis (mathematics),
sea ice]

B-219

Kheisin, D.E.; Ivchenko, V.O. (1976)
PRESSURE DISTRIBUTION IN CONSOLIDATED ICE.
Oceanology, v. 15(5), May 1976, p. 542-46. 8 ref.
(Translated from Okeanologiya, v. 15(5), 1975.)

B-220*

Kheisin, D.E. (1971)
SOME UNSTEADY-STATE PROBLEMS IN ICE-COVER DYNAMICS.
(In: Yakovlev, G.N., ed. Studies in Ice Physics and Ice Engineering, v. 300. Jerusalem, Israel Program for Scientific Translations, 1973, p. 69-78. 3 fig., 5 ref. NTIS: TT72-50005.)

B-221

Khokhlov, G.P. (1970)
RESULTS OF EXPERIMENTAL MEASUREMENTS OF THE
ELECTRICAL PARAMETERS OF ARCTIC SEA ICE AT
FREQUENCIES BETWEEN 100 HZ and 1MHZ. Arkticheskii
i Antarkticheskii Nauchno-Issledovatel'skii
Institut. Transactions, v. 295, 1971, p. 64-70.
NTIS: TT70-50158. (Translated from "Resul'taty
eksperimental'nykh issledovanii elektricheskikh
kharakteristik arkticheskogo morskogo 1'da v
diapazone chastot 100 Gts - 1 Mgts," Arkticheskii
i Antarkticheskii Nauchno-Issledovatel'skii
Institut. Trudy, v. 295, 1970, p. 74-82.)

B-222

Kiselev, Iu.G. (1971)
IZUCHENIYE SEZONNYKH IZMENENIY UPRUGIKH SVOYSTV
LEDOVOGO POKROVA V ARKTIKE (Study of seasonal changes in elastic properties of the arctic pack ice). Geofizicheskiye Metody Razvedki v Arktike, no. 6, 1971, p. 79-82. In Russian.

B-223

Kiviniemi, A. (1975)
MEASUREMENTS OF WAVE MOTION IN THE ICE SURFACE.
Suomen Geodeettinen Laitos. Tiedonantoja, v. 75(4),
1975. 13p. 2 ref. [geodetic surveys, lake ice,
gravimetric prospecting, water waves]

B-224 *

Kivisild, H.R. (1976)

ICE MECHANICS. (In: International Conference on Port and Ocean Engineering under Arctic Conditions, 3rd, Proceedings. Held 11-15 Aug. 1975, Fairbanks, Alaska. Institute of Marine Science, Univ. of Alaska, 1976, p. 287-313.)

B-225 *

Knight, Charles A.; Knight, Nancy C. (1968)
ORIENTATION FABRICS IN SEA ICE. (In: Sater,
J.E., ed. Arctic Drifting Stations: A Report
on Activities Supported by the Office of Naval
Research. Proceedings of a symposium held 12-15
April 1966 in Warrenton, Va. Washington, D.C.,
Arctic Institute of North America, 1968, p. 217224.)

B-226
Kohnen, Heinz (1976)
ON THE DC-RESISTIVITY OF SEA ICE. Zeitschrift
für Gletscherkunde und Glazialgeologie, Bd. 11,
Heft 2, 1976, p. 143-54. 12 ref.

B-227
KOLEBANIIA LEDIANOGO POKROVA, OBUSLOVLENNYE
SVOBODNYMI VNUTRENNIMI GRAVITATSIONNYMI VOLNAMI
(Ice cover oscillations caused by free internal
gravity waves). Arkticheskii i Antarkticheskii
Nauchno-Issledovatel'skii Institut. Trudy, v. 316,
1974, p. 113-17. 5 ref. In Russian. [pack ice,
oscillations, water waves, analysis (mathematics)]

B-228
Korunov, M.M. (1967)
AN APPROXIMATE METHOD FOR THE DETERMINATION OF THE BEARING CAPACITY OF AN ICE COVER. Sverdlovskii
Nauchno-Issledovatel'skii Institut Lesnoi
Promyshlennosti. Trudy, v. 3, 1967. In Bussian.

Kovacs, Austin; Weeks, Wilford F. (1977)
DYNAMICS OF NEAR-SHORE ICE. (In: Environmental
Assessment of the Alaskan Continental Shelf, v. 4.
Boulder, Colo., Environmental Research Laboratories, 1977, p. 106-12.) [fast ice, ice mechanics, radar echoes, logistics]

B-230 *
Krouse, H. Roy (1974)
STABLE ISOTOPES IN THE STUDY OF SNOW AND ICE
RESOURCES. (In: Santeford, Henry S.; Smith,
J.L., comp. Advanced Concepts and Techniques in
the Study of Snow and Ice Resources: An
Interdisciplinary Symposium held at Monterey,
Calif., 2-6 Dec. 1973. Washington, D.C.,
National Academy of Sciences, 1974, p. 651-60.)
Ireviews techniques and applications with
reference to studies in the Arcticl

B-231
Kupetskii, V.N. (1967)
O LYUMINISTSENTSII MORSKIKH L'DOV (Luminescence of sea ice). Geograficheskoe Obshchestvo SSSR.

Izvestiya, v. 99(1), 1967, p. 67-70. In Russian.

B-232
Kusunoki, Kou; Minoda, Takashi; Fujino, Kazuo et al (1966)
DESCRIPTION OF OCEANOGRAPHIC OBSERVATIONS AT DRIFT STATION ARLIS II IN 1964-1965. Washington, D.C., Arctic Institute of North America, Dec. 1966. 106p. NTIS: AD-652 616. [temperature, chlorinity (salinity), dissolved oxygen, silicate, phosphate, ice drift, subsurface ocean currents]

B-233*
Kusunoki, Kou (1966)
AN EXAMPLE OF CHLORINITY DISTRIBUTION IN PERENNIAL
SEA ICE. Seppyo, v. 28(6), 1966, p. 161-62. In
Japanese with English summary. [vertical
distribution of salinity in ice core sample from
ice island ARLIS 2]

B-234
Kuzenkova, P.O. (1972)
IZMENENIYE SOLENOSTI VODY PRI OBRAZOVANII L'DA V
MELKOVODNYKH MORYAKH (Water salinity variation
during ice formation in shallow seas).
Meteorologiya i Gidrologiya, no. 5, May 1972,
p. 75-79. In Russian. [empirical method for
calculating the water salinity during the winter]

Lake, R.A.; Lewis, Edward L.; Walker, E.R. (1969)
BRINE DRAINAGE DURING SEA ICE GROWTH AND VERTICAL
CIRCULATION IN THE UNDERLYING WATER. EOS,
v. 50(2), 1969, p. 63. [abstract only]

B-236*
Lake, R.A.; Walker, E.R. (1973)
NOTES ON THE OCEANOGRAPHY OF D'IBERVILLE FIORD.
Arctic, v. 26(3), Sept. 1973, p. 222-29. In
English with French and Russian summaries.
Isea ice, heat transfer, water temperature,
salinity, ice cover effect1

B-237
Lake, R.A.; Lewis, Edward L. (1970)
SALT REJECTION BY SEA ICE DURING GROWTH. <u>Journal</u>
of Geophysical Research, v. 75(3), 1970, p. 58397. Isalt rejection shown to take place by cyclic
convective processes in small interstitial spaces
in bottom centimeters of ice]

B-238 *
Lane, J.W. (1975)
OPTICAL PROPERTIES OF SALT ICE. <u>Journal of Glaciology</u>, v. 15(73), 1975, p. 363-72. 6 fig., ref.

B-239
Langleben, M.P.; Pounder, Elton R. (1968)
ACOUSTIC ATTENUATION IN SEA ICE. McGill Univ.
Macdonald Physics Lab. Ice Research Project.
Report no. S-14, June 1968. 21p.
NTIS: AD 679 627.

B-240
Langleben, M.P.; Pounder, Elton R. (1970)
ACOUSTIC ATTENUATION IN SEA ICE: REFLECTION OF
SOUND AT THE WATER-ICE INTERFACE. McGill Univ.
MacDonald Physics Laboratory. Ice Research
Project. Report no. S-16, May 1970. 36p.
NTIS: AD-707 059.

B-241*
Langleben, M.P. (1969)
ATTENTUATION OF SOUND IN SEA ICE, 10-500 KHZ.

Journal of Glaciology, v. 8(54), Oct. 1969,
p. 399-406. In English with French and German summaries.

B-242*
Langleben, M.P. (1969)
PHYSICS OF SEA ICE. (<u>In</u>: <u>International Dictionary of Geophysics</u>, 1969, p. 1-5.
NTIS: AD-698 722.) [growth and microstructure of sea ice, mechanical properties, ultimate strength, elastic properties, thermal properties, and electrical properties]

B-243*
Langleben, M.P. (1970)
REFLECTION OF SOUND AT THE WATER-SEA ICE INTER-FACE. Journal of Geophysical Research, v. 75(27), 1970, p. 5243-46. 3 fig., 4 ref.

B-244*
Lavrov, V.V. (1971)

DEFORMATION AND STRENGTH OF ICE. Jerusalem,
Israel Program for Scientific Translations, 1971.
164p. NTIS: TT70-50130. (Translated from
Deformatsiya i Prochnost' L'da. Leningrad,
Gidrometeorologicheskoye Izdatel'stvo, 1969.)
[structure, behaviour of ice under load, mechanical
properties, and shape]

B-245
Lavrov, V.V. (1965)
THE INFLUENCE OF ICE STRUCTURE UPON ITS STRENGTH.

CRREL Translation no. 306, 1965.

NTIS: AD-737 823. (Translated from "Vliianie struktury 1'da na ego prochnost'," Problemy

Arktiki i Antarktiki, v. 20, 1965, p. 61-67.)

[Coarse-grained crystalline freshwater ice, polycrystalline freshwater ice, snow-ice, and sea ice of 1% salinity are investigated in compression and bending]

B-246
Lebedev, G.A.; Popov, I.K. (1975)
LOW FREQUENCY NOISE GENERATED IN SEA ICE BY BLOWING SNOW. (In: Ocean '74: IEEE International Conference on Engineering in the Ocean Environment, Halifax, Nova Scotia, Aug. 21-23, 1974, Record, v. 1. New York, Institute of Electrical and Electronic Engineers, 1975, p. 102-03. 5 ref.) [sea ice, ice acoustics, noise (sound), acoustic properties, blowing snow, snow acoustics, wind factors]

B-247
Legen'kov, A.P.; Chugui, I.V.; Basova, L.G. (1977)
DEFORMATSIYA LEDYANOGO OSTROVA DREYFUYUSHCHEY
STANTSII "SEVERNYY POLYUS-19" (Deformation of the ice island of the drifting station SP-19).
Problemy Arktiki i Antarktiki, v. 49, 1977, p. 118-20. In Russian.

B-248
Legen'kov, A.P. (1970)
K VOPROSU O POVEDENII PREDMETOV, PLAVAIUSHCHIKH
NA POVERKHNOSTI VOLN (Behavior of objects floating
on wave surfaces). Arkticheskii i Antarkticheskii
Nauchno-Issledovatel'skii Institut. Trudy, v. 293,
1970, p. 134-40. 2 ref. In Russian. [analysis
(mathematics), ocean currents, drift]

B-249
Legen'kov, A.P. (1970)
ON THE THERMAL STRESSES AND STRAINS IN ICE FIELDS.
Akademiya Nauk SSSR. Izvestiya. Atmospheric and
Oceanic Physics, v. 6(8), 1970, p. 490-94. (Translated from "K voprosu o termicheskikh
napryazheniyakh i deformatsiyakh ledyanykh poley,"
Akademiya Nauk SSSR. Izvestiya. Fizika Atmosfery
i Okeana, v. 6(8), 1970, p. 832-39.) Isimplified
method of computing thermal stress and deformation
of sea icel

B-250
Legen'kov, A.P.; Uglev, V.D. (1970)
RESULTS OF MEASUREMENTS OF THE DEFORMATION OF A
MULTIYEAR ICE-FLOE BY INVAR WIRES. Akademiya
Nauk SSSR. Izvestiya. Atmospheric and Oceanic
Physics, v. 6(5), 1970, p. 310-12. (Translated
from "Rezul'taty izmereniya deformatsii
mnogoletnego ledyanogo polya invarnymi provolokami,"
Akademiya Nauk SSSR. Izvestiya. Fizika Atmosfery
i Okeana, v. 6(5), 1970, p. 537-40.)

B-251 *
Legen'kov, A.P.; Chugui, I.V. (1973)
RESULTS OF MORPHOMETRIC MEASUREMENTS OF THE ICE
ISLAND OF THE SEVERNYI POLYUS-19 DRIFTING STATION.
(In: Treshnikov, A.F., ed. Problems of the Arctic
and Antarctic, v. 42. Jerusalem, Israel Program
for Scientific Translation, 1973, p. 53-60.)
(Translated from Problemy Arktiki i Antarktiki,
v. 42, 1973, p. 44-48.)

B-252
Legen'kov, A.P.; Chugui, I.V.; Eremin, N.N. (1975)
RESULTS OF TEMPERATURE MEASUREMENTS ON THE DRIFTING
ICE ISLAND NORTH POLE 19. (In: Ocean '74: IEEE
International Conference on Engineering in the
Ocean Environment, Halifax, Nova Scotia, Aug. 21-23,
1974, Record, v. 1. New York, Institute of
Electrical and Electronic Engineers, 1975, p. 13739. 2 ref.) (Also in: Okeanologiya, v. 14(4),
1974, p. 619-22. In Russian.) Lice temperature,
temperature distribution, ice islands, drift
stations, freezing points]

B-253
Legen'kov, A.P. (1974)
THERMAL STRESSES AND DEFORMATIONS OF THE DRIFTING
ICE ISLAND STATION NORTH POLE 19. Oceanology,
v. 13(6), Dec. 1974, p. 804-08. 5 ref. (Translated from "Termicheskiye naprazheniya i deformatsii ledyanogo ostrova deyfuyushchey stantsii Severnyy polyus-19," Okeanologiya, v. 13(6), 1973, p. 975-80.) [calculations based on ice temperature and salinity data]

B-254
Lerner, B.A.; Poliakova, T.V.; Popov, I.K. (1973)
HIGH FREQUENCY MICROSEISMIC OSCILLATIONS OF ICE
COVER. Soviet-Bloc Research in Geophysics,
Astronomy and Space, no. 310, Oct. 1973, p. 36-37.
[abstract of Russian article, "Statistical characteristics of high-frequency microseismic oscillations of the ice cover in the Arctic Basin,"
Avtomatizatsiya Nauchnogo-Issledovaniya Morey i
Okeanov. Simpozium, Chast' 1, 1972, p. 254-58]

B-255 *
Lewis, Edward L.; Lake, R.A. (1971)
SEA ICE AND SUPERCOOLED WATER. <u>Journal of Geo-physical Research</u>, v. 76(24), 1971, p. 5836-41.
Cliterature review and laboratory experiments suggest that existence of supercooled water below growing sea ice is temporary if it is there at all]

B-256
Lewis, Edward L.; Walker, E.R. (1970)
THE WATER STRUCTURE UNDER A GROWING SEA ICE SHEET.

Journal of Geophysical Research, v. 75(33), 1970,
p. 6836-45. [data illustrating seasonal changes in temperature and salinity profile beneath an annual sea ice cover]

B-257 *

Ling, Chi-Hai; Campbell, William J. (1976)
ANTISYMMETRIC STRESS FOR SEA ICE. AIDJEX Bulletin,
no. 33, Sept. 1976, p. 77-84. 14 ref.

B-258 *

Little, Edward M.; Allen, M.B.; Wright, F.F. (1972)

FIELD MEASUREMENT OF LIGHT PENETRATION THROUGH SEA ICE. Arctic, v. 25(1), 1972, p. 28-33. Fig.

B-259 *

Lofgren, Gary; Weeks, Wilford F. (1969)
EFFECT OF GROWTH PARAMETERS ON SUBSTRUCTURE
SPACING IN NaCl ICE CRYSTALS. CRREL Research
Report no. 195, Jan. 1969. 20p. NTIS: AD-687 280.
Leffect of growth velocity and solute concentration
on cellular substructure that develops in NaCl ice]

B - 260

Luchininov, V.S. (1968)

ELECTRICAL CHARACTERISTICS OF ICE. Soviet Physics,

Technical Physics, v. 13(3), 1968, p. 418-23.

(Translated from "Elektricheskiye kharakteristiki
1'da," Zhurnal Tekhnicheskoy Fiziki, v. 38(3),
1968, p. 565-72.) [study of electrical properties
of sea ice as a function of frequency and temperature]

B-261*

Määttänen, M. (1976)
ON THE FLEXURAL STRENGTH OF BRACKISH WATER ICE BY
IN SITU TESTS. (In: International Conference on
Port and Ocean Engineering under Arctic Conditions,
3rd, Proceedings. Held 11-15 Aug. 1975, Fairbanks,
Alaska. Institute of Marine Sciences, Univ. of
Alaska, 1976, p. 349-59.)

B-262*

McNeill, Duncan; Hoekstra, Pieter (1971)
IN-SITU MEASUREMENTS ON THE CONDUCTIVITY AND
SURFACE IMPEDANCE OF SEA-ICE AT VLF FREQUENCIES.
Copenhagen. Polyteknisk Laereanstalt. Laboratoriet
for Elektromagnetisk Feltteori. Report no. R105,
Dec. 1971. 19p. 5 ref. (Also in: Radio Science,
v. 8(1), Jan. 1973, p. 23-30.) Texperimental
program to measure in-situ values of the electrical
conductivity and surface impedance of sea ice at
VLF frequencies]

B-263

Mahrenholtz, O. (1966)

ZUR TRAGFÄHIGKEIT VON EISDECKEN (Load-bearing capacity of ice layers). Zeitschrift für Angewandte Mathematik und Mechanik, Bd. 46, Sonderheft, 1966, p. Tl70-73. In German. [computation of load-bearing capacity of ice layers]

B-264 *

Malmberg, Svend-Aage (1972)
ANNUAL AND SEASONAL HYDROGRAPHIC VARIATIONS IN THE EAST ICELANDIC CURRENT BETWEEN ICELAND AND JAN MAYEN. (In: Karlsson, T., ed. Sea Ice: Proceedings of an International Conference. Held 10-13 May 1971, Reykjavik. National Research Council, 1972, p. 42-54.) [discusses variations and relates to drift ice conditions in north Icelandic waters]

B-265

Malmberg, Svend-Aage (1969)
ASTAND SJAVAR MILLI ISLANDS OG JAN MAYEN I JUNI
1962 OG 1969 (Hydrographic conditions between
Iceland and Jan Mayen in June 1962 and 1969).
Aegir, v. 62(22), Dec. 1969, p. 404-08. 15 ref.
In Icelandic with English summary. [sea ice,
salinity, ice conditions, temperature effects,
drift, fish migration]

B-266

Malmberg, Svend-Aage (1969)
ASTAND SJAVAR MILLI ISLANDS OG JAN MAYEN OG HAFÍS
VID ISLAND (Temperature and salinity conditions
between Iceland and Jan Mayen and relationship with
pack ice occurrence in north Icelandic waters).

Aegir, v. 62(22), 1969, p. 410-13. In Icelandic
with English summary.

B-267#

Malmberg, Svend-Aage (1970)
HYDROGRAPHIC CHANGES IN THE WATERS BETWEEN ICELAND
AND JAN MAYEN IN THE LAST DECADE. <u>Jökull</u>, v. 19,
1970, p. 30-43. Cinfluence of salinity and temperature changes in East Icelandic current on drift
ice conditions in Icelandic waters]

B-268*

Martin, Patrick; Thorndike, Alan S. (1972) ACOUSTIC BOTTOM REFERENCING SYSTEM. AIDJEX Bulletin, no. 14, 1972, p. 59.

B-269 *

Martin, Seelye; Kauffman, Peter (1974)
THE EVOLUTION OF UNDER-ICE MELT PONDS, OR DOUBLE
DIFFUSION AT THE FREEZING POINT. Journal of
Fluid Mechanics, v. 64(3), 1974, p. 507-27.
NTIS: AD-785 321. (Abstract in: EOS, v. 53(11),
1972, p. 1011.) [describes experimental and
theoretical study modelling phenomenon observed
in summer Arctic]

B-270

Martin, Seelye (1971)
AN EXPERIMENTAL STUDY OF SOME CONVECTIVE MODELS
FOR NATURAL DESALINATION OF SEA ICE. Washington.
Univ. Final Report, Oct. 1971. 8p.
NTIS: AD-733 064. [growth of brine channels in sea ice; growth of stalactites under sea ice]

B-271

Martynova, V.A.; Spitsyn, V.A. (1974)
TEPLOVYE KONTRASTY ESTESTVENNOI VODNOLEDOVOSNEZHNOI POVERKHNOSTI I VOZMOZHNOST'
KOLICHESTVENNOI OTSENKI IKH PO DANNYM IZMERENII
IK METODAMI (Thermal contrasts in a natural
water-ice-snow surface and possibilities of their
quantitative evaluation from infrared data).
Arkticheskii i Antarkticheskii NauchnoIssledovatel'skii Institut. Trudy, v. 324, 1974,
p. 148-50. 2 ref. In Russian.

B-272

Maser, K.R. (1971)
DETERMINATION OF THE STRENGTH OF AN ICE SHEET FROM
SMALL SAMPLE DATA. (<u>In: Offshore Technology</u>
Conference, 3rd, Preprints, v. 2. Held in Houston,
Texas, 19-21 April 1971, p. 1187-94.) Lice sheets,
plasticity, strength prediction, sea ice, grain
size, load rates]

B-273
Masterson, D.M. (1974)
FLOATING ICE SHEETS. Northern Engineer, v. 6(3),
Fall 1974, p. 11-18. 14 fig., ref.

B-274
Mayer, Walter G. (1974)
DETERMINATION OF TRANSVERSE-WAVE VELOCITY IN
TRANSITION LAYER OF SEA ICE FROM REFLECTION OF
WATER-BORNE SOUND. <u>Journal of Geophysical</u>
Research, v. 79(6), 1974, p. 885-86. 7 ref.

B-275
Mayer, Walter G.; Diachok, O.I. (1973)
SCALE MODEL ULTRASONIC STUDY OF ARCTIC ICE.
Georgetown Univ. Dept. of Physics. Technical
Report, no. 1, Sept. 1973. 14p.
NTIS: AD-766 485. Esea ice, ultrasonic properties, sound transmission, sea ice, reflection, model tests, interfaces]

B-276
Mayer, Walter G. (1975)
SCALE MODEL ULTRASONIC STUDY OF ARCTIC ICE, FINAL
TECHNICAL REPORT 1 OCT. 1972-15 JAN. 1975,
Georgetown Univ. Dept. of Physics. Final Report,
1975. NTIS: AD-A004 249. [scale-model study of
sonic reflectivity, transmissivity and the
partition of energy upon sonic incidence at the
arctic ice cover]

B-277

Mayer, Walter G.; Behravesh, M.; Plona, T.J. (1974)

SONIC REFLECTIVITY FROM SEA-ICE/WATER INTERFACES.

Georgetown Univ. Dept. of Physics. Technical

Report no. 2, March 1974. 41p. NTIS: AD-775 655.

Treflectivity curves calculated for sea-ice/water boundaries in which the densities and sonic velocities in the two media are changed in increments]

B-278 *
Maykut, Gary A.; Grenfell, T.C. (1975)
THE SPECTRAL DISTRIBUTION OF LIGHT BENEATH FIRSTYEAR SEA ICE IN THE ARCTIC OCEAN. Limnology and
Oceanography, v. 20(4), July 1975, p. 554-63.
7 fig., ref. NTIS: AD-A017 413.

B-279
Mendel'son, V.L.; Kozlov, A.I.; Finkel'shtein, M.I. (1972)
INVESTIGATION OF SOME ELECTRODYNAMIC MODELS OF ICE (SHEETS USEFUL) IN RADAR-SOUNDING PROBLEMS.
Akademiya Nauk SSSR. Izvestiya. Atmospheric and Oceanic Physics, v. 8(4), 1972, p. 225-29. (Translated from "Issledovaniye nekotorykh elektrodinamicheskikh modeley l'da v zadachakh radiolokatsionnogo zondirovaniya," Akademiya Nauk SSSR. Izvestiya. Fizika Atmosfery i Okeana, v. 8(4), 1972, p. 396-402.) [method developed for estimating intensities of signals reflected from upper and lower interfaces of floating ice sheets, assuming a variety of models]

Merino, M.P. (1974)
INTERNAL SHEAR STRENGTH OF FLOATING FRAGMENTED ICE
COVERS. Iowa City, Univ. of Iowa, May 1974. 80p.
6 ref. M.S. thesis.

B-281
Metge, M.; Strilchuk, A.; Trofimenkoff, P. (1975)
ON RECORDING STRESSES IN ICE. (In: Frankenstein,
Guenther E., ed. International Symposium on Ice
Problems, 3rd, Proceedings. Held 18-21 Aug. 1975,
Hanover, N.H. International Assn. of Hydraulic
Research, 1975, p. 459-68. 7 ref.) In English
with French summary. [ice mechanics, stresses,
strains, temperature effects]

B-282 *
Michel, Bernard (1970)
ICE PRESSURE ON ENGINEERING STRUCTURES. CRREL
Monograph III-Blb, 1970. 71p. Graphs, tables,
85 ref. [summarizes the existing knowledge on
forces exerted by an expanding ice sheet, impact
forces of ice on structures, and vertical forces
exerted by ice on hydraulic structures, including
mathematical computations]

B-283
Milne, A.R.; Ganton, J.H.; McMillin, D.J. (1967)
AMBIENT NOISE UNDER SEA ICE AND FURTHER MEASUREMENTS OF WIND AND TEMPERATURE DEPENDENCE.

Acoustical Society of America. Journal, v. 41(2),
1967, p. 525-28. [letter; noise under shore-fast
ice related to wind and temperature changes, that
under moving ice is not so easily accounted for]

B-284
Milne, A.R. (1971)
PREDICTIONS OF TEMPERATURES IN SNOW-FREE SEA ICE
WITH HOURLY CHANGES IN ATMOSPHERIC HEAT FLUXES.
Canada. Defence Research Board. Defence Research
Establishment Pacific. Report, no. 71-3, 1971.
30p. [calculations made of temperatures vs. time
and depth in arctic ice with hourly atmospheric
heat fluxes as input data for April 1968]

Milne, A.R.; Brown, J.R. (1967)
REVERBERATION UNDER ARCTIC SEA-ICE. Acoustical
Society of America. Journal, v. 42(1), July 1967,
p. 78-82. Fig., 6 ref.

B-286
Milne, A.R. (1967)
SOUND PROPAGATION AND AMBIENT NOISE UNDER SEA ICE.
(In: Albers, V.M., ed. <u>Underwater Acoustics</u>, v. 2. N.Y., Plenum Press, 1967, p. 103-38.)
Leffects of characteristic of arctic seas and of ice cover]

B-287
Milne, A.R.; Ganton, J.H. (1965)
A STATISTICAL DESCRIPTION OF NOISE UNDER SHOREFAST SEA ICE IN WINTER. Canada. Defence Research
Board. Pacific Naval Laboratory. Report no. 65-1,
Jan. 1965. 23p. Map, 6 ref.

B-288
Milne, A.R. (1966)
STATISTICAL DESCRIPTION OF NOISE UNDER SHORE-FAST
SEA ICE IN WINTER. Acoustical Society of America.
Journal, v. 39(6), 1966, p. 1174-82. Eattempt to
relate field measurements of noise to wind action
and cracking origins]

B-289 *

Milne, A.R. (1972)

THERMAL TENSION CRACKING IN SEA ICE: A SOURCE OF UNDERICE NOISE. <u>Journal of Geophysical Research</u>, v. 77(12), 1972, p. 2177-92. Fig., 31 ref.

B-290

Milne, A.R. (1974)

WIND NOISE UNDER WINTER ICE FIELDS. <u>Journal of</u> <u>Geophysical Research</u>, v. 79(6), 1974, p. 803-09. 12 ref. [explains mechanism of noise production]

B-291

Mohaghegh, Mohammed M. (1973)
ANALYSIS OF THE FAILURE OF SEA ICE BEAMS. (In:
Offshore Technology Conference, 5th, Papers, v. 1.
Held in Houston, Texas, 30 April-2 May 1973,
p. I/727-I/732. Paper no. OTC 1809. 12 ref.)
Lice sheets, ice bearing capacity, ice plasticity,
ice deformation, ice loads, strain measurement]

B-292 *

Mohaghegh, Mohammed M. (1973)
DETERMINING THE STRENGTH OF SEA ICE SHEETS.
AIDJEX Bulletin, no. 18, 1973, p. 96-109. 4 fig.,
15 ref. [describes method for determining axial and bending strength]

B-293

Mohaghegh, Mohammad M. (1972)
PLASTIC ANALYSIS OF COULOMB PLATES AND ITS APPLICATION TO THE BEARING CAPACITY OF SEA ICE. Seattle, Wash., Univ. of Washington, 1972. 144p. Ph.D. thesis. Univ. Microfilm order no. 72-28636.

B-291

Mohaghegh, Mohammad M. (1972) STRENGTH OF SEA ICE SHEETS. <u>EOS</u>, v. 53(11), 1972, p. 1009. [abstract only]

B-295*

Nazintsev, Iu.L. (1973)
ISOSTATIC PHENOMENA ON PACK-ICE FLOES. (In: Yakovlev, G.N., ed. Studies in Ice Physics and Ice Engineering, v. 300. Jerusalem, Israel Program for Scientific Translations, 1973, p. 87-94. 3 ref.
NTIS: TT72-50005.) (Also CREL Translation no. 394, Aug. 1973. 14p. NTIS: AD-798 828.) (Translated from "Izostaticheskie yavleniya na dreyfuyushchikh ledyanykh polyakh," Arkticheskii i Antarkticheskii Nauchno-Issledovatel skii Institut. Trudy, v. 300, 1971.) Isea ice, ice floes, isostasy, ice plasticity, ice elasticity, ice cover thickness, ice melting]

B-296

Nazintsev, Iu.L. (1974)
KOLICHESTVENNYYE SOOTNOSHENIYA V FAZOVOM SOSTAVE
MORSKOGO L'DA (Quantitative relations in phase
composition of sea ice). Problemy Arktiki i
Antarktiki, v. 45, 1974, p. 62-67. In Russian.
Lice physics, salinity and thermal properties]

B-297

Nazintsev, Iu.L.; Panov, V.V. (1975)
TEPLOFIZICHESKIE KHARAKTERISTIKI MORSKOGO L'DA
(Thermal characteristics of sea ice). Arkticheskii
i Antarkticheskii Nauchno-Issledovatel'skii
Institut. Trudy, v. 317, 1975, p. 172-82. 14 ref.
In Russian.

B-298 *

Nelson, Richard D. (1976)
INTERNAL STRESS MEASUREMENTS IN ICE SHEETS USING EMBEDDED LOAD CELLS. (In: International Conference on Port and Ocean Engineering under Arctic Conditions, 3rd, Proceedings. Held 11-15 Aug. 1975, Fairbanks, Alaska. Institute of Marine Science, Univ. of Alaska, 1976, p. 361-73.)

B-299

Nelson, Richard D. (1974)
MEASUREMENTS OF TIDE- AND TEMPERATURE-GENERATED
STRESSES IN SHOREFAST SEA ICE. (In: Reed, John
C.; Sater, J.E., ed. The Coast and Shelf of the
Beaufort Sea. Proceedings of a symposium held in
San Francisco, 7-9 Jan. 1974. Arlington, Va.,
Arctic Institute of North America, 1974, p. 195204.)

B-300

Nelson, Richard D.; Sackinger, William M. (1976) STRESSES IN SEA ICE. (In: American Society of Mechanical Engineers Joint Petroleum Mechanical Engineering and Pressure Vessels and Piping Conference, Mexico City, 19-24 Sept. 1976.)

B-30

Nelson, Richard D.; Tauriainen, M.J.; Borghorst, J. (1972)
TECHNIQUES FOR MEASURING STRESS IN SEA ICE. Univ. of Alaska, Institute of Arctic Environmental Engineering, 1972.

B-302

Neshyba, Steve; Neal, Victor T. (1971)
TEMPERATURE AND CONDUCTIVITY MEASUREMENTS UNDER ICE
ISLAND T-3. <u>Journal of Geophysical Research</u>,
v. 76(33), Nov. 1971, p. 8107-20. Isalinity
variations, temperature profiles, ice islands,
vertical profiles]

B-303 *

Nevel, Donald Eugene (1970)
CONCENTRATED LOADS ON PLATES. CRREL Research
Report no. 265, March 1970. 8p. 11 ref.
NTIS: AD-703 876. Canalysis (mathematics), ice
bearing capacity, elastic properties, loads
(forces)]

B-304

Nevel, Donald Eugene (1976)

CREEP THEORY FOR A FLOATING ICE SHEET. Hanover,
N.H., Dartmouth College, 1976. 110p. Ph.D.
thesis. Univ. Microfilm order no. 76-23966.
(Also CRREL Special Report no. 76-4, June 1976.
112p. NTIS: AD-A026 122.)

B-305

Nevel, Donald Eugene; Perham, Roscoe E.; Hogue, Gary B. (1972) ICE FORCES ON VERTICAL PILES. Hanover, N.H., Cold Regions Research and Engineering Laboratory, 1972. 11p. NTIS: AD-750 358. [limiting force level; failure process in ice]

B-306 *

Nevel, Donald Eugene (1970)
MOVING LOADS ON A FLOATING ICE SHEET. CRREL
Research Report no. 261, May 1970. 13p. 10 ref.
NTIS: AD-707 923.

B-307 *
Nevel, Donald Eugene (1966)
TIME DEPENDENT DEFLECTION OF A FLOATING ICE SHEET.
CRREL Research Report no. 196, July 1966. 16p.
7 fig., 12 ref. NTIS: AD-638 717.

B-308 *
Nevel, Donald Eugene (1970)
VIBRATION OF A FLOATING ICE SHEET. CRREL
Research Report no. 281, Aug. 1970. 9p.
NTIS: AD-712 995. (Also in: Canada. National
Research Council. Associate Committee on Geotechnical Research. Technical Memorandum, no. 98,
Nov. 1970, p. 57-65.) [develops solution for
vibration of elastic plate floating on water]

B-309 *
Niedrauer, Terren M. (1977)
BRINE DRAINAGE AND CONVECTION IN YOUNG SEA ICE.
Washington. Univ. Dept. of Atmospheric Sciences.
Scientific Report no. 15, July 1977. 67p.

B-310
Nipcon, P.; Osterkamp, T.E.; Weller, Gunter E.
(1971)
MEASUREMENTS OF LIGHT TRANSMISSION IN SHOREFAST
ICE. (In: Science in Alaska: Alaska Science
Conference, 22nd, Proceedings. Held 17-19 Aug.
1971, in College, Alaska, 1971, p. 122.) [abstract
only; measurements made with photocells in core
holes]

B-311
Novikov, Iu.R. (1973)
PRIBOR DLYA AVTOMATICHESKOGO OPREDELENIYA
SPLOCHENNOSTI L'DA (An instrument for automatic determination of ice cohesion). Arkticheskii i Antarkticheskii Nauchno-Issledovatel'skii Institut.
Trudy, v. 307, 1973, p. 183-86. In Russian.
Ifloating ice]

Numrich, S.K. (1974)

LOW-FREQUENCY SOUND PROPAGATION IN THE MARGINAL ICE

ZONE OF THE GREENLAND SEA. Acoustical Society of

America. Journal, v. 56(Suppl. S-50), Fall 1974.

[abstract only; acoustic measurements, hydrophones,
sound propagation, sound sources, sound transmission, towed instruments]

B-313 *
Nye, John F. (1976)
COORDINATE SYSTEM FOR THE TWO-DIMENSIONAL STRESS
AND STRAIN-RATE AND ITS APPLICATION TO THE DEFORMATION OF SEA ICE. AIDJEX Bulletin, no. 33, Sept. 1976, p. 131-43. 2 ref.

B-314 *
Nye, John F. (1976)
DISCLINATIONS AND CATASTROPHES IN THE VECTOR AND
TENSOR FIELDS OF SEA ICE. AIDJEX Bulletin, no. 33,
Sept. 1976, p. 105-29. 7 ref. [pack ice, mathematical models, vector analysis, tensor analysis]

B-315 *
Nye, John F. (1975)
DISCONTINUITIES IN THE AIDJEX MODEL. AIDJEX
Bulletin, no. 28, 1975, p. 119-26. Ref.

B-316 *
Nye, John F. (1973)
THE MEANING OF TWO-DIMENSIONAL STRAIN-RATE IN A
FLOATING ICE COVER. <u>AIDJEX Bulletin</u>, no. 21, 1973,
p. 9-17. Esets up definition of strain and then
seeks how what is actually measured relates to
defined quantity]

B-317 *
Nye, John F. (1973)
THE PHYSICAL MEANING OF TWO-DIMENSIONAL STRESSES
IN A FLOATING ICE COVER. <u>AIDJEX Bulletin</u>, no. 21,
1973, p. 1-8. Ediscusses how to relate twodimensional stresses in models to real threedimensional ones]

B-318
Offenbacher, E.L.; Roselman, I.C. (1971)
HARDNESS ANISOTROPY OF SINGLE CRYSTALS OF ICE IH.
Nature, Physical Science, v. 234(49), Dec. 1971,
p. 112-13. [hardness of both basal and prismatic plane of ice has been measured between -5 and -12°C]

B-319 *
Ono, Nobuo (1976)
ARCTIC SEA ICE RESEARCH, PART III: MEASUREMENTS OF
STATE OF THERMAL STRESS INDUCED IN SURFACE LAYER OF
SEA ICE COVER. Teion Kagaku, Series A, no. 34,
1976, p. 221-26. 2 ref. In Japanese with English
summary.

B-320
Ono, Nobuo (1965)
KAIHYO NO NETSU NO SEISHITSU NO KENKYO, I: USU I
TÖHYO NO NETSU DENDORITSU NO SOKUTEI (Thermal
properties of sea ice, I: Measurements of the
thermal conductivity of young winter ice). Teion
Kagaku, Series A, no. 23, 1965, p. 167-76. In
Japanese with English summary.

B-321
Ono, Nobuo (1965)
KAIHYŌ NO NETSU NO SEISHITSU NO KENKYŪ, II:
FUKINSHITSUNA HYŌSŌ NO K/CP NO ATAI O MOTOMERU
(Thermal properties of sea ice, II: A method for
determining the K/cp-value of a non-homogeneous
ice sheet). Teion Kagaku, Series A, no. 23, 1965,
p. 177-83. In Japanese with English summary.

B-322
Ono, Nobuo (1966)
KAIHYO NO NETSUTEKI SEISHITSU NO KENKYO, III:
KAIHYO NO HINETSU NI TSUITE (Thermal properties of sea ice, III: On the specific heat of sea ice).
Teion Kagaku, Series A, no. 24, 1966, p. 249-58.
In Japanese with English summary. [two methods of calculating specific heat]

B-323 * Ono, Nobuo (1967) SPECIFIC HEAT AND HEAT OF FUSION OF SEA ICE. (In: Oura, Hirobumi, ed. Physics of Snow and Ice: Proceedings of the International Conference on Low Temperature Science, v. 1, part 1. Sapporo, Institute of Low Temperature Science, Hokkaido Univ., 1967, p. 599-610. 8 ref. In English.) (Also "Udel'naia teploemkost' i teplota plavleniia morskogo l'da," <u>Eksperimental'nye Issledovaniia</u> Protsessov Teploobmena v Merzlykh Gornykh Prodakh (Experimental studies of heat transfer processes in frozen rocks). Moscow, Nauka, 1972, p. 52-60. In Russian.) [deduction of values on basis of thermal and phase equilibrium; laboratory tests to see whether such equilibrium is established, and with what time-lag]

B-324 *

Ono, Nobuo; Tanuma, Kunio (1973)
STRAIN MEASUREMENTS ON PACK-ICE FLOW WITH INFRARED
DISTANCER. Teion Kagaku, Series A, no. 31, 1973,
p. 221-29. 6 fig., 5 ref. In Japanese with
English summary.

B-325
Ono, Nobuo (1975)
THERMAL PROPERTIES OF SEA ICE, PART 4: THERMAL
CONSTANTS OF SEA ICE. <u>CRREL Translation</u> no. 467,
Jan. 1975. 19p. NTIS: AD-B000 929. (Translated
from <u>Toion Kagaku</u>, <u>Series A</u>, no. 26, 1968,
p. 329-49.)

B-326
OPERATION TANQUARY ELLESMERE ISLAND, N.W.T.
1963-1966. Canada. Dept. of Energy, Mines and
Resources. Canadian Oceanographic Data Centre.
Data Record Series, no. 13, 1969. 152p. 28 ref.
Imeteorological data, salinity, statistical data, oceanography, traverses]

B-327 Ostoich, G. (1972) THE THERMAL CONDUCTIVITY OF SALINE ICE. Montreal, Canada, McGill Univ., 1972. M.S. thesis.

B-328 *
Oura, Hirobumi, ed. (1967)
PHYSICS OF SNOW AND ICE: PROCEEDINGS OF THE
INTERNATIONAL CONFERENCE ON LOW TEMPERATURE
SCIENCE, v. 1, part 1. Sapporo, Institute of Low
Temperature Science, Hokkaido Univ., 1967. 711p.
[papers presented at the meeting held in Sapporo, 14-19 Aug. 1966]

B-329
Outcalt, S.I. (1973)
SIMULATION OF THE DIURNAL SURFACE TEMPERATURE
CONTRAST IN SEA ICE AND TUNDRA TERRAIN. Archiv
fur Meteorologie, Geophysik und Bioklimatologie,
Series B, v. 21(2-3), 1973, p. 147-56. 9 ref. In
English with German summary. [environment
simulation, climate, thermal analysis, temperature
variations, tundra terrain, active layer thickness]

B-330
Paige, R.A.; Kennedy, R.A. (1967)
STRENGTH STUDIES OF SEA ICE: EFFECTS OF LOAD RATE
ON RING TENSILE STRENGTH. U.S. Naval Civil
Ergineering Laboratory. Technical Report
no. R-545, Oct. 1967. 28p. 13 fig., 1 table,
12 ref. NTIS: AD-659 298. [sea ice, load
carrying capacity]

B-331
Panfilov, D.F. (1966)
ANALYSIS OF THE BEARING CAPACITY OF AN ICE COVER
TAKING INTO CONSIDERATION ITS NONHOMOGENEITY WITH
HEIGHT. Izvestiya Vuzov, Stroitel'stvo i
Arkhitektura, no. 2, 1966. In Russian.

B-332
Panfilov, D.F. (1972)
APPROXIMATE FORMULAS FOR THE DETERMINATION OF THE CARRYING CAPACITY OF ICE. U.S. Army. Foreign Science and Technology Center, 1972. 12p.
NTIS: AD-765 968. (Translated from "Priblizhennye formuly dlya opredeleniya nesushchei sposobnosti lda," Koordinatsionnykh Soveshchanii po Gidrotekhnike. Trudy, no. 10, 1964.) [rigorous calculation of the carrying capacity of ice based on the theory of elastic foundation]

B-333
Panfilov, D.F. (1970)
BENDING OF A FLOATING ICE STRIP SUBJECTED TO LOCAL
LOADS NEAR THE EDGE. <u>Izvestiya Vuzov</u>,
Stroitel'stvo i Arkhitektura, no. 1, 1970. In
Russian.

B-334
Panfilov, D.F. (1966)
BENDING OF THE INFINITE ICE STRIP WHICH IS
SUBJECTED TO A LOAD OF SHORT DURATION. <u>Izvestiya</u>
Vuzov, Stroitel'stvo i Arkhitektura, no. 12, 1966.
In Russian.

B-335
Panfilov, D.F. (1970)
CALCULATING ICE COVER STRENGTH. <u>Izvestiya Vuzov</u>,
Stroitel'stvo i Arkhitektura, no. 6, 1970. In
Russian.

B-336
Panfilov, D.F. (1970)
THE CHANGE OF THE BEARING CAPACITY OF AN ICE COVER
DUE TO LOADS OF LONG DURATION. <u>Izvestiya Vuzov</u>,
Stroitel'stvo i Arkhitektura, no. 3, 1970. In
Russian.

B-337
Panfilov, D.F. (1965)
ON CREEP DEFORMATIONS OF ICE. Koordinacionnykh
Soveshchenii po Gidrotekhnike. Trudy, v. 23.
Moscow/Leningrad, Izdatelstvo Energia, 1965. In
Russian.

B-338
Panin, G.N. (1967)
VLIYANIYE SOLENOSTI NA PROCHNOST' L'DA (Influence of salinity on ice strength). Moscow. Univ.
Vestnik. Seriya 5: Geografiya, v. 22(5), 1967, p. 108-11. In Russian.

B-339
Paquette, R.G.; Bourke, R.H. (1976)
OCEANOGRAPHIC INVESTIGATION OF THE MARGINAL SEAICE ZONE OF THE CHUKCHI SEA, MIZPAC 1974. FINAL
REPORT, 10 JUNE 1974-30 JUNE 1975. Monterey,
Calif., U.S. Naval Postgraduate School, 1976.
129p. NTIS: AD-A025 854.

B-340
Paren, J.G.; Walker, J.C.F. (1971)
INFLUENCE OF LIMITED SOLUBILITY ON THE ELECTRICAL
AND MECHANICAL PROPERTIES OF ICE. Nature,
Physical Science, v. 230(12), March 1971, p. 77-79.
Ref. [at low temperatures, the hydrated salts in
polar ices have negligible dielectric loss]

B-341 *
Parmerter, R. (1974)
DIMENSIONLESS STRENGTH PARAMETERS FOR FLOATING ICE SHEETS. AIDJEX Bulletin, no. 23, 1974, p. 83-95.
(Also in: International Conference on Port and Ocean Engineering under Arctic Conditions, 2nd, Proceedings. Held 27-30 Aug. 1973, Reykavik.
Univ. of Iceland, 1974, p. 490-501.) Iceluations governing floating ice sheet subjected to vertical loading are studied in dimensionless form; more complex problems in which in-plane forces interact through vertical deformations to create additional leading as in rafting]

B-342
Pekhovich, A.I.; Zhidkikh, V.M.; Shatalina, I.N. et al (1975)
CONTROL OF THE THICKNESS AND STRENGTH OF THE ICE COVER. (In: Prankenstein, Guenther E., ed. International Symposium on Ice Problems, 3rd, Proceedings. Held 18-21 Aug. 1975, Hanover, N.H. International Assn. of Hydraulic Research, 1975, p. 487-98. 2 ref.) [ice growth, ice strength, ice cover thickness, heat transfer, temperature control]

B-343
Persidsky, M.D.; Richards, V. (1965)
NEW APPROACHES IN MEASURING THE LINEAR RATE OF ICE
CRYSTALLIZATION IN WATER AND AQUEOUS SOLUTIONS.
New York Academy of Sciences. Annals, v. 125(2),
1965, p. 677-88. Graphs, 17 ref. [design of an
instrument for measuring the velocity of
crystallization]

B-344 *
Peschanskii, I.S.; Chikovskii, S.S. (1973)
O FIZIKO-MEKHANICHESKIKH SVOYSTVAKH LEDYANOGO
POKROVA MOREY KARSKOGO I LAPTEVYKH (On the
mechanical properties of ice cover in the Kara and
Laptev Seas). Akademiya Nauk SSSR. Institut
Geografii. Materialy Glyatsiologicheskikh
Issledovaniy. Khronika, Obsuzhdeniya, no. 21,
1973, p. 149-53. In Russian with English summary.

B-345 *
Peschanskii, I.S. (1973)
STATIC PRESSURE OF SEA ICE. (In: Yakovlev, G.N., ed. Studies of Ice Physics and Ice Engineering, v. 300. Jerusalem, Israel Program for Scientific Translations, 1973, p. 1-4. 2 fig.
NTIS: TT72-50005.) (Also CRREL Translation no. 404, Aug. 1973. &p. NTIS: AD-769 727.)

B-346 *
Petrov, I.G. (1971)
DIVISION OF THE ARCTIC MARINE ICE COVER INTO
REGIONS ACCORDING TO ICE STRUCTURE. (In: Yakovlev,
G.N., ed. Studies in Ice Physics and Ice Engineering, v. 300. Jerusalem, Israel Program for
Scientific Translations, 1971, p. 33-45. 7 fig.
NTIS: TT72-50005.)

B-347
Peyton, Harold R. (1968)
ICE AND MARINE STRUCTURES, PART 2: SEA ICE PROP-ERTIES. Ocean Industry, v. 3(9), 1968, p. 59-65.
Graphs, 13 ref. [geometric model of the growth of ice indicating the entrapment of brine between platelets]

B-348 *
Peyton, Harold R. (1966)
SEA ICE STRENGTH. Alaska. Univ. Geophysical
Institute. Final Report no. UAG R-182, Dec. 1966.
274p. Fig., 48 ref. NTIS: AD-653 883. (Also
Fairbanks, Univ. of Alaska, 1967. 270p. Ph.D.
thesis.) [ice failure, sea ice]

B-349*
Peyton, Harold R. (1968)
SEA-ICE STRENGTH: EFFECTS OF LOAD RATES AND SALT REINFORCEMENT. (In: Sater, J.E., ed. Arctic Drifting Stations: A Report on Activities Supported by the Office of Naval Research. Proceedings of a symposium held 12-15 April 1966 in Warrenton, Va. Washington, D.C., Arctic Institute of North America, 1968, p. 197-216.)

B-350
PIER MEASURES ICE PRESSURES. Engineering News-Record, v. 179(24), Dec. 1967, p. 34. 2 fig. Lice pressure, ice load recorders]

B-351
Pounder, Elton R.; Langleben, M.P. (1968)
ACOUSTIC ATTENUATION IN SEA ICE. (In: I.A.S.H.
Commission of Snow and Ice. Reports and Discussions. International Assn. of Scientific Hydrology, Publication no. 79, 1968, p. 161-69.
NTIS: AD-690 437.) (Also McGill Univ. McDonald Physics Laboratory. Ice Research Project.
Report S-14, June 1968. 18p. NTIS: AD-679 627.)
Claboratory and field measurements in frequency range 10-500 kHz]

B-352
Pounder, Elton R.
HIGH FREQUENCY AUDIO ABSORPTION IN SEA ICE. U.S.
Office of Naval Research Code 468, April 1966.
Unpublished report.

B-353
Pounder, Elton R.; LeBlanc, A. (In press)
ICE WATER STRESS AT STATION SNOW BIRD, AIDJEX.
Presented at Symposium on Sea Ice Processes and
Models, Seattle, Univ. of Washington, 6-9 Sept.
1977, sponsored by ICSI and AIDJEX.

B-354 *

Pounder, Elton R. (1965)

PHYSICS OF ICE. Oxford, Pergamon Press, 1965.

151p. [mechanical, thermal, electrical properties and crystallography of pure and sea ice; formation and growth of an ice cover; ice drift and ice control]

B-355

Pounder, Elton R. (1969)
STRENGTH AND GROWTH RATES OF SEA ICE. (In: Ice
Seminar. Held at Calgary, Alberta, in 1968.
Canadian Institute of Mining and Metallurgy,
Special Volume no. 10, 1969, p. 73-76. Graph,
tables, 4 ref.)

B-356

Prentiss, David; Davis, Edward; Kutschale, Henry (1965)
NATURAL AND MAN-MADE ICE VIBRATIONS IN THE CENTRAL

NATURAL AND MAN-MADE ICE VIBRATIONS IN THE CENTRAL ARCTIC OCEAN IN THE FREQUENCY RANGE FROM 0.1 TO 100 CPS. Columbia Univ. Lamont Geological Observatory. Technical Report, no. 4, June 1965. 54p. 42 fig., 5 ref.

B-357 *

Pritchard, Robert S. (197h) ELASTIC STRAIN IN THE AIDJEX SEA ICE MODEL. <u>AIDJEX</u> <u>Bulletin</u>, no. 27, 1974, p. 45-62. 4 fig., ref.

B-358 *

Pritchard, Robert S. (1976)
ESTIMATE OF THE STRENGTH OF ARCTIC PACK ICE.
AIDJEX Bulletin, no. 34, Dec. 1976, p. 94-113.
3 ref. [pack ice, ice strength, ice models]

B-359

Proskuriakov, B.V.; Berdennikov, V.P. (1971)
MENTOD OPREDELENIIA NAPRIAZHENII LEDIANOGO POKROVA
I OPYT EGO PRIMENENIIA (Method of determining
stresses in ice cover and its application).
Gosudarstvennyi Gidrologicheskii Institut. Trudy,
v. 184, 1971, p. 3-22. 3 ref. In Russian.

B-360

Pruppacher, Hans R. (1967)
SOME RELATIONS BETWEEN THE STRUCTURE OF THE ICESOLUTION INTERFACE AND THE FREE GROWTH RATE OF ICE
CRYSTALS IN SUPERCOOLED AQUEOUS SOLUTIONS. Journal
of Colloid and Interface Science, v. 25(2), Oct.
1967, p. 285-94. Fig., ref. [experimental method
devised to determine the rate at which ice crystals
grow freely in supercooled water and in dilute
aqueous solutions of various salts]

B-361 *

Ramseier, René O. (1972)
FORMATION OF PRIMARY ICE LAYERS. (In: I.A.H.R. Symposium on Ice and Its Action on Hydraulic
Structures, 2nd, Proceedings. Held in Leningrad, 26-29 Sept. 1972. Leningrad, International Assn. of Hydraulic Research, 1972, Paper 3.1. 8p.)
Ireviews effects of water temperature and current on primary ice crystal formation]

B-362
Reeh, Niels (1970)
THERMAL STRESS IN A VISCO-ELASTIC PLATE IN SIMPLE EXTENSION. Denmark. Technical Univ. Danish Center for Applied Mathematics and Mechanics.
Report no. 7, 1970. 19p. Lanalysis of temperature variations in plate, and analysis of internal stress caused by those variations, applied to natural ice covers]

B-363
Reismann, Herbert; Lee, Yu-Chang (1968)
DYNAMICS OF A FLOATING ICE SHEET. Journal of
Hydronautics, v. 2(2), April 1968, p. 108-11.
7 fig., 1 table, 7 ref. [surface loading, plate theory, floating ice]

B-364

Rhoads, E.M. (1973)
ICE CROSSINGS. Northern Engineer, v. 5(1), 1973, p. 19-24. [techniques developed for improving upon the natural freezing process to increase the capacity and duration of ice crossings]

B-365 *

Richardson, Charles; Keller, E.E. (1966)
THE BRINE CONTENT OF SEA ICE MEASURED WITH A
NUCLEAR MAGNETIC RESONANCE SPECTROMETER. Journal
of Glaciology, v. 6(43), 1966, p. 89-100. 5 fig.,
19 ref.

B-366 *

Richardson, Charles (1976)
PHASE RELATIONSHIPS IN SEA ICE AS A FUNCTION OF
TEMPERATURE. Journal of Glaciology, v. 17(77),
1976, p. 507-19. 12 ref. In English with
French and German summaries. [phase transformations, salt ice, brines, nuclear magnetic
resonance, water temperature]

B-367

Riehl, N. et al (1969)
PHYSICS OF ICE. New York, Plenum Press, 1969.

B - 368

Rose, G.D.; Masterson, D.M.; Friesen, C.E. (1975)
SOME MEASUREMENTS OF LATERALLY-LOADED ICE SHEETS.

(In: Frankenstein, Guenther E., ed. International Symposium on Ice Problems, 3rd, Proceedings. Held 18-21 Aug. 1975, Hanover, N.H. International Assn. of Hydraulic Research, 1975, p. 555-66. 3 ref.) [ice deformation, ice strength, static loads, ice elasticity]

B-369 *

Ross, Bernard (1967)
PENETRATION AND FRACTURE OF SEA ICE DUE TO IMPACT
LOADING. (In: Oura, Hirobumi, ed. Physics of
Snow and Ice: Proceedings of the International
Conference on Low Temperature Science, v. 1, part
1. Sapporo, Institute of Low Temperature Science,
Hokkaido Univ., 1967, p. 499-521. 13 ref.)
Creports on studies to explore the possibility of
air-dropping scientific instrumentation packages
in remote ice-covered regions of the Arctic for
oceanographic research

B-370
Ross, Bernard; Hanagud, S. (1969)
PENETRATION STUDIES OF ICE WITH APPLICATION TO
ARCTIC AND SUBARCTIC WARFARE. Stanford Research
Institute. Report, Sept. 1969. 526p. 103 ref.
NTIS: AD-861 771L.

B-371
Ross, Bernard (1967)
PENETRATION STUDIES OF ICE WITH APPLICATION TO
ARCTIC AND SUBARCTIC WARFARE, PHASE II STUDY.
Stanford Research Institute. Report NWRC-3072,
May 1967. 168p. 33 ref. NTIS: AD-817 598L.
[penetration tests, projectile penetration, impact
tests, ice cover thickness, temperature factors,
mathematical models, computer applications]

B-372
Ross, Bernard; Hanagud, S.; Sidhu, G. (1971)
PENETRATION STUDIES OF ICE WITH APPLICATION TO
ARCTIC AND SUBARCTIC WARFARE, PHASE IV. Stanford
Research Institute. Report, April 1971. 68p.
18 ref. NTIS: AD-736 633. Eprojectile
penetration, impact tests, stress analysis, snow

cover effect, ice structure, computer programs]

B-373
Ross, Bernard (1969)
PERFORATION OF THE ARCTIC SEA-ICE COVER BY
PROJECTILE IMPACT. <u>Journal of Hydronautics</u>,
v. 3(3), July 1969, p. 115-21. 5 fig., 2 tables,
18 ref. (Also abstract in: <u>American Geographical Union</u>. <u>Transactions</u>, v. 49(1), March 1968,
p. 219.) [in situ measurements, penetration, ice cover, mechanical properties]

B-374 *
Ryvlin, A.Ia. (1976)
FIELD ANALYSIS OF PHYSICOMECHANICAL PROPERTIES OF
ICE COVER. CRREL Translation no. 539, Aug. 1976,
p. 204-09. NTIS: AD-A030 818. (Translated from
"Naturnye issledovaniia fiziko-mekhanicheskikh
svoistv ledianogo pokrova," Arkticheskii i
Antarkticheskii Nauchno-Issledovatel'skii Institut.
Trudy, v. 326, 1975, p. 205-09.) Lice physics, ice
strength, ice elasticity, ice navigation, ice
breaking, ice bearing capacity]

B-375
Ryvlin, A.Ia. (1974)
METOD PROGNOZIROVANIYA PREDELA PROCHNOSTI
LEDYANOGO POKROVA NA IZGIB (A method of forecasting ice cover bending strength). Problemy
Arktiki i Antarktiki, v. 45, 1974, p. 79-86. In
Russian.

B-376
Sackinger, William M.; Byrd, Robert C. (1973)
BACKSCATTER MILLIMETER WAVES FROM SNOW, ICE AND SEA
ICE. Alaska. Univ. Institute of Arctic Environmental Engineering. Report 7207, 1973. 73p.
NTIS: AD-758 071. [measurements of complex
permittivity of sea ice as function of temperature
and salinity for frequency range 26-40 GHz]

B-377
Sala, I.; Olkkonen, E. (1971)
ON THE VISCO-ELASTIC PROPERTIES OF ICE AND WOOD.
Geophysica, v. 11(2), 1971, p. 249-60.

B-378
Savel'ev, B.A. (1972)
MANUAL FOR THE STUDY OF THE PROPERTIES OF ICE.
Washington, D.C., Arctic Institute of North
America, April 1972. 287p. NTIS: AD-741 870.
(Translated from Rukovodstvo po Izuchenyu Svoistv
Lda. Moscow, 1963.) [methods for studying the
structure of ice and snow, salinity and brine in
ice]

B-379
Savel'ev, B.A. (1973)
STRUCTURE, COMPOSITION AND PROPERTIES OF ICE COVER
ON MARINE AND FRESH WATER BODIES. U.S. Army.
Foreign Science and Technology Center. Technical
Translation HT-23-50-72, April 1973. 553p.
NTIS: AD-765 896. (Translated from Stroenie,
Sostav i Svoistva Ledyanogo Pokrova Morskikh i
Presnykh Vodoemov. Moscow, 1963. 541p.)
[structural properties, thermal properties,
chemical properties, porosity, salinity, hardness,
thickness, melting, freezing]

B-380 *
Schwarz, J.; Weeks, Wilford F. (1977)
ENGINEERING PROPERTIES OF SEA ICE. (In: Environmental Assessment of the Alaskan Continental Shelf, v. 4. Boulder, Colo., Environmental Research Laboratories, 1977, p. 142-224. 109 ref.)

B-381
Schwarz, J. (1975)
ON THE FLEXURAL STRENGTH AND ELASTICITY OF SALINE ICE. (In: Frankenstein, Guenther E., ed. International Symposium on Ice Problems, 3rd, Proceedings. Held 18-21 Aug. 1975, Hanover, N.H. International Assn. of Hydraulic Research, 1975, p. 373-86. 6 ref.) [salt ice, brines, flexural strength, ice elasticity, ice temperature]

B-382 *
Schwarz, J.; Miloh, T. (1972)
ON THE TIME DEPENDENT TEMPERATURE VARIATION WITHIN ICE SHEETS. (In: I.A.H.R. Symposium on Ice and Its Action on Hydraulic Structures, 2nd, Proceedings. Held in Leningrad, 26-29 Sept. 1972.
Leningrad, International Assn. for Hydraulic Research, 1972, p. 262-69. 10 ref.) In English with French summary. [ice sheets, ice temperature, ice thermal]

B-383 *
Seidensticker, R.G. (1966)
COMMENT ON PAPER BY P. HOEKSTRA, T.E. OSTERKAMP,
AND W.F. WEEKS, "THE MIGRATION OF LIQUID INCLUSIONS IN SINGLE ICE CRYSTALS." <u>Journal of Geophysical Research</u>, v. 71(8), April 1966, p. 218081. 9 ref.

B-384
Serikov, M.I. (1975)
GRUZOPOD' 'YEMNOST' L'DA I OPREDELENIYE USULIY,
RAZRUSHAYUSHCHIKH LEDYANOY POKROV (Load-carrying
capacity of ice and determination of its breaking
strength). Problemy Arktiki i Antarktiki, v. 46,
1975, p. 128-30. In Russian.

B-386
Shamont'ev, V.A. (1967)
O VLIYANII ZIMNIKH GIDROLOGICHESKIKH USLOVIY NA
NEKOTORYYE ELEMENTY GIDROLOGICHESKOGO REZHIMA
CHUKOTSKOGO MORYA V NAVIGATSIONNOM SEZONE (Influence of winter hydrological conditions on certain elements of the hydrological regime of the Chukchi
Sea in the navigation season). Okeanologiya,
v. 7(3), 1967, p. 450-56. In Russian. [effect on ice cover]

B-387 *
Shapiro, Lewis H.; Hoskins, E.R. (1976)
THE USE OF FLATJACKS FOR THE IN SITU DETERMINATION
OF THE MECHANICAL PROPERTIES OF SEA ICE. (In:
International Conference on Port and Ocean
Engineering under Arctic Conditions, 3rd, Proceedings. Held 11-15 Aug. 1975, Fairbanks, Alaska.
Institute of Marine Science, Univ. of Alaska, 1976,
p. 417-25.)

B-388 *
Shaver, Ralph; Hunkins, Kenneth L. (1965)
GEOPHYSICAL STUDIES OF THE CHUKCHI CAP AREA OF THE
ARCTIC OCEAN. American Geophysical Union. Transactions, v. 46(1), 1965, p. 70. [abstract only]

B-389
Shesteperov, I.A. (1970)
OBSERVATIONAL VERIFICATION OF TSURIKOV'S FORMULA.
Oceanology, v. 9(4), March 1970, p. 502-04.
(Translated from "Proverka formuly Tsurikova poresul'tatam nabliudenii," Okeanologiya, v. 9(4),
July/Aug. 1969, p. 616-18.)

B-390
Shpaikher, A.O. (1976)
KOLICHESTVO PRESNOI VODY V MORSKIKH L'DAKH
POLIARNYKH OBLASTEI ZEMNOGO SHARA (Amount of fresh
water in polar sea ice). Arkticheskii 1
Antarkticheskii Nauchno-Issledovatel'skii Institut.
Trudy, v. 323, 1976, p. 168-77. 21 ref. In
Russian. [ice composition, ice salinity]

B-391
Shpaikher, A.O. (1974)
ZAPASY PRESNOY VODY V MORSKIKH L'DAKH (Reserves of fresh water in sea ice). (<u>In: Mirovoy Vodnyy Balans i Vodnyye Resursy Zemli</u>. Leningrad, Gidrometeoizdat, 1974, p. 557-60.) In Russian.

B-392 *
Shvaishtein, Z.I. (1973)
EXPERIMENTAL STUDIES IN AN ICE-RESEARCH LABORATORY.
(In: Yakovlev, G.N., ed. Studies in Ice Physics and Ice Engineering, v. 300. Jerusalem, Israel Program for Scientific Translations, 1973, p. 16-25. 3 ref. NTIS: TT72-50005.) (Translated from "Eksperimental nye raboty v ledoissledovatel skoi laboratorii," Arkticheskii i Antarkticheskii Nauchno-Issledovatel skii Institut. Trudy, v. 300, 1971, p. 21-31.) [ice cover strength, ice navigation, models]

B-393 *
Sinha, N.K. (1977)
TECHNIQUE FOR STUDYING STRUCTURE OF SEA ICE.

Journal of Glaciology, v. 18(79), 1977, p. 315-23.

[microtoming and replicating technique for examining microstructure optically and by scanning electron microscope]

B-394 *
Slesarenko, Iu.E.; Frolov, A.D. (1974)
COMPARISON OF ELASTICITY AND STRENGTH CHARACTERISTICS OF SALT-WATER ICE. (In: I.A.H.R. Symposium on Ice and Its Action on Hydraulic Structures, 2nd, Proceedings. Held in Leningrad, 26-29 Sept. 1972.
Leningrad, International Assn. for Hydraulic Research, 1974, p. 85-87.) Ifairly distinct correlation between elasticity and strength characteristics of NaCl ice confirms feasibility of indirect procedure for estimating strength by acoustic measurements]

B-395
Slesarenko, Iu.E.; Frolov, A.D. (1975)
KHARAKTERISTIKI UPRUGOSTI LEDIANYKH POKRYTII (Ice cover elasticity). Arkticheskii i Antarkticheskii Nauchno-Issledovatel'skii Institut. Trudy, v. 317, 1975, p. 80-91. 16 ref. In Russian. Eicing, ice elasticity, ice adhesion]

B-396
Slesarenko, Iu.E. (1973)
UL'TRAZVUKOVOI SPOSOB OPREDELENIIA FAZOVOGO SOSTAVA
LEDIANYKH OBRAZOVANII IZ MORSKOI VODY I RASTVOROV
(Ultrasonic techniques for determining phase
composition of ice grown from sea water and
solutions). (In: International Conference on
Permafrost, 2nd, v. 4. Yakutsk, 1973, p. 215-18.
9 ref.) In Russian.

B-397
Smirnov, V.I. (1968)
ON THE POSSIBILITY OF CALCULATING THE STRENGTH
LIMITS OF SEA ICE UNDER LOADS OF SHORT DURATION.
Oceanology, v. 7(3), March 1968, p. 331-38.
5 fig., 2 tables, 18 ref. (Translated from "O
vozmozhnosti rascheta predela prochnosti ledianogo
pokrova pri kratkovremennykh nagruzkakh,"
Okeanologiya, v. 7(3), May/June 1967, p. 428-36.)

B-398 *
Smirnov, V.I. (1973)
POTENTIAL ICE RESISTIVITY ACCORDING TO DATA FROM AIRBORNE OR SHIPBOARD OBSERVATION. (In:
Treshnikov, A.F., ed. Problems of the Arctic and Antarctic, v. 33-35. Jerusalem, Israel Program for Scientific Translations, 1973, p. 122-26.
1 fig., 6 ref. NTIS: TT72-50006.) (Translated from "O potentsial noi soprotiviaemosti 1'da po nabliudeniiam za ledianym pokrovom s borta samoleta ili sudna," Problemy Arktiki i Antarktiki, v. 33, 1970, p. 115-18.)

B-399 *
Smirnov, V.N. (1973)
DETERMINATION OF ELASTIC CHARACTERISTICS OF AN UNDISTURBED ICE COVER USING STATIC AND DYNAMIC METHODS. (In: Yakovlev, G.N., ed. Studies in Ice Physics and Ice Engineering, v. 300.

Jerusalem, Israel Program for Scientific Translations, 1973, p. 46-49. 4 ref.

NTIS: TT72-50005.) (Translated from "Opredelenie uprugikh kharakteristik nenarushennogo ledianogo pokrova dinamicheskim i staticheskim metodami," Arkticheskii i Antarkticheskii Nauchno-Issledovatel'skii Institut. Trudy, v. 300, 1971, p. 56-60.) Lice physics, ice temperature, ice elasticity, ice plasticity, ice deformation, analysis (mathematics)]

B-400
Smirnov, V.N. (1973)
ICE COVER OSCILLATIONS RESULTING FROM INTERNAL WAVES OF THE ICE OCEAN. Akademiya Nauk SSSR.
Doklady. Earth Science Sections, v. 206(1-6),
Nov. 1973, p. 16-18. 4 ref. (Translated from "Kolebaniia ledianogo pokrova, obuslovlennye vnutrennimi volnami ledovitogo okeana," Akademiya
Nauk SSSR. Doklady, v. 206(5), 1972, p. 1106-08.)

B-401 *

Smirnov, V.N. (1966)
ISSLEDOVANIYE IZGIBNYKH KOLEBANIY DREYFUYUSHCHEGO
LDA (Study of bending variations of drifting ice).
Problemy Arktiki i Antarktiki, v. 23, 1966, p. 4749. In Russian.

B-402

Smirnov, V.N. (1976)
NEKOTORYE VOPROSY NATURNOGO ISSLEDOVANIIA
DEFORMATSII I NAPRIAZHENII V LEDIANOM POKROVE
(In-situ investigations of deformation and
stresses in an ice cover). Arkticheskii i
Antarkticheskii Nauchno-Issledovatel'skii Institut.
Trudy, v. 331, 1976, p. 133-40. 8 ref. In
Russian.

B-403 *

Smirnov, V.N. (1965)
TIPY UPRUGIKH VOLN V TONKOM LEDYANOM SLOYE (Types of elastic wave in a thin layer of ice). Problemy Arktiki i Antarktiki, v. 19, 1965, p. 64-65. In Russian.

B-404

Smirnov, V.N. (1976)
UPRUGIE IZGIBNYE VOLNY V LEDIANOM POKROVE
(Flexural elastic waves in an ice cover).
Arkticheskii i Antarkticheskii NauchnoIssledovatel'skii Institut. Trudy, v. 331, 1976,
p. 117-23. 7 ref. In Russian. Lice cover thickness, ice physics, elastic waves, wave propagation, ice mechanics]

B-405 *

Solomon, Harold (1972)
NOTE ON THE NO-STRESS BOUNDARY CONDITION AT THE EDGE OF THE ICE PACK. <u>Arctic</u>, v. 25(1), 1972, p. 57-59. 7 ref. [boundary value problems, ice pressure, stress analysis]

B-406

Spetzler, H.A.W. (1970)

EFFECT OF TEMPERATURE AND PARTIAL MELTING ON

VELOCITY AND ATTENUATION IN A SIMPLE BINARY SYSTEM.

Pasadena, Calif. Institute of Technology, 1970.

Ph.D. thesis. [study of NaCl-ice system, acoustic wave propagation]

B-407

Spetzler, H.A.W.; Anderson, Duwayne M. (1968)
THE EFFECT OF TEMPERATURE AND PARTIAL MELTING ON
VELOCITY AND ATTENUATION IN A SIMPLE BINARY SYSTEM.
Journal of Geophysical Research, v. 73(18), 1968,
p. 6051-60. [study of propagation of sound waves
through ice-salt mixtures with and without
appreciable brine volumes]

B-408 *

Sprenger, Robert M. (1972)
CONTINUOUS OBSERVATIONS OF THE STRUCTURAL CHANGES
IN DEFORMING POLYCRYSTALLINE ICE. Washington.
Univ. Dept. of Atmospheric Sciences. Scientific
Report no. 14, Nov. 1972. 69p. Fig., 25 ref.

B-409 *

Squire, V.A.; Allan, A.J. (In press)
PROPAGATION OF FLEXURAL GRAVITY WAVES IN SEA ICE.
Presented at Symposium on Sea Ice Processes and
Models, Seattle, Univ. of Washington, 6-9 Sept.
1977, sponsored by ICSI and AIDJEX. 10p.

B-410

Starheim, O.K.; Brooks, P.N. (1972)
A REVIEW OF ICE PENETRATION BY KINETIC ENERGY
PENETRATORS. Quebec. Defence Research Establishment Valcartier. DREV Technical Memorandum
TN-1979/72, 1972. 72p. NTIS: AD-913 075.
Ifeasibility of placing a sonobuoy for arctic operation under the ice by means of a kinetic energy penetrator]

B-411 *

Stehle, Nancy S. (1967)
MIGRATION OF BUBBLES IN ICE UNDER A TEMPERATURE
GRADIENT. (In: Oura, Hirobumi, ed. Physics of
Snow and Ice: Proceedings of the International
Conference on Low Temperature Science, v. 1, part
1. Sapporo, Institute of Low Temperature Science,
Hokkaido Univ., 1967, p. 219-32.) Linvestigation
into physical mechanism governing behavior of
bubbles in glaciers and of brine pocket migration
in sea ice]

B-412

Stewart, Michael K. (1974)
HYDROGEN AND OXYGEN ISOTOPE FRACTIONATION DURING
CRYSTALLIZATION OF MIRABILITE AND ICE. Geochimica
and Cosmochimica Acta, v. 38(1), 1974, p. 167-72.
Lequilibrium fractionation factors between ice and
2.5 molal NaCl solution at -10°C; results are of
use in assessing mirabilite as a climatic
indicator]

B-413 *

Tabata, Tadashi; Kawamura, T.; Takizawa, T. (1976)
HOKKYOKUKEN KAIHYO CHOSA, I: SHOSHIRYO NO
MAGE-KYODO NO SOKUTEI (Arctic sea ice research,
l: Measurements of flexural strength of small sea
ice beams). Teion Kagaku, Series A, no. 34, 1976,
p. 201-07. 13 ref. In Japanese with English
summary.

B-414

Tabata, Tadashi; Fujino, Kazuo (1965)
KAIHYO NO RIKIGAKU NO SEISHITSU NO KENKYO, VIII.
(Studies of the mechanical properties of sea ice, 8: Measurement of flexural strength in situ, 2).
Teion Kagaku, Series A, no. 23, 1965, p. 157-66.
In Japanese with English summary.

B-415

Tabata, Tadashi (1966)
KAIHYO NO RIKIGAKUTEKI SEISHITSU NO KENKYO, IX:
GENJO NI IKERU MAGE KYODO NO SOKUTEI (Studies of
the mechanical properties of sea ice, 9:
Measurement of flexural strength in situ, 3).
Teion Kagaku, Series A, no. 24, 1966, p. 259-68.
In Japanese with English summary.

B-416 *

Tabata, Tadashi (1972)

MICROSCALE STRAIN EXPERIMENT. AIDJEX Bulletin, no. 14, 1972, p. 26-27.

B-417 *

Tabata, Tadashi (1967)

STUDIES OF THE MECHANICAL PROPERTIES OF SEA ICE, PART 10: THE FLEXURAL STRENGTH OF SMALL SEA ICE BEAMS. (In: Oura, Hirobumi, ed. Physics of Snow and Ice: Proceedings of the International Conference on Low Temperature Science, v. 1, part 1. Sapporo, Institute of Low Temperature Science, Hokkaido Univ., 1967, p. 481-97.)

B-418 *

Tabata, Tadashi; Fujino, Kazuo; Aota, Masaaki (1967)

STUDIES OF THE MECHANICAL PROPERTIES OF SEA ICE, PART 11: THE FLEXURAL STRENGTH OF SEA ICE IN SITU. (In: Oura, Hirobumi, ed. Physics of Snow and Ice: Proceedings of the International Conference on Low Temperature Science, v. 1, part 1. Sapporo, Institute of Low Temperature Science, Hokkaido Univ., 1967, p. 539-56.)

B-419

Tarbeev, Iu.V. (1965)

OPREDELENIE NAPRIAZHENII I PROCHNOSTI PRIPAIA PO IZGIBU, VYZVANNOMU KOLEBANIIAMI UROVNIA VODY (Determination of fast-ice stress and strength for bending caused by variations in the water level). Gosudarstvennyi Okeanograficheskii Institut. Trudy, no. 86, 1965, p. 124-43. 6 ref., tables, graphs. In Russian. Emethods of determination, using experimental data obtained under natural conditions in an ice basin]

Tatinclaux, J.C.; Wu, C.Y. (1976) LABORATORY STUDY OF THE FLEXURAL STRENGTH AND ELASTIC MODULUS OF FRESHWATER AND SALINE ICE. Iowa. Univ. Iowa Institute of Hydraulic Research. Report no. 190, June 1976. 137p. 9 ref.

B-421

Tauriainen, M.J. (1971) SEA ICE TESTING: NEW TECHNIQUES AND EQUIPMENT FOR CANTILEVER BEAM TESTS. Alaska. Univ. Institute of Arctic Environmental Engineering. Bulletin no. 7101, July 1971. 13p. 9 ref.

Teuscher, L.H.; England, W.G.; Hauser, L.E. (1972) THE CALCULATION OF THE TEMPERATURE DISTRIBUTION WITHIN A MELTING/FREEZING MATERIAL USING FINITE ELEMENT TECHNIQUES. EOS, v. 53(11), 1972, p. 1020. [abstract only]

B-423

Timokhov, L.A. (1974)

NAPRIAZHENIIA V SZHATOM LEDIANOM POKROVE (Stresses in compressed pack ice). Arkticheskii i Antarkticheskii Nauchno-Issledovatel'skii Institut. Trudy, v. 316, 1974, p. 42-51. 5 ref. In Russian. [pack ice, ice floes, drift, ice pressure, stresses, analysis (mathematics), ice cover, rheologyl

B-424 *

Tinawi, R.; Murat, J.R. (In press) SEA ICE-TESTING IN FLEXURE. Presented at International Conference on Port and Ocean Engineering under Arctic Conditions, 4th, Memorial Univ. of Newfoundland, 26-30 Sept. 1977.

Traetteberg, A.; Gold, I.W.; Frederking, R. (1975) STRAIN RATE AND TEMPERATURE DEPENDENCE OF YOUNG'S MODULUS OF ICE. (In: Frankenstein, Guenther E., ed. International Symposium on Ice Problems, 3rd, Proceedings. Held 18-21 Aug. 1975, Hanover, N.H. International Assn. of Hydraulic Research, 1975, p. 479-86. 4 ref.) [ice mechanics, strain tests, temperature effects, ice strength, relaxation (mechanics)]

B-426

Tripp, R.B. (1967)

PHYSICAL AND CHEMICAL DATA FROM FLETCHER'S ISLAND (T-3): BEAUFORT SEA AREA, JANUARY-MAY 1966. Washington. Univ. Dept. of Oceanography. Technical Report no. 187, 1967. 62p. 12 ref. NTIS: AD-670 471. [physical properties, ice islands, sea ice, sea water, chemical composition]

Tripp, R.B.; Kusunoki, Kou (1967) PHYSICAL, CHEMICAL, AND CURRENT DATA FROM ARLIS II: EASTERN ARCTIC OCEAN, GREENLAND SEA, AND DENMARK STRAIT AREAS, FEBRUARY 1964-MAY 1965, VOLUME I. Washington. Univ. Dept. of Oceanography. Technical Report no. 185, March 1967. 341p. 15 ref. NTIS: AD-670 474. Cocean currents, ice islands, sea ice, sea water, chemical composition]

B-428 *

Tryde, P. (In press) EFFECT ON STRENGTH OF SEA ICE FROM POSSIBLE OVERPRESSURE IN BRINE POCKETS AT DYNAMIC LOADING. Presented at International Conference on Port and Ocean Engineering under Arctic Conditions, 4th, Memorial Univ. of Newfoundland, 26-30 Sept. 1977.

B-429

Tsurikov, V.L. (1968) CHANGES IN THE SALINITY OF SEA ICE DUE TO THE MIGRATION OF BRINE POCKETS. Oceanology, v. 7(5), July 1968, p. 694-702. 2 fig., 1 table, 16 ref. (Translated from "Ismeneniye solenosti morskogo l'da valedstviye migratsii yacheyek s rassolom," Okeanologiya, v. 7(5), 1967, p. 894-900.)

B-430

Tsurikov, V.L. (1976) FORMATION OF SEA ICE POROSITY. Oceanology, v. 15(5), 1976, p. 547-50. 6 ref. (Translated from Okeanologiya, v. 15(5), 1975, p. 813-19.)

B-431 *

Tsurikov, V.L. (1966) FORMATION OF THE IONIC COMPOSITION AND SALINITY OF SEA ICE. Oceanology, v. 5(3), 1966, p. 59-66. 4 fig., 2 tables, 23 ref. (Translated from "O formirovanii ionnogo sostava i solennosti morskogo 1'da," Okeanologiya, v. 5(3), 1965, p. 463-72.)

B-432
Tsurikov, V.L. (1970)
FORMIROVANIYE I IZMENENIYE SOLENOSTI MORSKOGO L'DA (Formation and change of salinity in sea ice).
(In: Bruevich, S.V., ed. Khimicheskiye Resursy Morey i Okeanov (Chemical resources of the seas and oceans). Moscow, Izdatel'stvo Nauka, 1970,

B-433
Tsurikov, V.L. (1974)
SALINITY OF FORMING ICE COVER AS A FUNCTION OF ITS
ACCRETION RATE AND SALINITY OF THE WATER. CRREL
Translation no. 422, Oct. 1974, p. 242-49.
NTIS: AD-A012 005.

p. 3-11.) In Russian.

B-434
Tsurikov, V.L. (1974)
STATISTICS OF SALT COMPOSITION IN SEA ICE.
Oceanology, v. 14(3), 1974, p. 360-68. (Translated from "Statisticheskiye kharakteristiki solevogo sostava morskogo 1'da," Okeanologiya, v. 14(3), 1974, p. 439-47.)

B-435
Tsurikov, V.L.; Tsurikova, A.P. (1977)
STUDIES IN SEA ICE CHEMISTRY (STATE OF ART AND
OBJECTIVES). Okeanologiya, v. 17(1), 1977, p. 5564. 30 ref. In Russian.

B-436
Tsurikov, V.L. (1976)
ZHIDKAIA FAZA V MORSKIKH L'DAKH
sea ice). Moscow, Nauka, 1976. 210p. 130 ref.
In Russian with abridged English table of contents.
Cice structure, unfrozen water content, ice composition, ice salinity, ice density, ice thermal properties, analysis (mathematics)]

B-437
Tsurikova, A.P.; Tsurikov, V.L. (1973)
BRINE CONTENT OF SEA ICE (STATEMENT OF THE PROBLEM).
Oceanology, v. 12(5), May 1973, p. 663-72. (Translated from "O soderzhanii rassola v morskom 1'du (sostoyaniye voprosa)," Okeanologiya, v. 12(5),
Sept./Oct. 1972, p. 792-802.)

B-438
Tuchkov, L.T. et al (1968)
TEPLOVOE RADIOIZLUCHENIE LEDIANOGO POKROVA V
SVCH-DIAPAZONE (Thermal radio emission from an ice
cover in the ultra-high frequency range).
Leningrad. Glavnaia Geofizicheskaia Observatoriia.
Trudy, no. 222, 1968, p. 159-60. Ref. In Russian.
Eprospects noted for the use of the radiometric
method of determining parameters of ice and snow
covers]

B-439
Umano, S.; Kawasaki, S. (1971)
STUDIES ON SEA WATER REFRIGERATION CONCENTRATION,
REPORT 13: STUDIES ON THE NUCLEATION AND THE
GROWTH OF ICE CRYSTALS IN SEA WATER. U.S. Joint
Publications Research Service. Translation
no. 275, 1971. 37p. 15 ref. NTIS: AD-885 376L.
[Sea water freezing, ice crystal growth, ice
crystal nucleation, supercooling, analysis (mathematics)]

B-440 *
Untersteiner, Norbert (1968)
NATURAL DESALINATION AND EQUILIBRIUM SALINITY
PROFILE IN PERENNIAL SEA ICE. <u>Journal of Geophysical Research</u>, v. 73(4), 1968, p. 1251-57.
NTIS: AD-667 347. Ediscussion of mechanisms of brine migration]

B-441 *
Untersteiner, Norbert (1967)
NATURAL DESALINATION AND EQUILIBRIUM SALINITY
PROFILE OF OLD SEA ICE. (In: Oura, Hirobumi, ed.
Physics of Snow and Ice: Proceedings of the International Conference on Low Temperature Science,
v. 1, part 1. Sapporo, Institute of Low Temperature Science, Hokkaido Univ., 1967, p. 569-77.
NTIS: AD-671 774.) [discussion of various possible mechanisms of salt migration in old sea ice]

B-442
Vant, Malcolm Roy (1976)
A COMBINED EMPIRICAL AND THEORETICAL STUDY OF THE
DIELECTRIC PROPERTIES OF SEA ICE OVER THE FREQUENCY
RANGE 100 MHZ TO 40 GHZ. Ontario, Canada, Carleton
Univ., 1976. Ph.D. thesis.

B-443
Vant, Malcolm Roy; Gray, R.B.; Ramseier, René O. et al (1974)
DIELECTRIC PROPERTIES OF FRESH AND SEA ICE AT 10
AND 35 GHZ. Journal of Applied Physics, v. 45(11), 1974, p. 4712-17. 28 ref.

B-444
Vasil'ev, S.S.; Luchininov, V.S. (1968)
ELEKTRICHESKIYE KHARAKTERISTIKI L'DA (Electrical characteristics of ice). Arkticheskii i
Antarkticheskii Nauchno-Issledovatel'skii Institut.
Trudy, v. 284, 1968, p. 115-19. In Russian.
Idielectric penetration of fresh-water and salt-water ice]

B-445 *
Vaudrey, K.D. (In press)
DETERMINATION OF MECHANICAL SEA ICE PROPERTIES BY
LARGE-SCALE FIELD BEAM EXPERIMENTS. Presented at
International Conference on Port and Ocean Engineering under Arctic Conditions, 4th, Memorial
Univ. of Newfoundland, 26-30 Sept. 1977.

B-446
Vaudrey, K.D. (1973)
DEVELOPMENT OF SEA-ICE STRAIN TRANSDUCER. <u>U.S.</u>
Naval Civil Engineering Laboratory. Technical
Note, no. 1310, Nov. 1973. 29p.
NTIS: AD-773 066.

B-447 *
Vaudrey, K.D.; Katona, Michael G. (1976)
AN ELASTIC STRUCTURAL ANALYSIS OF FLOATING ICE
SHEETS BY THE FINITE ELEMENT METHOD. (In: International Conference on Port and Ocean Engineering under Arctic Conditions, 3rd, Proceedings. Held
11-15 Aug. 1975, Fairbanks, Alaska. Institute of
Marine Science, Univ. of Alaska, 1976, p. 439-53.)

B-448

Vaudrey, K.D. (1975)

ICE ENGINEERING: ELASTIC PROPERTY STUDIES ON COMPRESSIVE AND FLEXURAL SEA ICE SPECIMENS. U.S. Naval Civil Engineering Laboratory. Technical Note, no. 1417, Dec. 1975. 19p. NTIS: AD-A019 028.

B-449 *

Wakahama, Gorow; Akitaya, Eizi; Tabata, Tadashi OBSERVATIONS OF SNOW COVERS IN ARCTIC REGIONS. Teion Kagaku, Series A, no. 32, 1974, p. 175-84. In Japanese with English summary. [snow covers greatly influence temperature distributions in sea ice beneath the snow, and also the heat budget of the sea ice and the formation of ice at the bottom of the sea icel

B-450 *

Wakatsuchi, M. (1974) EXPERIMENTS ON THE GROWTH OF SEA ICE AND REJECTION of BRINE. Teion Kagaku, Series A, no. 32, 1974, p. 195-205. 7 ref. In Japanese with English summary.

B-451 *

Walker, H.J. (1973)

SALINITY CHANGES IN THE COLVILLE RIVER DELTA, ALASKA, DURING BREAKUP. (In: International Symposia on the Role of Snow and Ice in Hydrology, Proceedings. Held in Banff, Canada, Sept. 1972. UNESCO-WMO-IAHS, 1973, p. 514-27.)

B-452

Walker, H.J. (1973)

SPRING DISCHARGE OF AN ARCTIC RIVER DETERMINED FROM SALINITY MEASUREMENTS BENEATH SEA ICE. Water Resources Research, v. 9(2), 1973, p. 474-80. Dbetween 27 May and 15 June 1971, the discharge of the Colville River, Alaska, was 5.70 x 109m3, which is about 58% of the total for 1971]

B-453

Washington. Univ. Geophysics Program (1971) FINAL REPORT. CONTRACT U00014-67-A-0103-0020, NR 307-325. Seattle, Wash., Univ. of Washington, 1971. 8p. [describes 1970-71 work on growth of brine channels in sea ice and growth of stalactites under sea ice, processes which bring about natural desalination]

B-454 *

Weeks, Wilford F.; Lofgren, Gary (1967) THE EFFECTIVE SOLATE DISTRIBUTION COEFFICIENT DURING THE FREEZING OF NaCl SOLUTIONS. (In: Oura, Hirobumi, ed. Physics of Snow and Ice: Proceedings PROPERTIES OF SEA ICE. (In: Symposium on of the International Conference on Low Temperature Science, v. 1, part 1. Sapporo, Institute of Low Temperature Science, Hokkaido Univ., 1967, p. 579-97.) Evariation of effective solute distribution coefficient as a function of growth velocity is in agreement with theoretical predictions]

Weeks, Wilford F.; Assur, Andrew (1969) FRACTURE OF LAKE AND SEA ICE. CRREL Research Report no. 269, Sept. 1969. 77p. Fig., photos, table. NTIS: AD-697 750.

B-456 * Weeks, Wilford F.; Cox, G.F.N. (1974) LABORATORY PREPARATION OF ARTIFICIAL SEA AND SALT ICE. CRREL Special Report no. 206, 1974. 11p. 4 fig., ref. NTIS: AD-780 694.

B-457 *

Weeks, Wilford F.; Assur, Andrew (1968) MECHANICAL PROPERTIES OF SEA ICE. Canada. National Research Council. Associate Committee on Geotechnical Research. Technical Memorandum, no. 92, 1968, p. 25-78. Graphs, tables, 200 ref. In English with French summary. (Also CRREL Monograph no. IIC3, 1967. 80p.) [reviews the literature with detailed discussion of published results that contain sufficient data on ice temperatures, salinities and densities to permit adequate analysis]

B-458 *

Weeks, Wilford F. (1972) MESOSCALE STRAIN AND ICE MORPHOLOGY. AIDJEX Bulletin, no. 14, 1972, p. 24-25.

B-459

Weeks, Wilford F. (1967) REVIEW OF THE PHYSICS OF ICE BY E.R. POUNDER. American Meteorological Society. Bulletin, v. 48(9), Sept. 1967, p. 735. [book review]

B-460

Weeks, Wilford F.; Cox, G.F.N. (1973) SALINITY VARIATIONS IN SEA ICE. CRREL Research Report no. 310, Aug. 1973. 25p.

B-461 *

Weeks, Wilford F. (1976) SEA ICE PROPERTIES AND GEOMETRY. AIDJEX Bulletin, nc. 34, Dec. 1976, p. 137-71. Ref. Lice mechanics, ice physics, ice strength, ice cover thickness, pressure ridges]

B-462 *

Weeks, Wilford F.; Hibler, William D., III; Ackley, S.F. (1974) SEA ICE: SCALES, PROBLEMS AND REQUIREMENTS. (In: Santeford, Henry S.; Smith, J.L., comp. Advanced Concepts and Techniques in the Study of Snow and Ice Resources: An interdisciplinary symposium held at Monterey, Calif. 2-6 Dec. 1973. Washington, D.C., National Academy of Sciences, 1974, p. 255-67.)

B-463

Weeks, Wilford F. (1968) UNDERSTANDING THE VARIATIONS OF THE PHYSICAL Antarctic Oceanography, Papers. Held in Santiago, Chile, 13-16 Sept. 1966. Sponsored by ICSU, SCAR, SCOR, IAPO, IUBS, 1968, p. 173-90. 20 fig., 39 ref.) (Also CRREL Special Report no. 112, 1967. 18p. NTIS: AD-657 213.)

B-464

Wooster, W.S. et al (1969) REDEFINITION OF SALINITY. Zeitschrift für Geophysik, v. 35(6), 1969, p. 611-13. [letter; new internationally agreed definition]

B-465
Wright, B.D. (1974)
INTERNAL STRESS IN A FLOATING COVER OF SEA ICE.
Montreal, Canada, McGill Univ., Marine Sciences
Center, 1974. M.S. thesis.

B-466 *
Yakovlev, G.N. (1973)
METHOD FOR PREDICTING STRENGTH

METHOD FOR PREDICTING STRENGTH CHARACTERISTICS OF ICE COVER. (In: Yakovlev, G.N., ed. Studies in Ice Physics and Ice Engineering, v. 300. Jerusalem, Israel Program for Scientific Translations, 1973, p. 5-15. 8 ref. NTIS: TT72-50005.)

B-467 *
Yakovlev, G.N., ed. (1973)
STUDIES IN ICE PHYSICS AND ICE ENGINEERING, v. 300.
Jerusalem, Israel Program for Scientific Translations, 1973. 192p. (Translated from Arkticheskii i Antarkticheskii Nauchno-Issledovatel'skii Institut. Trudy, v. 300, 1971.)

B-468 *
Yegorov, K.L. (1972)
ICE DRIFT IN AN INHOMOGENEOUS PRESSURE FIELD.
AIDJEX Bulletin, no. 16, Oct. 1972, p. 119-24.

B-469
Young, C. Wayne (1975)
PENETRATION OF SEA ICE BY AIR-DROPPED PROJECTILES.
(In: Ocean '74: IEEE International Conference on Engineering in the Ocean Environment, Record, v. 1.
Held in Halifax, Nova Scotia, 21-23 Aug. 1974.
N.Y., Institute of Electrical and Electronic Engineers, 1975, p. 89-95. 7 ref.)

See also: A-1, A-2, A-17, A-18, A-64, A-83, A-129, A-134, A-138, A-193, A-202, A-205, A-214, A-216, A-233, A-234, A-277, A-300, A-309

C-1, C-2, C-14, C-26, C-39, C-93, C-94, C-95, C-100, C-110, C-120, C-121, C-130, C-131

D-1, D-2, D-8, D-18, D-20, D-24, D-25, D-26, D-28, D-29, D-31, D-32, D-54, D-57, D-73, D-92, D-95, D-99, D-100, D-107, D-115, D-120, D-126, D-152

E-4, E-32, E-47, E-61, E-63, E-75, E-79, E-81, E-96, E-104, E-125, E-126, E-185, E-192, E-204, E-205, E-232, E-242, E-246, E-247, E-256, E-266, E-267, E-274, E-331, E-365

F-2, F-3, F-19, F-26, F-27, F-28, F-29, F-32, F-46, F-47, F-51, F-54, F-58, F-60, F-61, F-65, F-67

G-10, G-18, G-19, G-20, G-25, G-30, G-32, G-35, G-36

H-22, H-97, H-196, H-221

I-71, I-73, I-90, I-124, I-137, I-151, I-155, I-178, I-228, I-329, I-345, I-346, I-360, I-361.

AUTHOR INDEX

(Numbers refer to Bibliography sections.)

Aagaard,	Vanne	4.3	10	0.1	0.0	T 3	TO O	P 67
Auguaru,	Knuc	M-T	M-Cs	U-1,	0-2,	L-1,	L-2,	E-OT

Abrahamsson, Kurt V. A-3

Abrams, William R. I-153

Abuziarov, Z.K. J-1

Ackerman, H.J. I-359

Ackley, S.F. B-173, B-462, D-1, D-2, D-3, D-43, D-47, D-50, D-75, D-76, E-3, E-122, G-1, I-127

Addison, J.R. B-1, B-2, B-3, B-4, B-5, B-6, B-7

Adey, A.W. A-4, I-1, I-2

Adrov, M.M. A-6, E-4

Afanas'ev, V.P. B-8

Ahlnäs, K. I-3, I-4

Aizatullin, T.A. E-5

Akifieva, K.V. A-8

Akitaya, Eizi B-449

Albers, V.M. B-286

Alekseev, G.V. C-3, F-1, F-2, G-2, H-2, J-2

Alekseev. V.R. F-3

Alexander, R.C. H-3

Alimova, T.A. H-176

Alishouse, John C. I-6

Allan, A.J. B-9, B-409

Allan, Arthur I-7

Allen, M.B. B-258

Alpha, T.R. E-275

Amos, Anthony F. B-183

Amstutz, D.E. I-378

Ancker, P.E. I-8

Andersen, R.J. E-17, E-19

Anderson, Duwayne M. B-407, C-4, I-9, I-10, I-11

Anderson, John O. I-12

Anderson, N. D-84

Anderson, V.H. D-4, I-13, I-14, I-15

Antonov, V.S. D-5, E-7, E-8, E-9, G-3

Aota, Masaaki B-10, B-418, D-135, E-332, E-334,

I-16

Apel, John R. I-17

Appel', I.L. B-11, E-10, E-11, E-201, H-4

Apps, R.G. I-411

Arakawa, A. H-64

Arcese, R. J-62

Archibald, D.C. I-18

Arend, R.B. I-14

Arikainen, A.I. B-13, E-12, H-7, H-8, H-9, J-3

Armstrong, Terence Edward A-25, A-26, A-27

Arya, S.P.S. E-13, E-14, E-15

Ashim, L.D. E-84

Ashton, George D. B-14, D-16, D-17, E-16

Assur, Andrew B-15, B-16, B-17, B-455, B-457

Athey, Gary L. H-143

Atkinson, H.T. J-4

Atwater, R.K. I-404

Aufderheide, A.C. D-6

Azernikova, O.A. H-10

Babaev, A.B. I-21

Bader, Henri A-28

Badgley, F.I. C-5, E-362

Badgley, P.C. I-274

Bailey, Desmond T. C-85

Bajzak, Denes I-22

Baker, D.J., Jr. C-6

Baker, Donald R. I-6, I-250

Balandin, V.N. I-23

Baliles, Maurice D. I-259

Banke, Erik G. C-115, E-17, E-18, E-19, E-20,

E-21, E-22, E-23, E-315

Baranov, G. D-7, E-352, H-192

Baranowski, S. A-29 Barash, M.S. H-11

Barath, F.T. I-169

Barber, F.G. C-7, E-24, E-25

Barkstrom, Bruce R. C-8

Barnes, Harold E-83

Barnes, James C. I-24, I-25, I-26, I-27, I-28, I-29, I-30, I-31, I-32, I-33, I-34, I-35, I-36, I-36A, I-37, I-38, I-39, I-40, I-76

Barnes, Peter W. D-117, E-26, E-275, G-4, I-41, I-335

Barnett, Don G. J-5, J-6, J-7

Barnett, T.P. D-8

Barr, S.B. F-4

Barrett, Stephen A. D-129, E-324

Barringer, A.R. I-42

Barrington, R. I-1, I-43

Barry, R.G. D-58, H-12, H-13, H-14, H-15, H-16, H-17, H-76

Basharinov, A.E. C-9, I-44, I-45, I-46, I-47

Baskakov, G.A. A-30, A-31

Basova, L.G. B-247

Bates, Charles C. I-48

Bates, Roy E. F-5, F-6, F-7, F-8, F-9, H-18

Batten, E.S. H-19

Bauer, E. B-183

Bay, Alex I-77

Bay, C.A. I-58

Bayly, Ian M. E-27

Be, Allan W.H. H-79, H-124

Beal, M.A. H-20

Becker, A. I-323

Becker, E.B. C-10

Becker, P. E-104

Behravesh, M. B-277

Belen'kaia, S.S. J-32

Beliakov, L.N. B-18, C-11, E-28, E-29, E-30, E-31, E-32, E-301, H-21, H-22

Bell, David L. E-196, E-259, I-49

Belon, A.E. I-50, I-51

Belousov, P.S. I-52

Belov, M.I. A-32

Belysheva, E.V. B-19

Benefield, Daniel D. I-389

Bennington, Kenneth O. B-20, B-21

Benson, C.S. F-70

Benum, F.W. A-33

Berdennikov, V.P. B-359, E-33

Beregovoy, G.T. A-34

Berger, R.H. B-22

Bergthórsson, Páll H-23, H-24, J-8

Berkson, J.M. D-24, D-59, I-53, I-54, I-55, I-121

Bernard, R. B-23

Bernstein, Robert L. E-34

Bertram, C.L. I-56

Bespalova, E.A. I-57

Bezverkhnii, Sh.A. C-12

Biache, A., Jr. I-58, I-77

Bierly, E.W. A-315

Biewer, F.N. B-24

Biggs, Albert W. B-25, B-26, I-59, I-60, I-61, I-62, I-306, I-311

Bilello, Michael A. F-5, F-6, F-7, F-8, F-9, F-10, G-5, H-18

Bilham, R.G. B-9

Bishop, R.J. I-374

Bjornert, R. A-109

Björnsson, Helgi H-25

Black, W.A. A-35

Blake, W., Jr. H-163

Blindheim, J. E-35

Blinn, J. I-407

Blinov, L.K. B-27

Blinov, N.I. A-36, A-37, E-205, E-350

Bock, P. C-48, I-99, I-248, I-281, I-287, I-338, I-362

Bogorodskii, V.V. B-28, B-29, B-30, B-31, B-32, B-33, B-34, B-35, B-36, B-37, B-38, B-39, B-40, B-41, B-42, B-43, B-44, B-45, B-46, B-47, B-48, B-49, E-36, I-63, I-64, I-65, I-66, I-67, I-68, I-69, I-70, I-71, I-72, I-73

Bondarenko, I.M. I-52

Bondarev, E.A. B-50

Booth, Arthur L. I-74

Borgert, N. G-6

Borghorst, J. B-301

Borisenkov, E.P. A-38, A-39, A-40, A-260, I-75

Borisov, P.M. H-26, H-27

Borodachev, V.E. D-9, G-7, H-28

Borovaia, L.I. H-29

Bouchard, A.D. J-12

Bourke, R.H. B-339, G-36

Bourkland, Martin T. B-51

Bowley, Clinton J. I-24, I-25, I-28, I-32, I-33, I-34, I-36A, I-37, I-38, I-39, I-76

Bowling, Sue A. A-301, A-314, C-51, C-134, E-287, H-95, H-96, H-158, I-164, I-249

Boyle, R.J. A-41

Bradford, Douglas E-37

Bradford, J.D. A-42

Bradford, William J. A-43

Bradie, Richard A. I-58, I-77, I-78

Bradley, D.L. B-52, B-53, B-54

Bramson, M.A. C-12

Breslau, Lloyd R. A-43A, D-10, D-11, I-206

Brewer, Max C. E-38, E-39

Briazgin, N.N. A-44, H-30

Briggs, A.W. I-386

Britton, L.C. I-49

Brochu, C.J. I-245

Brochu, M. A-45

Broecker, Wallace S. H-31

Brooks, P.N. B-410

Browman, L.G. G-8

Brown, D.W. B-57

Brown, James H. C-13, C-14, E-40

Brown, J.R. B-56, B-57, B-285

Brown, R.A. A-46, A-47, E-41, E-42, E-43, E-44, E-45, E-46

Brown, Walter E., Jr. I-79, I-141, I-374

Brown, W.P. 1-80

Brown, William L. C-64

Bruemmer, F. A-48

Bruevich, S.V. B-432

Bryan, L. I-232

Bryan, M.L. I-81, I-82, I-83

Buck, Beaumont M. B-58, I-12

Budyko, M.I. C-15, C-16, C-17, C-18, C-19, H-32, H-33, H-34, H-35

Bukatov, A.E. E-47

Bulatov, L.V. G-50, H-36

Bulatov, S.N. G-9

Bulavkin, V.M. I-84

Bulgakov, N.P. H-37

Bullemer, B. B-90

Bunney, R.E. B-165

Burkhanov, V.F. A-49, A-50

Burkhart, Marvin D. D-158

Burns, John J. E-385, H-166, I-85, I-347

Bushuev, A.V. A-51, A-52, A-305, E-48, I-86, I-87, I-88

Buynitskii, V.Kh. A-53

Buzuev, A.Ia. C-20, D-12, D-13, D-14, D-15, F-1, F-2, F-11, F-12, F-13, G-2, G-10

Byrd, Robert C. B-59, B-376, I-89, J-63

Byrd, R.D. I-90

Cabaniss, G.H. E-49

Calkins, Darryl J. D-16, D-17

Caloi, P. E-50

Cameron, H.L. I-91

Campbell, Kerry J. B-60, I-56, I-92, I-93

Campbell, William J. A-313, B-257, D-2, D-18, D-19, D-20, D-21, D-22, D-23, E-51, E-52, E-53, E-208, G-11, I-94, I-95, I-96, I-97, I-98, I-99, I-100, I-101, I-102, I-103, I-104, I-105, I-106, I-107, I-108, I-109, I-110, I-111, I-112, I-113, I-161, I-171, I-284, I-328, I-330, I-331, I-399, I-400, I-401

Capillino, Patrick B-174

Carlson, J.P. J-12

Carlson, R.F. A-103, G-17

Carr, P.A. I-287

Carsey, Frank D. E-54, E-55, E-56, E-57

Carstens, Torkild E-58, F-17

Catlin, R.G. A-93

Chabot, P.L. I-118

Chang, David T. I-26, I-28, I-30, I-31, I-35, I-40

Chang, T.C. I-166, I-167

Chaplygin, E.I. E-240, H-137, J-13, J-14

Chapman, R.P. B-61

Charnook, H. E-323

Chaykina, S.A. E-59

Chebotarev, A.I. A-57

Chelyshev, K.B. I-413

Cherepanov, N.V. B-62, B-63, B-64, B-65, B-66, B-215

Cherkesov, L.V. E-47

Chernenko, A.P. J-77

Chernigovskii, N.T. C-21, C-22, C-23, C-24, C-25

Cheung, J.Y. A-258

Chikovskii, S.S. B-67, B-68, B-344, C-26

Childs, L. I-274

Chilingarov, A.N. A-58

Chizhov, O.P. C-27, H-38, H-39, H-40, H-41, H-42

Chow, R.K. E-230

Christoffersen, P.D. I-119, I-120

Chugui, I.V. B-69, B-247, B-251, B-252, E-201

Chukanin, K.I. H-72

Chuprynin, V.I. C-29

Church, P.E. C-28

Clark, David L. H-43

Clarke, Mel E-196

Clarke, P.C. H-44, H-45

Clay, C.S. D-24, D-59, I-53, I-54, I-55, I-121

Clough, Donald J. I-122

Clough, J.W. I-123, I-124

Coachman, L.K. A-1, C-1, E-60, E-61, E-62, E-63, E-64, E-65, E-236, E-237, F-18, F-19

Colbeck, S.C. A-59

Coleman, J.M. D-157

Colony, Roger E-66, E-67, E-68, E-69, E-70, E-71, E-73, E-265, E-268, E-288, E-338, E-340

Colvin, G.M. B-52, B-53, B-54

Coon, Max D. B-70, D-25, D-26, D-108, D-109, D-112, E-72, E-73, E-74, E-75, E-76, E-77, E-271, E-273, I-401

Cooper, Paul F., Jr. D-27, E-78

Corkum, D.A. H-158

Corriber, H.A., Jr. I-126

Corse, William R. E-79

Cowley, J.E. C-28A

Cox, G.F.N. B-72, B-73, B-74, B-75, B-456, B-460

Craig, H. B-76

Craig, L.W. E-80

Crary, A.P. A-60

Criminale, William O., Jr. E-81

Croasdale, K.R. B-77, B-78, B-79, E-82

Crowder, W.K. E-122, I-9, I-10, I-11, I-127

Dahlgren, George C-84, I-396

Danard, M.B. E-234

Danielson, W.R. E-6, E-40

Darby, D.A. B-80

Darbyshire, J. E-83

Daricheva, L.V. C-29

Das, M.M. E-252

Davies, Thomas V. E-96

Davis, Edward B-256

Davis, G.A. B-192

Davis, H. B-81, B-82

Davis, Richard A., Jr. F-20

Deacon, Sir George A-175

Dehn, William F. D-68, D-69, I-128, J-15, J-16, J-17, J-18

de Jong, J.J.A. B-83

Delisi, D. D-38

Demel, Kazimierz H-46

Demianov, N.I. E-241

DenHartog, S.L. B-84

Denisov, A.S. H-47

Denner, W.D. E-84

Deriugin, A.G. E-33

Deriugin, K.K. F-21

Derr, V.E. A-101

DeRycke, Richard J. H-51, I-129, I-130, I-332

Diachok, O.I. B-275, D-28, D-29, D-30, D-31, D-79, I-230

Dinsmore, R.P. E-85

Dionne, J.C. A-62

Dixit, Bharat B-85

Dmitrieva-Arrago, L.R. J-49

Doherty, B.T. F-35

Dolgin, I.M. C-25

Donehoo, Irene A. A-63

Donn, William L. C-30, C-31, C-32

Doronin, Iu.P. C-33, C-34, C-35, C-36, C-37, C-38, C-39, C-40, E-86, E-87, E-88, E-89, F-22, F-23, F-24, F-25, H-53, J-19

Dorrer, E. E-90

Dorsey, N. Ernest B-86

Drabkin, V.V. I-23

Dremliug, V.V. A-64

Drogaitsev, A.A. C-41

Drygina, I.A. H-154

Dubovtsev, V.F. C-42, D-14

Duck, J. E-24

Dunayov, B.S. I-196

Dunbar, Maxwell J. A-65

Dunbar, Moira A-66, A-67, A-68, E-91, E-92, I-131, I-132, I-222, I-386

Dykins, J.E. B-87, B-88, B-89, B-90, B-91

Early, E.W. B-139

Edgerton, A.T. I-133, I-134, I-135, I-136, I-137, I-138, I-139, I-313, I-314

Efimov, Iu.N. H-138

Efimov, V.A. B-92

Egan, Dennis M. I-388, I-389

Egorov, K.L. B-468, E-93, E-94, E-388, E-389

Egorov, N.I. A-69

Eide, Lars Ingolf B-93

Einarsson, Markús Å. E-159, E-161, E-170, F-61, H-23, H-25, H-54, H-55, H-56, H-112, H-183, H-202, I-354, J-8

Einarsson, Thorlaifur H-55

Einarsson, Trausti A-70, E-95, H-56

Eklund, F. I-140

Elachi, Charles I-79, I-82, I-141

Emmott, N.W. I-143

Emmrich, Peter I-144

England, W.G. B-422

Eremin, N.N. B-69, B-252

Evans, David V. E-96

Evans, R.J. B-94, B-95, B-96, B-97, B-98, B-99, B-100, C-28, E-76

Evdokimov, S.N. E-111

Evseev, M. A-58

Ewing, Gifford C. I-147

Ewing, Maurice C-32

Eythorsson, Jon H-57, H-58

Fabricius, Jens S. E-97, I-148

Fairbridge, R.W. A-71, A-300, H-159

Farhadieh. R. F-26, F-27

Farmer, L. Dennis I-207, I-208

Farr, T. I-82, I-83, I-232

Farrar, John B-102

Fayman, D.L. I-61

Feder, H.M. A-72

Fedorov, E.K. A-73, A-262, J-85

Fedorov, K.N. C-100, G-10

Fedorova, E.P. C-100

Fedorova, L.V. C-74

Fedorova, Z.P. C-112, H-177

Fedotov, V.I. B-103, D-32

Feldman, H.R. B-104, B-105

Fel'zenbaum, A.I. E-98, E-229

Fertuck, L. B-106

Filippov, D.M. F-28

Finlayson, D.J. A-74, I-222

Finke, Siegfried B-107

Finkel'shtein, M.I. B-108, B-109, B-110, B-111, B-112, B-279, I-149, I-150, I-151

Firouzabadi, A.H. B-113

Fischer, R.J. A-75

Fisher, A.D. I-228

Fleigel, Myron E-144

Fleming, Michael H. I-152, I-365

Fletcher, Joseph O. A-76, A-77, A-78, A-79, C-5, C-21, C-23, C-34, C-36, C-43, C-44, C-45, C-46, C-47, C-107, C-119, C-128, C-137, C-138, E-99, F-19, H-33, H-59, H-60, H-61, H-62, H-63, H-64, H-65, H-66, H-146

Fletcher, Neville H. B-114

Flohn, H. A-80, C-48

Foldvik, A. B-115

Fonarev, G.A. I-296

Foster, Theodore D. B-116, B-117, B-118, C-49

Francois, R.E. B-140

Frank, M. D-146

Frankenstein, Guenther E. A-82, A-134, B-99, B-119, B-120, B-121, B-122, B-146, B-281, B-342, B-368, B-381, B-425, E-128, E-194, E-365, G-17, I-153

Frederking, R. B-123, B-124, B-425

Friend, P.F. H-67

Friesen, C.E. B-368

Frolov, A.D. B-125, B-126, B-394, B-395

Frolov, I.E. B-11

Fujino, Kazuo B-127, B-128, B-232, B-414, B-418, E-100, E-186, E-327, F-29

Fung, A.K. I-306, I-310

Gade, H.G. E-223

Gaitskhoki, B.Ia. B-36, B-129, B-130, B-131, B-132, B-133, B-134, B-145

Galkin, E.I. B-41

Galkina, A.I. B-135

Galt, Jerry A. C-50, C-106, E-101, E-102

Gammelsroed, T. E-103

Ganong, W.F. I-154

Ganton, J.H. B-136, B-137, B-283, B-287, E-366

Garbaccio, Donald H. B-138

Garlow, R. E-26

Garner, Robert B-119, B-120

Garrison, G.R. A-83, B-104, B-105, B-139, B-140, E-104

Gates, W. Lawrence A-84, H-68

Gatto, L.W. I-10

Gavrilo, V.P. B-29, B-38, B-44, B-48, B-143, B-144, B-145, D-33, I-68, I-155

Gavrilova, L.A. C-25

Gedeonov, A.D. H-69

Gerard, Robert B-146

Gerasimov, I.P. A-85

Gerson, Donald J. I-156, I-157, J-20, J-21

Getman, James H. B-147

Glagolev, V.N. H-70

Glen, John W. B-148, E-105

Gloersen, P. I-95, I-98, I-99, I-104, I-111, I-158, I-159, I-160, I-161, I-162, I-163, I-164, I-165, I-166, I-167, I-168, I-169, I-170, I-171, I-227, I-331, I-399

Glukhova, N.V. B-151, D-34

Glushkov, G. I-172

Glushkov, V.M. I-173, I-174

Glushnev, V.G. B-108, B-109, B-112, I-150

Goddard, Wilson B. A-87, C-51, C-52, H-71

Gold, I.W. B-425

Gold, Lorne W. B-149, B-150

Goldberg, F. A-88

Gollandtseva, A.N. B-151

Golovkov, M.P. B-152

Goodman, D.J. B-9, B-153

Goodman, R.H. A-89

Goodrich, L.E. B-154

Gorbunov, Iu.A. B-155, E-106, E-107, E-108, E-212, H-72, H-105, I-175, I-176, I-177, I-178, I-179, I-305, J-22, J-37, J-75

Gordienko, P.A. A-90, A-91

Gosink, T.A. B-156

Goverdovskii, V.F. C-53

Gow, Anthony J. B-157, B-158, D-68, D-69, D-74, D-148, I-180

Gower, J.F.R. I-277

Grabham, A.L. A-92

Grauman, R.J. A-93

Gray, E. A-94

Gray, L. I-330

Gray, R.B. B-443

Greaves, J.R. I-129

Gregory, A. D-157

Greisman, Paul C-2

Grenfell, T.C. B-159, B-278, C-54, C-55

Grinius, V.G. B-24

Grishchenko, V.D. B-160, D-33, D-36, D-37

Groen, P. A-95

Gross, D. E-233

Grushkina, A.S. J-19

Gudkovich, A.M. B-161

Gudkovich, Z.M. B-11, C-56, E-11, E-48, E-109, E-110, E-111, E-112, E-113, E-114, E-115, E-372, E-374, E-375, E-376, H-73, H-74, H-138, H-192, H-212, J-36, J-65, J-84, J-89

Gudmandsen, P. B-112, B-162, B-163, B-175, I-119

Guenkin, Z.A. E-302

Guinard, N.W. I-181

Gunderson, J.R. F-44

Gunn, Wade W. A-98

Gurvich, A.S. I-44

Gusev, A.V. B-29, B-30, B-32, B-44, B-48, B-143, E-36, I-69, I-155, I-352

Gushchenkov, E.M. J-23

Guthrie, J.J. A-99

Hachmeister, L. D-38

Hacla, Henry A-63

Hall, John K. E-116, E-143

Hall, R.T. E-289, I-182, I-183, I-184, I-185

Hallkainen, M. I-375

Hamelin, Louis-Edmond A-100

Hamilton, W.L. C-57

Hamilton, W.S. B-102

Hammett, D.S. B-24

Hamza, H.E. D-126

Hanagud, S. B-164, B-370, B-372

Hanse, J.G. B-165

Hanson, A.H. C-58

Hanson, Arnold M. C-59, D-118, E-117, E-118, E-119

Hanson, Kirby J. A-101

Hanzlick, Dennis J. E-120

Haralick, R.M. I-308

Hare, F. Kenneth A-102

Harrison, J.D. B-166, B-167

Harrison, W.D. D-123, D-124

Hartman, C.W. A-103

Hartwell, Allan D. D-39, D-94, I-186

Hartz, T.R. I-1, I-187

Harwood, T.A. I-188, I-189, I-319, I-411

Hasemi, T. F-30

Hatchwell, Joseph A. A-104

Hattersley-Smith, G. B-168, H-75, H-76

Haugen, Dean P. I-190

Haupt, I. H-77, I-191

Hauser, L.E. B-422

Haynes, F. Donald B-169

Heap, John A. A-105

Heiberg, Andy A-106, A-107, A-108, A-109, G-14

Heinrich, H. B-170

Henderson, I.H.S. E-121

Hendrickson, James A. B-171

Henein, J.C. I-122

Hengeveld, Henry G. I-154, I-192

Henry, Charles J. B-172

Herbert, W. A-110, D-40

Herlinveaux, R.H. A-111

Herman, G.F. H-78

Hessler, Victor P. A-112, A-113, A-114

Hibler, William D., III B-173, B-462, D-2, D-3, D-39, D-41, D-42, D-43, D-44, D-45, D-46, D-47, D-48, D-49, D-50, D-51, D-93, D-94, D-151, D-153, E-3, E-122, E-123, E-124, E-125, E-126, E-127, E-128, E-129, E-130, E-131, E-132, E-133, E-134, E-135, E-136, E-318, E-358, G-1, I-193, I-194, I-195, I-234

Hill, W.L. B-192

Hisdal, V. A-115

Hlavka, Dennis L. J-62

Hnatiuk, John D-52, D-77, D-92

Hobbs, P.V. B-212

Hodarev, Iu.K. I-196

Hodder, David T. J-45

Hoekstra, Pieter B-174, B-175, B-176, B-177, B-262, I-197

Hogue, Gary B. B-305

Holdsworth, G. B-178, B-179, D-53

Hollinger, J.P. I-376

Holmgren, Bjorn E. C-60, C-61, C-62, C-63, C-135, F-31, F-70

Hom, B. B-76

Hoo, L.S. E-233

Hoppe, G. H-163

Horne, R.A. B-196

Horvath, Robert C-64, I-198, I-199

Hoskins, E.R. B-180, B-387

Huang, J.S. B-181

Hubertz, J.M. E-137

Hudson, T.A. A-116

Hughes, Francis D. J-16, J-18

Hunkins, Kenneth L. A-117, A-118, A-119, A-120, A-121, A-122, A-123, A-295, B-182, B-183, B-184, B-388, D-54, D-55, E-49, E-138, E-139, E-140, E-141, E-142, E-143, E-144, E-145, E-146, E-147, H-79

Hunt, W.R. A-124, A-125, H-80

Husband, W.H.W. B-106

Huta, T.E. I-404

Hutter, Kolumban B-185, B-186, B-187, E-148, E-149, E-150, E-151

Iakovlev, G.N. A-126, A-215, A-324, B-68, B-151,
B-220, B-295, B-345, B-346, B-392, B-399, B-466,
B-467, D-100, D-159, G-33, I-361

Iakovlev, V.N. E-387

Iakovleva, G.D. C-74

Iakunin, A.E. B-188

Ianes, A.V. G-15, H-82, H-171, J-13, J-14, J-24

Iankina, Z.S. C-100, H-168, H-174

Ibchenko, V.O. B-189

Ichiye, T. A-131

Igorov, S.T. I-44

Iizuka, K. B-191

Illich, H.A. B-192

Imbrie, J. H-85

Irvine, Kenneth M. J-26

Irwin, G.J. D-56, D-57

Ishida, Tamotsu B-193, B-194, E-152, E-335, I-201, I-202, I-300

Ishikawa, M. B-10

Istochin, Iu.V. F-32

Iuiukin, N.A. H-88

Iurokin, A.I. E-153, E-303, H-89 Kaplar, C.W. B-202 Ivanov, V.M. C-65, H-90 Karachenov, A.T. H-70 Ivchenko, V.O. B-195, B-217, B-219, E-154, E-174, Karelin, I.D. C-66, E-167, E-168, G-18, G-19, G-20, H-93 Ives, Jack D. H-76 Karizhenskii, E.Ia. I-351 Izmailov, V.V. E-301 Karlsson, T. A-105, A-149, A-150, A-299, B-193, B-264, D-22, D-51, D-70, D-105, D-134, E-2, E-23, E-35, E-95, E-169, E-170, E-171, E-223, E-327, E-333, F-40, H-132, H-201, I-18, I-219, I-224, Izvekov, M.V. E-155, E-156, E-157, E-158 Jacobs, John D. D-58 J-15, J-42, J-88 Jahn, A. A-142 Karol, I.L. H-32 Jakobsson, Jónas E-159 Karpets, V.M. H-94 James, James E., Jr. D-10, D-11 Karpov, M.N. H-4 Jayaweera, K.O.L.F. C-134, D-155, H-217, H-218, Karrer, Allan E. E-172 I-203, I-204, I-403 Kashtelian, V.I. B-203, B-204 Jean, B.R. I-205 Kaski, K. I-375 Jellinek, H.G.G. B-196 Katona, Michael G. B-205, B-206, B-447, E-365 Johannessen, Ola M. A-144, E-160 Katsaros, K.B. B-207 Johnson, G.L. A-145 Katz, D.I. E-173 Johnson, J. I-206 Kauffman, Peter B-269 Johnson, J.D. A-43A, I-207, I-208 Kawamura, T. B-413 Johnson, Philip R. B-197, B-198, F-33 Kawasaki, S. B-439 Johnson, Ronald F. I-396 Keck, L.J. I-412 Jonasson, Ulf C. H-141 Keeler, Charles M. A-151 Jónsson, Borgthór H. E-161 Keller, B. C-47 Judge, C.W. I-209 Keller, E.E. B-365 Kagan, B.A. E-162, E-163, E-164, H-91 Kelley, John J. B-156 Kalafut, J. A-161 Kellogg, Thomas B. H-95 Kaleri, E.Iu. B-199 Kellogg, William W. A-152, H-96 Kamb, Barclay B-200 Kelly, J.I. I-183 Kaminski, H. E-165, E-166, H-92, I-210 Kennedy, R.A. B-330 Kan, S.I. A-146, J-27, J-28

Kan, Tze-Kong D-24, D-59, D-60, I-53, I-54, I-55, I-121

Kane, D.L. G-17

Kant, V. I-191

Kapitkin, B.T. B-201

Kapitsa, A.P. A-147, E-355, J-28

Kaplan, H.R. A-148

Ketchum, Robert D., Jr. A-153, I-211, I-212, I-213, I-214, I-215, I-216, I-217, I-218, I-219, I-220, I-378

Kennedy, R.J. B-208

Kerut, Edmund G. I-190

Ketcham, W.M. B-212

Kester, Dana R. F-34, F-35

Kerr, Arnold D. B-209, B-210, B-211

Koptev, A.P. C-69, C-70 Keys, John E. I-221, I-222, I-223 Korobova, V.A. E-181 Khaminov, N.A. E-33, J-29 Korotkevich, E.S. A-44 Kheisin, D.E. B-189, B-195, B-213, B-214, B-215, B-216, B-217, B-218, B-219, B-220, C-39, E-154, Korunov, M.M. B-228 E-174, E-175, E-176, H-97 Koslov, A.I. B-37 Khibler, U.D. E-177 (Hibler, William D., III) Koslowski, G. A-158 Khodakov, V.G. A-154 Kotliakov, V.M. A-159, A-160 Khokhlov, G.P. B-34, B-39, B-40, B-42, B-43, B-49, B-221 Kovacs, Austin A-161, B-229, D-1, D-65, D-66, D-67, D-68, D-69, D-70, D-71, D-72, D-73, D-74, Khrol, V.P. C-67, H-98, H-99, H-100 D-75, D-76, D-77, D-92, D-147, D-148, D-150, D-151, D-153, E-124, E-125, E-134, E-182, E-357, Khromtsova, M.S. H-101, H-102 E-379, F-37 Kidd, L.A. I-409 Kovalev, E.G. J-35, J-55 King, Joseph W. A-155 Kozlov, A.I. B-110, B-279, I-149 Kinosita, S. E-331 Kozlov, I.M. H-4 Kipp, Nilva G. H-124 Kozo, Thomas L. D-78, D-79 Kirillov, A.A. H-101, H-102, H-103, J-30, J-31, Kreiman, K.D. E-86 J-32, J-84 Kremer, B.A. A-162, A-163 Kiselev, Iu.G. B-222 Kristjansson, L. E-183 Kiviniemi, A. B-223 Krouse, H. Roy B-230 Kivisild, H.R. B-224 Krutskikh, B.A. A-37, A-164, A-165, E-113, F-38, Klimovich, V.M. F-36 H-105, H-155, J-19, J-24, J-36, J-37, J-56, J-65 Klopov, V.P. A-156 Kry, P.R. D-80 Kluga, A.M. B-199 Kryndin, A.N. H-106 Knapp, W.W. I-224 Kudriavaia, K.I. J-38 Knight, Charles A. B-225 Kudriavtsev, N.F. E-184 Knight, Nancy C. B-225 Kugzruk, F.K. D-3, G-1 Kniskern, Franklin E. H-104, J-33 Kuhn, P.M. I-226, I-227 Knodle, William C. J-34 Kukla, George J. C-71, C-72 Kochetov, S.V. E-178 Kukla, Helen J. C-71, C-72 Koerner, Roy M. C-68, D-61, D-62, D-63, D-64 Kunzi, K.F. I-228 Kohnen, Heinz B-226 Kupecki, V.N. F-39, J-39 Kolesov, S.A. E-179 Kupetskii, V.N. A-166, A-167, B-231, D-81, E-185,

Kol'man, O.V. E-180

Kolmogorov, A.V. B-50

Kol'tsov, V.F. E-181

Komarov, V.B. I-173, I-174

Kondratev, K.Ia. A-34, I-225

Konstantinov, Iu.B. A-157

Kurelek, William A-168

Kurskaia, A.A. C-9, C-73, C-74

G-20A, H-107, H-108, J-40, J-41

Kusunoki, Kou B-232, B-233, B-427, E-186, E-187

Kutev, V.A. I-150, I-151

Kutschale, Henry B-356

Kuzenkova, P.O. B-234

Kuznetsov, I.M. C-75

Kvinge, T. B-115

Laikhtman, D.L. E-188, H-121

Lake, R.A. B-235, B-236, B-237, B-255, C-76, F-40

Laktionov, A.F. A-169, C-24, E-109, E-114

Lakusta, E.M. A-190

Lamb, H.H. A-170, H-44

Lane, J.W. B-238

Langhorne, P. I-337

Langleben, M.P. A-171, A-217, B-239, B-240, B-241, B-242, B-243, B-351, C-77, C-78, C-79, C-80, E-189, E-190, E-191, E-192, E-193, E-297, E-299, F-41, G-21, G-22, I-229, I-323

Lapina, I.Ia. A-160

Lappo, S.D. H-110

Larin, B.V. H-111

Larsen, P. E-194

Lárusson, Magnús M. H-112

Lavender, S.T. C-28A

LaViolette, Paul E. A-172, E-137, I-230

Lavrov, V.V. B-244, B-245

Law, L.K. C-102

Lazarenko, N.N. I-231

Leahey, Douglas M. C-81, F-42

Leavitt, Eric E-57, E-195, E-196, E-197, E-198

Lebedev, A.A. C-82, E-199, H-113, H-114, H-115, H-116, H-117, H-118, H-119, H-120, J-42, J-43, J-44

Lebedev, G.A. B-246, E-200

Lebedev, V.L. G-23, G-24

Leberl, F. I-83, I-232

LeBlanc, A. B-353

Lee, A.J. E-323

Lee, Harold D-154

Lee, Yu-Chang B-363

Legen'kov, A.P. B-69, B-247, B-248, B-249, B-250, B-251, B-252, B-253, E-201, E-202, E-203, E-204, E-205, E-277, G-25, G-26

Legorov, K.L. H-121

Lenz, W. A-173

Leont'eva, A.V. I-233

Lerner, B.A. B-254

LeSchack, Leonard A. D-44, D-45, D-82, I-234, I-235

Lewis, C.F.M. D-83

Lewis, Edward L. A-174, A-175, B-235, B-237, B-255, B-256, C-83, F-29, F-40

Li, Huon D-156, E-252, E-253, E-254, E-255, I-216

Lieske, Bruce J. C-84, C-85

Likhterman, V.A. I-240

Lindsay, D.G. A-176, D-84, E-206

Lineykin, P.S. A-147

Ling, Chi-Hai B-257, D-85, D-86, E-207, E-208, E-209

Lin'kov, E.M. I-361

Lin'kov, M. I-360

Litinskii, V.A. E-210

Little, Edward M. B-258

Liu, W.S. J-54

Liubimova, E.A. C-86

Ljøen, R. E-35

Lliboutry, Louis A. E-211

Lock G.S.H. F-43, F-44

Loewe, Fritz A-177

Lofgren, Gary B-259, B-454

Logachev, V.P. I-21

Lohanick, A.W. I-215

Lorenz, Günter H-122

Losev, K.S. A-147

Losev, S.M. E-212, E-213, E-214, I-175, I-178, I-179, I-231, I-236, I-237, I-305

Loshchilov, V.S. D-33, E-202, E-215, I-87, I-88, I-174, I-238, I-239, I-240, I-241, I-242, I-413

Lowe, D.S. I-198

Lowman, P.D., Jr. I-243

Lowry, R.T. I-132, I-244, I-245

Luchininov, V.S. B-260, B-444 Markin, V.A. C-88 Marko, J.R. G-27, G-28, G-29, I-277, I-278 Lunde, T. H-123 Luukkala, M. I-324, I-325 Marshall, Norris H-127 Lynch, M.J. I-14 Marshall, S.J. B-22 Marshunova, M.S. C-21, C-89 Lyon, W. D-87 Martin, Patrick B-268, D-91 Lyons, John B. D-88, D-89 Määttänen, M. B-261 Martin, Seelye B-93, B-269, B-270, C-121, F-46, McClain, E. Paul I-6, I-246, I-247, I-248, I-249, 1-250, 1-251, 1-252, 1-253, 1-254, 1-255, 1-256, Martynova, E.A. I-279 I-257, I-258, I-259, I-260, I-261, I-262, I-366 Martynova, V.A. B-271 MacDonald, William R. I-263, I-264, I-362 Marvill, S. I-203 McDougall, Harry I-265 Maser, K.R. B-272, E-224 MacEwan, Frank I-266 Massanov, A.D. I-280 McGinnis, David F. I-247, I-267, I-366, I-405 Masterson, D.M. B-273, B-368 Mach, Iu.A. I-268 Mathieu, Guy A-183 McIntosh, J.A. A-43A, I-206, I-269, I-270, I-271, Matreci, R. I-61 I-272 McIntyre, Andrew H-85, H-124 Matsuoka, K. G-30 McKim, H.L. D-67, I-9, I-11, I-127 Matveev, D.T. I-390 McLaren, Patrick D-90 Matveeva, Z.N. F-28 McLerran, James H. I-273, I-274, J-46 Maul, George A. I-281, I-282 McLeod, Wilfred R. J-45 Mayer, Walter G. B-274, B-275, B-276, B-277 Maykut, Gary A. A-291, B-159, B-278, C-28, C-54, McMillin, D.J. B-136, B-283 c-90, c-91, c-92, c-93, c-94, c-95, c-117, c-118, C-121, D-136, D-138, E-71, E-75, I-183 McNeill, Duncan B-262 McPhee, Miles G. E-216, E-217, E-218, E-219, Meeks, D.C. I-283, I-284 E-220, E-221, E-222, E-271, E-273, E-309 Meier, Sigfried E-225, H-122 McQuillan, A.K. I-122, I-275 Melentev, V.V. I-326 Maguire, R.J. C-87 Melkonian, G.I. E-109 Maher, Ramona D-145 Melkov, F.I. C-53 Mahrenholtz, O. B-263 Mellor, Malcolm D-66, D-72, D-73, D-77, D-92 Makerova, A.T. E-391 Mendel'son, V.L. B-110, B-279, I-149 Makshtas, A.P. C-3 Mennella, R.A. I-376 Malaurie, J. E-330

Malmberg, Svend-Aage B-264, B-265, B-266, B-267, E-223, E-323, H-125

Mamaev, O.I. F-45

Manley, T. E-145

Markham, W.E. E-24, H-126, I-276, J-47, J-48

Merino, M.P. B-280 Merry, G.J. D-67

Mercer, J.H. H-128

Meshcherskaia, A.V. J-49

Metge, M. B-281

Morozov, P.T. B-129, B-133 Mettler, A.J. F-48 Morse, Frederick H. I-234 Meyer, Arno H-129 Morse, R.M. A-188 Michel, Bernard B-282, E-226, E-227, E-228, F-49, Moskal', T.N. H-131, J-50, J-51 Mikhailova, E.N. E-229 Mukherji, B. D-114, E-232, G-31 Miller, Maynard M. I-285 Muller, E.H. H-132 Miller, R.D. B-177 Munis, R.H. B-22, B-81, B-82 Milne, A.R. B-56, B-136, B-137, B-283, B-284, Murat, J.R. B-424 B-285, B-286, B-287, B-288, B-289, B-290, E-366 Murty, T.S. E-25 Miloh, T. B-382 Miloy, L. I-274 Murzin, A.I. H-133, J-2, J-52, J-53 Mustafin, N.V. A-189 Minoda, Takashi B-232, E-186 Myrup, L. E-233 Mintz, Y. H-64 Nagamoto, C.T. C-103 Mironov, L.V. I-393 Nagle, Roland I-292 Miroshnikov, M.M. I-352 Naidu, A.S. A-72 Mitchell, Murray J. H-220 Napolitano, L.G. I-102 Mitchell, Peter A. A-184 Narraway, L.M. A-190 Mobley, R.L. H-3 Naske, C.M. A-125, H-80 Mock, Steven J. D-39, D-41, D-42, D-48, D-93, D-94, E-379 Navrotskaia, S.E. F-28 Moen, Ann D. I-286 Nazarov, V.S. H-69, H-134, H-135, H-136 Moffat, John W. E-230 Nazintsev, Iu.L. B-295, B-296, B-297, C-96, C-97, D-7, D-96, G-32, G-33, H-22 Moffett, Mark B. B-147 Nazirov, M. E-5 Mohaghegh, Mohammed M. B-70, B-291, B-292, B-293, B-294 Neal, Victor T. B-302 Mohr, Tillman E-231 Needham, Susan I-293 Moiseeva, E.V. C-12 Nelson, Helen I-293, I-336 Mollard, J.D. I-287 Nelson, Richard D. B-298, B-299, B-300, B-301, E-276, I-345, I-346 Molloy, Arthur E. A-186 Nelson, Richard K. A-192 Moore, Richard K. I-288, I-289, I-290, I-308, I-310, I-311 Neralla, V.R. E-234, J-54 Morain, Stanley A. I-355 Neshyba, Steve B-302, F-52 Morecki, V.N. F-51 Neukisov, A.A. J-2 Moretskii, V.N. D-95, H-130, H-169 Nevel, Donald Eugene A-193, B-303, B-304, B-305, B-306, B-307, B-308 Morey, Rexford M. I-291 Moritz, Richard E. H-12, H-14 Newton, John L. E-65, E-235, E-236, E-237 Nguyen, V.K. B-191 Mork, M. E-103

Moroz, V.G. E-108, I-176

Niedrauer, Terren M. B-309

Nikiforov, E.G. B-161, C-56, E-109, E-114, E-238, E-239, E-240, E-350, H-137, H-138 Nikitin, M.M. E-241 Nikoforov, D.I. I-294 G-15 Nikolaenko, Iu.A. I-63 Nikolaev, Iu.V. D-98, H-139, J-35, J-55 Nikolaev, S.E. D-99, D-100 Nikolaev, S.G. A-194 Nikolaev, V.D. A-195 Nikolaeva, A.Ia. D-101, E-242, E-243, J-56 Nikol'skaia, N.A. J-57 Nilsen, Knut A. G-34 Nipcon, P. B-310 Nordberg, P. I-165 Nordberg, William I-98, I-99, I-407 Norina, A.M. A-197

Novikov, Iu.R. B-311, I-295 Novitskii, V.P. E-244

Novoselov, A.I. I-327 Novysh, V.V. I-296

Numrich, S.K. B-312 Nusser, Franz A-198

Nutt, David C. E-245

Nye, John F. B-313, B-314, B-315, B-316, B-317, D-102, E-246, E-247, E-248, E-249, I-297, I-298

Offenbacher, E.L. B-318

Ogura, H. B-191

01, M. D-135, E-332, E-334, J-78

Olausson, Eric H-141

Olbruck, G. J-57A

Olenicoff, Sergei M. A-207, A-208, A-209, A-210, C-47

Olkkonen, E. B-377

Ono, Nobuo B-319, B-320, B-321, B-322, B-323, B-324, B-325, I-201, I-300

Opdyke, Neil D. H-79

Orange, Arnold S. B-60, I-92, I-93

Oreshko, A.P. H-142

Orvig, Svenn B-36, C-98, C-99, C-125, C-126, C-127, C-128, C-129

Osmer, A.D. I-369

Ostenso, Ned A. A-91, A-126, A-169, A-211, E-320,

Osterkamp, T.E. B-176, B-310, D-103, D-104

Ostheider, Monika I-301, I-302

Ostoich, G. B-327

Ostroukhov, A.A. I-63

Oura, Hirobumi B-3, B-15, B-91, B-128, B-323, B-328, B-369, B-411, B-417, B-418, B-441, B-454, C-83, D-87, E-187, E-328

Outcalt, S.I. B-329

Overton, A. I-303

Ovsienko, S.N. E-250, E-251

Page, D.F. I-304

Pai, S.I. E-252, E-253, E-254, E-255

Paige, R.A. B-330

Palmer, W.T. B-210, E-256, E-257

Palosuo, Erkki D-105, D-106, I-324

Panfilov, D.F. B-331, B-332, B-333, B-334, B-335, B-336, B-337, G-35

Panin, G.N. B-338

Panov, V.V. B-297, C-100

Paquet, F. E-121

Paquette, R.G. B-339, E-392, G-36

Paramonov, A.I. I-305

Parashar, S.K. I-306, I-307, I-308, I-309, I-310,

Paren, J.G. B-340

Parfent'ev. V.N. I-21

Parkinson, C.L. C-101, H-216

Parmerter, R. B-96, B-341, D-26, D-107, D-108, D-109, D-110, D-111, D-112, D-113, D-114

Partch, Eric D-154

Paterson, W.S.B. C-102

Paulson, Clayton A. A-212, E-258, E-259, G-37

Pavlikov, Zh.A. E-260

Pavskii, E.I. J-58

Pearson, J.G. B-156

Pekhovich, A.I. B-342

Pence, E.A. A-83, B-104, B-105, B-139, B-140

Perham, Roscoe E. B-305

Perkin, R.G. F-29

Permenter, J.A. I-340

Persidsky, M.D. B-343

Peschanskii, I.S. A-214, A-215, B-344, B-345, G-38

Peterson, R.A. I-118

Petrov, A.N. B-108, B-112

Petrov, I.G. A-215, A-216, B-199, B-346

Peyton, Harold R. B-347, B-348, B-349

Piacsck, Steve A. E-383

Pichette, P.R. E-230

Pickett, R.L. H-143

Pister, K.S. D-115

Plona, T.J. B-277

Podol'skaya, G.I. D-98

Poe, G.A. I-135, I-137, I-138, I-283, I-313, I-314

Pogodin, G.K. I-73

Pogosian, H.P. H-144

Poland, Fred H-145

Poliakov, A.P. B-143, E-36, I-68

Poliakova, T.V. B-254

Popham, R.W. I-315, I-316

Popov, I.K. B-246, B-254

Porter, W.J. I-49

Potocsky, Gabriel J. H-104, I-317, J-59

Poulin, Ambrose O. I-188, I-318, I-319, I-320, I-321, I-322

Pounder, Elton R. A-171, A-217, B-3, B-7, B-85, B-239, B-240, B-351, B-352, B-353, B-354, B-355, E-189, E-191, E-261, I-229, I-323

Pousi, T. I-324, I-325

Pozniak, I.I. B-203

Prasad, B. E-262

Prentiss, David B-356

Priamikov, S.M. G-39

Pritchard, Robert S. B-357, B-358, E-67, E-72, E-73, E-75, E-263, E-264, E-265, E-266, E-267, E-268, E-269, E-270, E-271, E-272, E-273, E-293

Prodi, F. C-103

Proskuriakov, B.V. A-218, B-359

Pruppacher, Hans R. B-360

Pullen, T.C. A-251

Purrett, L. A-219

Pyron, Berry O. I-126

Quam, Louis O. A-220

Quon. D. F-44

Rabinovich, Iu.I. I-57, I-326, I-327, I-350

Radikevich, V.M. H-121

Ragle, R.H. D-89

Rakipova, L.R. H-146, H-147

Ralston, T.D. E-274

Ramm, N.S. I-88

Ramseier, René O. B-361, B-443, I-96, I-101, I-102, I-104, I-107, I-112, I-161, I-226, I-283, I-284, I-304, I-328, I-329, I-330, I-331

Rango, Albert I-129, I-332, I-333

Rankin, D.A. E-60

Rasmussen, Knud J. A-221

Rasmussen, Lowell A. D-20, D-22, E-208

Reed, G.N. I-2

Reed, John C. A-222, B-77, B-192, B-299, D-27, D-72, D-132, E-72, E-122, E-382, G-40, G-46, I-235, I-404, J-17, J-67

Reeh, Niels B-362, D-116

Regula, H. I-334

Reimnitz, Erk D-117, E-275, G-4, I-41, I-335

Reismann, Herbert B-363

Rhoads, E.M. B-364

Richards, V. B-343

Richardson, Charles B-365, B-366

Ridings, T. I-337

Richl, N. B-90, B-367

Rigby, Fred A. D-118

Roberts, Brian A-25, A-26

Roberts, Thomas D. I-293, I-336

Robin, G. de Q. D-119, I-408

Rodewald, Martin H-148, H-149

Rodionov, B.N. I-196

Roeder, J.A. E-392

Roeed, L.P. E-103

Rogers, Jeffrey C. E-276, G-40, H-12, H-150, H-151, J-60

Romanov, M.A. E-113, E-204, E-277

Romanov, V.F. E-278, H-152

Romanovich, Z.S. A-169

Roots, E.F. A-225, D-120, E-279

Rose, G.C. I-391

Rose, G.D. B-368

Roselman, I.C. B-318

Rosenfeld, A. I-156

Ross, Bernard B-164, B-369, B-370, B-371, B-372, B-373

Rossiter, James R. I-337

Rothrock, D.A. B-99, D-121, D-138, E-68, E-71, E-280, E-281, E-282, E-283, E-284, E-285, E-286, E-287, E-288, E-289, I-183

Roulet, R.R. C-104, C-105

Rouse, J.W., Jr. D-122, I-338, I-339, I-340

Ruskey, F. I-134

Rutkowicz, Stanislaw H-46

Ruttenberg, S. I-183

Ryvlin, A.Ia. B-203, B-204, B-374, B-375, D-15, F-13

Ryzhakov, L.Iu. J-61

Sabatini, Romeo R. I-359, J-62

Sabbagh, E.N. H-158

Sackinger, William M. A-226, B-300, B-376, D-128, D-131, E-276, G-40, I-90, I-346, J-63

Sadler, H. Eric E-290

Sager, G. F-53

Sakharov, V. J-64

Sala, I. B-377

Salomonson, V.V. I-168

Samoilenko, Vladimir A-227

Samuelson, R.E. I-315, I-316

Sanderson, R.M. E-291, H-153

Sandler, S.S. I-56

Sano, I. F-69

Santeford, Henry S. A-228, B-230, B-462, C-124, D-42, G-8, I-28, I-93, I-127, I-167, I-192, I-260, I-276, I-311, J-48

Santsevich, T.I. J-65

Sarma, T.S. C-136

Sarukhanian, E.I. A-58, H-73, H-74, H-139, H-154, H-155

Sater, J.E. A-60, A-75, A-112, A-222, A-229, A-230, A-231, A-232, B-20, B-77, B-192, B-225, B-299, B-349, C-120, D-27, D-72, D-132, E-38, E-51, E-72, E-122, E-292, E-298, E-304, E-382, G-40, G-46, H-20, I-220, I-235, I-404, J-17, J-67

Savel'ev, B.A. B-378, B-379, F-54

Savin, S.M. D-88

Savko, N.F. F-3

Sawada, T. I-341

Schanda, E. I-342

Schaus, R.H. C-50, C-106

Schell, I.I. H-156, H-157, H-158, H-159

Schell, J.A. I-339, I-340

Scherhag, R. H-160, H-161

Schindler, John F. E-292

Schmidt, E. G-41

Schmugge, T. I-162, I-165, I-166

Schnell, R.C. F-55

Schule, J.J., Jr. C-107, C-137

Schwaegler, Richard T. E-263, E-293, E-294, E-295

Schwarz, J. A-233, B-380, B-381, B-382

Schwerdtfeger, Peter H-162

Schytt, V. H-163

Scott, H.D. B-61

Seidensticker, R.G. B-383

Seifert, R.D. D-103, D-104, G-17

Seifert, W.J. D-84, E-297

Seim, Sandra E. A-172

Seliga, T.A. C-59

Semtner, A.J., Jr. H-164, H-216

Senior, C. E-298

Seniukov, V.L. J-57

Sergin, S.Ia. A-237

Sergin, V.Ia. H-70, H-165

Seriakov, E.I. J-38

Serikov, M.I. B-384

Shah, S.R. B-104

Shamont'ev, V.A. A-238, B-386, C-108

Shamraev, Iu.I. J-1

Shapiro, Lewis H. B-180, B-387, D-123, D-124, D-125, F-56, F-57, H-166, I-85, I-345, I-346, I-347

Shapiro, N.B. E-229

Sharikov, Iu.D. I-414

Sharkov, E.A. I-57

Sharma, G.D. E-385

Shatalina, I.N. B-342

Shaver, Ralph B-388

Shaw, D.G. A-72

Shaw, David M. C-30, C-31

Shaw, E. I-348

Shaw, G. C-62

Shchukin, G.G. I-326, I-327, I-350

Sheehy, W. B-157

Sherman, John W., III A-92, I-48, I-349

Shesterikov, N.P. C-20, C-109, C-110, C-111, D-12, F-11, F-58, J-56

Shesteperov, I.A. B-389

Shifrin, K.S. I-350

Shifrin, L.S. A-64

Shilin, B.V. I-351, I-352

Shil'nikov, V.I. G-42

Shirasawa, K. E-299

Shirokov, K.P. E-88, I-353

Shoemaker, B.H. A-239

Short, Andrew D. E-300, F-59, G-43, G-48

Shpaikher, A.O. A-240, A-241, B-390, B-391, C-112, E-240, E-301, F-63, H-137, H-167, H-168, H-169, H-170, H-171, H-172, H-173, H-174, H-175, H-176, H-177, H-178

Shuliakovskii, L.T. C-113

Shumilov, A.V. F-45, F-60

Shvaishtein, Z.I. B-392

Shver, Ts.A. H-30

Sidhu, G. B-164, B-372

Sigfúsdóttir, A.B. H-180

Sigtryggsson, Hlynur F-61, H-181, H-182

Sigurdsson, Flosi Hrafn H-183, H-184

Sigurdsson, Pétur I-354

Simonett, David S. I-355

Simonov, V.V. F-62

Simpson, Lloyd S. J-21

Singer, S. Fred A-152

Sinha, A.K. I-356, I-357

Sinha, N.K. B-393

Siniurin, Iu.N. E-153, E-303, I-358, J-71

Sinotin, V.I. E-302

Sissala, John E. I-359

Skiles, Frank L. E-298, E-304

Skov, Niels Aage H-185

Skriptunova, L.I. J-38

Sleptsov-Shevlevich, B.A. H-195, H-209, H-210

Slesarenko, Iu.E. B-125, B-394, B-395, B-396

Slessers, Martin A. A-242

Smallwood, Michael D. I-25, I-34, I-39

Smetannikova, A.V. C-33, E-89, E-305, F-23, F-24, F-25, J-19

Smirle, S.M. A-42

Smirnov, E. I-360

Smirnov, G.E. B-28, B-31, B-47

Staelin, D.H. I-228 Smirnov, N.P. H-73, H-74, H-154, H-155 Staib, Bjørn O. A-245 Smirnov, S.A. B-28, B-31, B-47 Stalinski, P. B-7 Smirnov, V.I. B-397, B-398, J-53, J-72, J-73, Starheim, O.K. B-410 Smirnov, V.N. B-399, B-400, B-401, B-402, B-403, B-404, I-361 Stateman, Murray J. A-246, A-247, A-248 Stearns, L.P. I-226, I-227 Smith, C.L. E-306 Stefánsson, Unnsteinn E-323, F-61, H-189 Smith, J. Dungan E-62, E-63, E-64, E-307, E-308, E-309, E-310, E-311, E-312, G-37, G-44 Stehle, Nancy S. B-411, F-48, F-67 Smith, J.L. A-228, B-230, B-462, C-124, D-42, G-8, I-28, I-93, I-127, I-167, I-192, I-260, I-276, Steinbakke, P. I-392 I-311, J-48 Stepaniuk, I.A. F-21 Smith, Paul A. E-313 Stepanova, Nina A. H-190 Smith, Stuart D. C-115, E-17, E-18, E-19, E-20, E-21, E-22, E-314, E-315 Stewart, Michael K. B-412 Stewart, R.W. A-250 Smith, Willard J. A-243, A-244 Snellman Fabricius, Jens E-316 Steyn, B. B-83 Stigter, C. B-83 Sobchenko, E.A. J-74 Sobczak, L.W. E-317 Stogryn A. I-139, I-313, I-314 Soboleva, D.R. F-63 Storrs, A.H.G. A-251 Sodhi, D.S. D-126, E-318, E-319 Streten, N.A. I-363 Strilchuk, A. B-281 Sokolov, A.L. E-320, J-36, J-37, J-65, J-75 Sokolov, I.N. J-76 Stringer, J.R. A-252 Sokolova, E.K. C-40 Stringer, William J. D-128, D-129, D-130, D-131, D-132, D-133, E-324, I-364 Sokol'skii, B.P. J-77 Strome, W.M. I-160 Solomon, Harold B-405, E-321, E-322, F-64, F-65 Strong, Alan E. I-247, I-130, I-365, I-366 Sørensen, C. D-127 Strübing, K. E-325, E-326, I-367, I-368 Sorkina, A.I. H-186, H-187 Super, A.D. I-369 Southhard, R.B. I-362 Suzuki, Y. B-193, E-327, E-328, E-331 Sovalkov, L.I. B-129, B-133 Sweers, H.E. E-223 Spanogle, Dennis I-197 Swithinbank, Charles A-25, A-26, D-134, I-370, Spears, Linda F-31 I-408 Spetzler, H.A.W. B-406, B-407 Sychev, V.I. E-329, F-22 Spichkin, V.A. C-114, G-45, H-103, J-31, J-32 Spitsyn, V.A. B-131, B-135, B-271, I-69, I-279

Tabata, Tadashi B-10, B-193, B-413, B-414, B-415, B-416, B-417, B-418, B-449, D-135, E-330, E-331, E-332, E-333, E-334, E-335, I-371, J-78 Taggart, C. I-372

Takizawa, T. B-413, E-336 Tamburi, A.J. D-88, D-89 Tankin, R.S. F-26, F-27

Spooner, G.F. E-81

Spyker, J.W. B-106

Squire, V.A. B-409

Sprenger, Robert M. B-408

Tanuma, Kunio B-324

Tarbeev, Iu.V. B-419

Tareeva, A.M. H-42

Tatinclaux, J.C. B-420

Tauriainen, M.J. B-301, B-421

Taylor, J.D. E-25

Taylor, V. Ray I-74

Teytel'baum, K.A. E-305

Temnikov, S.N. I-373

Teuscher, L.H. B-422

Thomas, D.R. I-298

Thompson, G.E. I-122, I-132

Thompson, T.W. I-374

Thomsen, H. A-257

Thomson, R.E. G-27, G-28, G-29

Thorndike, Alan S. A-59, A-258, A-291, B-268, C-90, D-91, D-136, D-137, D-138, E-262, E-288, E-337, E-38, E-39, E-340, E-341, E-342

Thorpe, M.R. C-115

Tikhonov, Iu.P. B-134

Timerev, A.A. C-20, C-42, C-75, C-116

Timokhov, L.A. B-423, D-139, E-106, E-107, E-167, E-168, E-179, E-238, E-239, E-260, E-343, E-344, E-345, E-346, E-347, E-348, E-349, G-39

Tinawi, R. B-424

Tiuri, M. I-375

Toimil, L. D-117

Tolstikov, Evgeni A-259

Tooma, S.G., Jr. I-212, I-216, I-376, I-377, I-378

Traetteberg, A. B-178, B-425

Trammel, Michael D. D-10, D-11

Trangeled, Svend E-353, E-354

Treshnikov, A.F. A-38, A-39, A-189, A-194, A-215, A-241, A-260, A-261, A-262, A-263, A-264, A-265, A-266, A-267, A-268, A-269, A-270, A-271, A-272, A-273, A-274, A-306, B-62, B-63, B-64, B-65, B-155, B-251, B-398, C-22, C-26, C-75, C-110, C-112, D-12, D-99, E-8, E-29, E-31, E-94, E-158, E-242, E-347, E-348, E-350, E-351, E-352, F-2, F-11, F-58, F-63, G-10, G-18, H-72, H-103, H-105, H-168, H-174, H-191, H-192, H-209, I-69, I-86, I-237, I-238, J-23, J-37, J-52, J-61, J-72, J-84

Trexler, D.T. I-136, I-137, I-138

Tripolnikov, V.I. B-36

Tripol'nikov, V.P. B-33, B-35, I-64, I-66, I-72

Tripp, R.B. B-426, B-427

Trofimenkoff, P. B-281

Trowbridge, R. A-275

Trushina, G.V. E-168

Trutko, T.B. H-193

Tryde, P. B-428

Tsurikov, V.L. A-238, A-276, A-277, A-278, B-429, B-430, B-431, B-432, B-433, B-434, B-435, B-436, B-437, E-355, F-68, I-379, I-380

Tsurikova, A.P. B-435, B-437

Tsyganov, I. E-356

Tuchkov, L.T. B-37, B-438

Tucker, W.B., III D-41, D-78, D-140, D-146, E-127, E-128, E-131, E-132, E-133, E-135, E-182, E-357, E-358, I-195, I-377, I-402

Tunnell, G.A. H-194

Turekian, K.K. H-79

Twitchell, P.F. E-118, E-119

Tyabin, N.I. H-195

Tyree, David M. A-28

Uda, M. A-279

Uglev, V.D. B-250, E-203, E-205, E-372, E-375

Umano, S. B-439

Underwood, Dorothy A-280

Untersteiner, Norbert A-291, A-292, A-293, A-294, A-295, A-296, A-297, A-298, A-299, A-300, A-301, A-302, B-100, B-440, B-441, C-93, C-94, C-117, C-118, C-119, C-120, C-121, C-122, D-85, E-49, E-207, E-258, E-362, H-197, H-198, I-383, I-384, I-385, I-386

Uralov, N.A. J-42

Uralov, N.S. C-82, E-199, E-363, H-113, H-116, H-118, H-119, H-199

Uzu, Y. F-69

Valeur, Hans H. A-303, A-304, E-364, H-200

Vali, G. F-55

Vance, George P. I-388, I-389

Vangengeim, G.Ia. C-24, E-109, E-114

Van Steenburgh, W.E. A-28

Vant, Malcolm Roy B-442, B-443

Vasil'ev, K.P. I-390

Vasil'ev, S.S. B-444

Vaudrey, K.D. B-205, B-445, B-446, B-447, B-448, E-365

Venkatesh, S. E-234, J-54

Verrall, R.I. E-366

Veziroglu, T. Nejat I-17

Vickers, R.S. I-391

Vilmundarson, Thórhallur H-201, H-202

Vinieratos, Edward R. C-123

Vinje, Torgny E. E-367, E-368, E-369, E-370, E-371, H-203, H-204, H-205, H-206, H-207, H-208, I-392

Vlasova, M.G. H-186

Voevodin, V.A. I-238, I-393

Volkov, N.A. A-38, A-51, A-260, A-305, A-306, E-48, E-372, E-373, E-374, E-375, H-209, H-210, H-211, I-86, J-84, J-85, J-86, J-87, J-88, J-89

Volkov, V.A. H-21

Vonder Haar, Thomas H. C-124

Vorob'ev, V.N. E-376, E-377, H-212

Voronov, P.S. E-373

Voskresenskii, A.V. H-191

Vowinckel, E. C-98, C-125, C-126, C-127, C-128, C-129

Wadhams, Peter A-307, D-142, D-143, D-144, I-394, I-395

Waite, Amory H. I-396

Wakahama, Gorow B-449

Wakatsuchi, M. B-450

Walden, H. H-213

Walker, E.R. B-235, B-236, B-256

Walker, Ellen I-397

Walker, G.W. A-190

Walker, H.J. B-451, B-452, G-46, G-47

Walker, J.C.F. B-340

Walsh, John E. H-214, J-67, J-90, J-91

Walters, C.D., Jr. E-378

Ward, W. A-308

Warshaw, Michael H-215

Washington, William M. C-101, H-216

Watanabe, Kantaro I-398

Weaver, Ronald J. I-112

Weaver, Ronald L. D-58

Weber, J.E. C-131

Webster, W.J. I-95, I-399

Webster, W.J., Jr. I-170

Weeks, Tim D-145

Weeks, Wilford F. A-175, A-193, A-312, A-313, B-72, B-74, B-173, B-176, B-229, B-259, B-380, B-454, B-455, B-456, B-457, B-458, B-459, B-460, B-461, B-462, B-463, D-1, D-48, D-50, D-75, D-76, D-146, D-147, D-148, D-149, D-150, D-151, D-152, D-153, E-124, E-125, E-128, E-134, E-135, E-182, E-357, E-379, I-96, I-101, I-102, I-107, I-195, I-328, I-400, I-401

Welch, Michael D-154

Weller, Gunter E. A-301, A-314, A-315, B-310, C-51, C-60, C-61, C-62, C-132, C-133, C-134, C-135, E-287, F-70, H-95, H-96, H-158, I-164, I-249

Wells, R.D. A-316

Welsh, J.P. I-269, I-402, I-409

Wendler, Gerd D-155, E-380, H-217, H-218, I-3, I-4, I-403

Westhall, V.H. D-140, D-156

Westphal, K.O. F-71

Wetherington, R.D. I-126

Wetzel, V.F. I-404

Weyl, Peter K. H-219, H-220, H-221

Whillans, I.M. A-59

Wiesnet, Donald R. I-405, I-406

Wilheit, T.T. I-162, I-167, I-170, I-407

Wilimovsky, N.J. A-317

Willand, James H. I-26, I-30, I-31, I-35, I-40

Williams, D. I-134

Williams, D.P. I-139

Williams, Elizabeth I-408

Williams, F.M. E-381

Williams, G.P. A-318, H-222

Williamson, T.C. B-158

Wilson, H.P. E-382

Wilson, N.W. C-136

Wiseman, William J., Jr. D-157, F-59, G-43, G-48

Witting, James E-383

Wittmann, Walter I. A-319, C-107, C-137, C-138, D-149, D-158, E-298, E-384, I-213, I-214, I-219, I-220, I-285, J-67, J-92

Wolfe, J.N. A-317

Woodcock, A.H. G-49

Woolever, Gerald F. I-409

Wooster, W.S. B-464

Worsfold, Richard D. I-410

Wright, B.D. B-465

Wright, F.F. B-258, E-385

Wu, C.Y. B-420

Wu, Jin E-386

Yakovlev, G.N. See Iakovlev, G.N.

Yakovlev, V.N. See Iakovlev, V.N.

Yankina, Z.S. C-112

Yegorov, K.L. See Egorov, K.L.

Yeremin, N.N. See Eremin, N.N.

Yerkes, M. I-90

Young, B.G. I-411

Young, C. Wayne B-469, I-269, I-270, I-271, I-272, I-412

Yurokin, A.I. See Iurokin, A.I.

Zablotskii, G.A. C-3

Zaets, P.G. I-73

Zagorodnikov, A.A. I-52, I-413

Zakharov, V.F. A-37, E-390, G-50, G-51, G-52, H-36, H-223, H-224, H-225, H-226, H-227, H-228, H-229

Zalogin, B.S. E-391

Zavatti, Silvio A-325

Zdanovich, V.G. I-414

Zhidkikh, V.M. B-342

Zhmurko, V.Ia. I-415

Zhukovskaia, N.A. E-89

Zimmerman, L.W. E-118, E-119

Zuberbuhler, W.J. E-392

Zubkovich, S.G. E-393

Zubov, N.N. E-394

Zwally, H.J. I-111, I-171

USCOMM-NOAA-ASHEVILLE, N.C.-6/78/1100