Soil Moisture Active Passive (SMAP) Mission

Level 3 Freeze-Thaw Passive Product Specification Document

Release 2

R. Scott Dunbar

May 31, 2018

JPL D-56293

Paper copies of this document may not be current and should not be relied on for official purposes. The current version is in the Product Data Management System (PDMS).

National Aeronautics and Space Administration



Jet Propulsion Laboratory 4800 Oak Grove Drive Pasadena, California 91109-8099 California Institute of Technology

(c) 2016 California Institute of Technology. Government sponsorship acknowledged.

Soil Moisture Active Passive (SMAP) Level 3 Freeze-Thaw Passive Product Specification Document

Release 2

| Prepared by: | | |
|--|------|--|
| R. Scott Dunbar SMAP Algorithm Development Team | Date | |
| Approved by: | | |
| Maher Hanna SMAP SDS Project Element Manager | Date | |
| Simon Yueh SMAP Project Scientist | Date | |

DOCUMENT CHANGE LOG

| REVISION | DATE | SECTIONS CHANGED | REASON FOR CHANGE (ECR #) |
|-----------------|---------------------|---------------------|---|
| DRAFT | 10 November 2015 | | Initial DRAFT based on L3_FT_A |
| Initial Release | 15 November 2016 | | Initial release version for R14 data release |
| Release 2 | 31 May 2018 | Sections 4.5, 4.6 | Release 2 version for R16, product augmented with global projection data group. |
| | | | |
| | | | |
| | | | |
| | | | |
| | | | |
| | | | |
| | | | |
| | | | |
| | | | |
| | | | |
| | | | |
| | | | |
| | | | |
| | | | |

TBD, TBR, TBS LOG

| Section/Page | Description | Due Date |
|--------------|-------------|-----------------|
| | | |
| | | |
| | | |
| | | |
| | | |
| | | |
| | | |
| | | |
| | | |

TABLE OF CONTENTS

| 1 | INTR | ODUCT | 11ON | . 8 |
|---|-------|--------|----------------------|-----|
| | 1.1 | Ident | tification | . 8 |
| | 1.2 | Scope | e | . 8 |
| | 1.3 | The S | SMAP Mission | . 8 |
| | 1.4 | Data | Products | 11 |
| | 1.5 | L3_F | T_P Overview | 12 |
| 2 | DATA | 4 PROD | DUCT ORGANIZATION | 14 |
| | 2.1 | File F | Format | 14 |
| | 2.2 | HDF5 | 5 Notation | 14 |
| | 2.2. | 1 | HDF5 File | 14 |
| | 2.2.2 | 2 | HDF5 Group | 14 |
| | 2.2.3 | 3 | HDF5 Dataset | 15 |
| | 2.2.4 | 4 | HDF5 Datatype | 15 |
| | 2.2. | 5 | HDF5 Dataspace | 16 |
| | 2.2.6 | 6 | HDF5 Attribute | 16 |
| | 2.3 | SMAI | P File Organization | 16 |
| | 2.3.3 | 1 | Structure | 16 |
| | 2.3.2 | 2 | Data | 16 |
| | 2.3.3 | 3 | Element Types | 17 |
| | 2.3.4 | 4 | File Level Metadata | 18 |
| | 2.3.5 | 5 | Local Metadata | 18 |
| | 2.4 | Data | Definition Standards | 19 |
| | 2.4.3 | 1 . | Array Representation | 20 |
| | 2.5 | Fill/G | Sap Values | 21 |
| | 2.6 | Flexi | ble Data Design | 22 |
| 3 | EASE | 2 GRID |) | 24 |
| 4 | PROE | DUCT D | DEFINITION | 27 |
| | 4.1 | Over | view | 27 |
| | 4.2 | Produ | uct Names | 27 |
| | 4.3 | Volur | me | 28 |

| 4.4 | L3_F | T_P Product Metadata | 28 |
|-----|------|-------------------------------|----|
| 4.5 | Data | a Structure | 35 |
| 4.6 | L3_F | T_P Element Definitions | 39 |
| 4.6 | .1 | altitude_dem | 39 |
| 4.6 | .2 | altitude_std_dev | 39 |
| 4.6 | .3 | data_sampling_density | 39 |
| 4.6 | .4 | EASE_column_index | 39 |
| 4.6 | .5 | EASE_row_index | 40 |
| 4.6 | .6 | freeze_reference | 40 |
| 4.6 | .7 | freeze_thaw | 40 |
| 4.6 | .8 | freeze_thaw_time_seconds | 40 |
| 4.6 | .9 | freeze_thaw_time_utc | 40 |
| 4.6 | .10 | FT_SCV_threshold | 41 |
| 4.6 | .11 | landcover_class | 41 |
| 4.6 | .12 | latitude | 42 |
| 4.6 | .13 | longitude | 42 |
| 4.6 | .14 | normalized_polarization_ratio | 42 |
| 4.6 | .15 | open_water_body_fraction | 42 |
| 4.6 | .16 | reference_image_threshold | 42 |
| 4.6 | .17 | retrieval_algorithm_flag | 43 |
| 4.6 | .18 | retrieval_qual_flag | 43 |
| 4.6 | .19 | surface_flag | 44 |
| 4.6 | .20 | tbh_error | 45 |
| 4.6 | .21 | tbh_mean | 45 |
| 4.6 | .22 | tbh_qual_flag | 46 |
| 4.6 | .23 | tbv_error | 47 |
| 4.6 | .24 | tbv_mean | 47 |
| 4.6 | .25 | tbv_qual_flag | 48 |
| 4.6 | .26 | thaw_reference | 49 |
| 4.6 | .27 | transition_direction | 49 |
| 4.6 | .28 | transition_state_flag | 50 |

JPL D-56293 SMAP L3 Freeze-Thaw Passive Product Specification Document

| 5 | REFE | RENCES | 51 |
|---|------|---------------------------------------|----|
| | 5.1 | Requirements | 51 |
| | 5.2 | Plans | 51 |
| | 5.3 | Algorithm Theoretical Basis Documents | 51 |
| | 5.4 | Product Specification Documents | 52 |
| | 5.5 | Others | 53 |
| 6 | APPE | NDIX A: ACRONYMS AND ABBREVIATIONS | 55 |

1 INTRODUCTION

1.1 Identification

This is the Product Specification Document (PSD) for the Level 3 Freeze-Thaw Passive Product for the Science Data System (SDS) of the Soil Moisture Active Passive (SMAP) project. The product provides gridded daily north polar and global composite grids of SMAP freeze-thaw retrievals, ancillary data, and quality-assessment flags on a 36-km Earth-fixed grid.

1.2 Scope

This document describes the file format and data contents of the Level 3 Freeze-Thaw Passive Product (hereafter referred to as 'L3_FT_P' for brevity) for external software interfaces. The SMAP Science Data Management and Archive Plan Document provides a more comprehensive explanation of this product within the context of the SMAP instrument, algorithms, and software.

1.3 The SMAP Mission

The SMAP mission combines passive (radiometer) and active (radar) observations to provide global mapping of soil moisture and freeze/thaw state with unprecedented accuracy, resolution, and coverage. The resulting space-based hydrosphere state measurements will improve:

- Understanding of the processes that link the terrestrial water, energy and carbon cycles
- Estimate of global water and energy fluxes at the land surface
- Measurement of net carbon flux in boreal landscapes
- Weather and climate forecast skill
- Flood prediction and drought monitoring capabilities

Table 1 is a summary of the SMAP instrument functional requirements derived from its science measurement needs. The goal is to combine the various positive attributes of the radar and radiometer observations, including spatial resolution, sensitivity to soil moisture, surface roughness, and vegetation, to estimate soil moisture at a resolution of 10 km and freeze-thaw state at a resolution of 1-3 km.

Table 1: SMAP Mission Requirements

| Scientific Measurement Requirements | Instrument Functional |
|--|---|
| G 1735 A | Requirements |
| Soil Moisture: | L-Band Radiometer (1.41 GHz) : |
| ~± 0.04 cm ³ /cm ³ volumetric accuracy (1- | Polarization: V, H, T ₃ , and T ₄ |
| sigma) in the top 5 cm for vegetation water | Resolution: 40 km |
| content $\leq 5 \text{ kg/m}^2$ | Radiometric Uncertainty*: 1.3 K |
| Hydrometeorology at ~10 km resolution | L-Band Radar (1.26 and 1.29 GHz): |
| Hydroclimatology at ~40 km resolution | Polarization: VV, HH, HV (or VH) |
| | Resolution: 10 km |
| | Relative accuracy*: 0.5 dB (VV and |
| | HH) |
| | Constant incidence angle** between |
| | 35° and 50° |
| Freeze/Thaw State: | L-Band Radar (1.26 GHz & 1.29 |
| Capture freeze/thaw state transitions in | GHz): |
| integrated vegetation-soil continuum with two- | Polarization: HH,VV,VV+HH |
| day precision at the spatial scale of landscape | Resolution: 3 km |
| variability (~3 km) | Relative accuracy*: 0.7 dB (1 dB per |
| • ` ` ' | channel if 2 channels are used) |
| | Constant incidence angle** between |
| | 35° and 50° |
| Sample diurnal cycle at consistent time of day | Swath Width: ~1000 km |
| (6 am/6 pm Equator crossing); | Minimize Faraday rotation |
| Global, ~3 day (or better) revisit; | (degradation factor at L-band) |
| Boreal, ~2 day (or better) revisit | |
| Observation over minimum of three annual | Baseline three-year mission life |
| cycles | |
| * Includes precision and calibration stability | |
| ** Defined without regard to local topographic v | variation |

The SMAP instrument incorporates an L-band radar and an L-band radiometer that share a single feed horn and parabolic mesh reflector. As shown in Figure 1, the reflector is offset from nadir and rotates about the nadir axis at 14.6 rpm (nominal), providing a conically scanning antenna beam with a surface incidence angle of approximately 40°. The provision of constant incidence angle across the swath simplifies data processing and enables accurate repeat-pass estimates of soil moisture and freeze/thaw change. The reflector has a diameter of 6 m, providing a radiometer 3 dB antenna footprint of 40 km (root-ellipsoidal-area). The SMAP radar ceased operation on July 7, 2015. The radiometer data continues to be collected globally during both ascending and descending passes.

To obtain the desired high spatial resolution, the radar employs range and Doppler discrimination. The radar data can be processed to yield resolution enhancement to 1-3 km spatial resolution over the outer 70% of the 1000-km swath. Data volume constraints prohibit the downlinking of the entire radar data acquisition. Radar measurements that enable high-

resolution processing will be collected during the morning overpass over all land regions as well as over surrounding coastal oceans. During the evening overpass, data north of 45° N will be collected and processed to support robust detection of landscape freeze/thaw transitions. The SMAP baseline orbit parameters are:

- Orbit altitude: 685 km (2-3 day average revisit globally and 8-day exact repeat)
- Inclination: 98 degrees, sun-synchronous
- Local time of ascending node: 6 pm (6 am descending local overpass time)

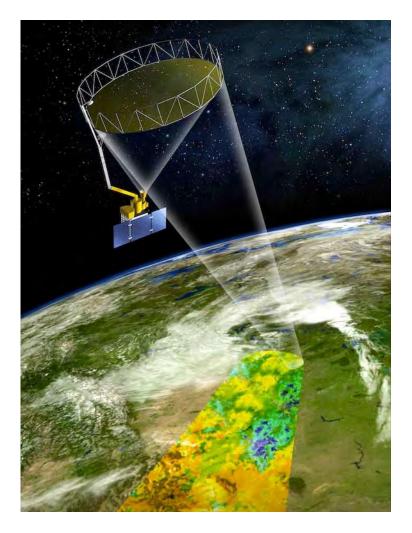


Figure 1: The SMAP mission concept consists of an L-band radar and radiometer sharing a single spinning 6-m mesh antenna in a sun-synchronous dawn / dusk orbit.

The SMAP radiometer measures the four Stokes parameters, T_H, T_V, T₃, and T₄ at 1.41 GHz. The T_H and T_V channels are the pure horizontally and vertically polarized brightness temperatures. The cross-polarized T₃-channel measurement can be used to correct for possible Faraday rotation caused by the ionosphere. Mission planners expect that the selection of the 6 am sun-synchronous SMAP orbit should minimize the effect of Faraday rotation.

Anthropogenic Radio Frequency Interference (RFI), principally from ground-based surveillance radars, can contaminate both radar and radiometer measurements at L-band. Early measurements and results from ESA's Soil Moisture and Ocean Salinity (SMOS) mission indicate that in some regions RFI is present and detectable. The SMAP radar and radiometer electronics and algorithms include design features to mitigate the effects of RFI. The SMAP radar utilizes selective filters and an adjustable carrier frequency to tune to predetermined RFI-free portions of the spectrum while on orbit. The SMAP radiometer will implement a combination of time and frequency diversity, kurtosis detection, and use of T4 thresholds to detect and where possible mitigate RFI.

1.4 Data Products

The SMAP mission will generate 22 different data products. The products represent four levels of data processing. Level 1 products contain instrument related data. Level 1 products appear in granules that are based on half orbits of the SMAP satellite. The Northernmost and Southernmost orbit locations demarcate half orbit boundaries. Level 2 products contain output from geophysical retrievals that are based on instrument data. Level 2 products also appear in half orbit granules. Level 3 products contain global output of the Level 2 geophysical retrievals for an entire day. Level 4 products contain output from geophysical models that employ SMAP data.

Table 2 lists the standard SMAP data products. The table specifies two sets of short names. The SMAP Mission product short names were adopted by the SMAP mission to identify products. Users will find those short names in SMAP mission documentation, SMAP product file names and in the product metadata. The Data Centers will use ECS short names to categorize data products in their local databases. ECS short names will also appear in SMAP product metadata.

Table 2: Standard SMAP data products

| Product | Description | Gridding (Resolution) | Latency** | | |
|----------------|--|--------------------------|---------------|-----------------------------------|--|
| L1A_Radiometer | Radiometer Data in Time-Order | - | 12 hrs | | |
| L1A_Radar | Radar Data in Time-Order | - | 12 hrs | | |
| L1B_TB | Radiometer T _B in Time-Order | (36x47 km) | 12 hrs | | |
| L1B_TB_E | Radiometer T _B Optimally Interpolated on EASE2.0 grid | 9 km | 12 hrs | Instrument Data | |
| L1B_S0_LoRes | Low Resolution Radar go in Time-Order | (5x30 km) | 12 hrs | | |
| L1C_S0_HiRes | High Resolution Radar g_a in Half-Orbits | 1 km (1-3 km) | 12 <u>hrs</u> | | |
| L1C_TB | Radiometer T _B in Half-Orbits | 36 km | 12 hrs | | |
| L1C_TB_E | Radiometer T _B in Half-Orbits, Enhanced | 9 km | 12 hrs | | |
| L2_SM_A | Soil Moisture (Radar) | 3 km | 24 hrs | | |
| L2_SM_P | Soil Moisture (Radiometer) | 36 km | 24 hrs | Science Data (Half-Orbit) | |
| L2_SM_P_E | Soil Moisture (Radiometer, Enhanced)) | 9 km | 24 hrs | | |
| L2_SM_AP | Soil Moisture (Radar + Radiometer) | 9 km | 24 hrs | | |
| L2_SM_SP | Soil Moisture (Sentinel Radar + Radiometer) | 3 km | Best effort | | |
| L3_FT_A | Freeze/Thaw State (Radar) | 3 km | 50 hrs | | |
| L3_FT_P | Freeze/Thaw State (Radiometer) | 36 km | 50 hrs | | |
| L3_FT_P_E | Freeze/Thaw State (Radiometer, Enhanced) | 9 km | 50 hrs | | |
| L3_SM_A | Soil Moisture (Radar) | 3 km | 50 hrs | Science Data (Daily Composite) | |
| L3_SM_P | Soil Moisture (Radiometer) | 36 km | 50 hrs | | |
| L3_SM_P_E | Soil Moisture (Radiometer, Enhanced) | 9 km | 50 hrs | | |
| L3_SM_AP | Soil Moisture (Radar + Radiometer) | 9 km | 50 hrs | | |
| L4_SM | Soil Moisture (Surface and Root Zone) | 9 km | 7 days | Science | |
| L4_C | Carbon Net Ecosystem Exchange (NEE) | 9 km | 14 days | Value-Added | |

1.5 L3_FT_P Overview

The SMAP L3_FT_P product is a daily north polar and global composite of the AM and PM radiometer data and freeze-thaw states, intended as a replacement for the L3_FT_A active (radar-based) freeze-thaw product following the failure of the SMAP radar in July 2015. The final L3_FT_P product contains gridded data of SMAP radiometer-based brightness temperature data, freeze-thaw states, ancillary data, and quality-assessment flags on the north polar 36-km Equal-Area Scalable Earth (EASE-2.0) Grid and the global 36-km EASE-2.0 grid, designed by the

Release 2 May 31, 2018

National Snow and Ice Data Center (NSIDC) for SMAP. To generate the standard L3_FT_P product, the processing software ingests one day's worth of L1C_TB processed half-orbit granules and creates global composites as two-dimensional arrays for each output parameter defined in the L3_FT_P product. Wherever data overlap occurs (typically at high latitudes), data points with acquisition time closest to 6:00 am (for descending passes) or 6:00 pm (ascending passes) local solar time is chosen.

The L1C_TB product includes data gridded on both the north polar and global grids. Because the input L1C_TB granules are available both for descending (6:00 am) and ascending (6:00 pm) passes, the resulting L3_FT_P granules contain data for both AM and PM data, maintained as separate two-dimensional layers in the third dimension of the 3-D output elements. For the AM/PM index of those arrays, the AM layer is assigned to the index value 0 and the PM layer is assigned to index value 1.

2 DATA PRODUCT ORGANIZATION

2.1 File Format

All SMAP standard products are in the Hierarchical Data Format version 5 (HDF5). The HDF5 is a general-purpose file format and programming library for storing scientific data. The National Center for Supercomputing Applications (NCSA) at the University of Illinois developed HDF to help scientists share data more easily. Use of the HDF library enables users to read HDF files regardless of the underlying computing environments. HDF files are equally accessible in Fortran, C/C++, and other high-level computation packages such as IDL or MATLAB.

The HDF Group, a spin-off organization of the NCSA, is responsible for development and maintenance of HDF. Users should reference The HDF Group website at http://www.hdfgroup.org to download HDF software and documentation.

2.2 HDF5 Notation

HDF5 represents a significant departure from the conventions of previous versions of HDF. The changes that appear in HDF5 provide flexibility to overcome many of the limitations of previous releases. The basic building blocks have been largely redefined, and are more powerful but less numerous. The key concepts of the HDF5 Abstract Data Model are Files, Groups, Datasets, Datatypes, Attributes and Property Lists. The following sections provide a brief description of each of these key HDF5 concepts.

2.2.1 **HDF5 File**

A File is the abstract representation of a physical data file. Files are containers for HDF5 Objects. These Objects include Groups, Datasets, and Datatypes.

2.2.2 HDF5 Group

Groups provide a means to organize the HDF5 Objects in HDF5 Files. Groups are containers for other Objects, including Datasets, named Datatypes and other Groups. In that sense, groups are analogous to directories that are used to categorize and classify files in standard operating systems.

The notation for files is identical to the notation used for Unix directories. The root Group is "/". A Group contained in root might be called "/myGroup." Like Unix directories, Objects appear in Groups through "links". Thus, the same Object can simultaneously be in multiple Groups.

2.2.3 HDF5 Dataset

The Dataset is the HDF5 component that stores user data. Each Dataset associates with a Dataspace that describes the data dimensions, as well as a Datatype that describes the basic unit of storage element. A Dataset can also have Attributes.

2.2.4 HDF5 Datatype

A Datatype describes a unit of data storage for Datasets and Attributes. Datatypes are subdivided into Atomic and Composite Types.

Atomic Datatypes are analogous to simple basic types in most programming languages. HDF5 Atomic Datatypes include Time, Bitfield, String, Reference, Opaque, Integer, and Float. Each atomic type has a specific set of properties. Examples of the properties associated with Atomic Datatypes are:

- Integers are assigned size, precision, offset, pad byte order, and are designated as signed or unsigned.
- Strings can be fixed or variable length, and may or may not be null-terminated.
- References are constructs within HDF5 Files that point to other HDF5 Objects in the same file.

HDF5 provides a large set of predefined Atomic Datatypes. Table 3 lists the Atomic Datatypes that are used in SMAP data products.

| HDF5 Atomic | Description |
|----------------|---|
| Datatypes | Description |
| H5T_STD_U8LE | unsigned, 8-bit, little-endian integer |
| H5T_STD_U16LE | unsigned, 16-bit, little-endian integer |
| H5T_STD_U32LE | unsigned, 32-bit, little-endian integer |
| H5T_STD_U64LE | unsigned, 64-bit, little-endian integer |
| H5T_STD_I8LE | signed, 8-bit, little-endian integer |
| H5T_STD_I16LE | signed, 16-bit, little-endian integer |
| H5T_STD_I32LE | signed, 32-bit, little-endian integer |
| H5T_STD_I64LE | Signed, 64-bit, little-endian integer |
| H5T_IEEE_F32LE | 32-bit, little-endian, IEEE floating point |
| H5T_IEEE_F64LE | 64-bit, little-endian, IEEE floating point |
| H5T_C_S1 | character string made up of one or more bytes |

Table 3: HDF5 Atomic Datatypes

Composite Datatypes incorporate sets of Atomic datatypes. Composite Datatypes include Array, Enumeration, Variable Length and Compound.

- The Array Datatype defines a multi-dimensional array that can be accessed atomically.
- Variable Length presents a 1-D array element of variable length. Variable Length Datatypes are useful as building blocks of ragged arrays.

 Compound Datatypes are composed of named fields, each of which may be dissimilar Datatypes. Compound Datatypes are conceptually equivalent to structures in the C programming language.

Named Datatypes are explicitly stored as Objects within an HDF5 File. Named Datatypes provide a means to share Datatypes among Objects. Datatypes that are not explicitly stored as Named Datatypes are stored implicitly. They are stored separately for each Dataset or Attribute they describe. None of the SMAP data products employ Enumeration or Compound data types.

2.2.5 HDF5 Dataspace

A Dataspace describes the rank and dimension of a Dataset or Attribute. For example, a "Scalar" Dataspace has a rank of 1 and a dimension of 1. Thus, all subsequent references to "Scalar" Dataspace in this document imply a single dimensional array with a single element.

Dataspaces provide considerable flexibility to HDF5 products. They incorporate the means to subset associated Datasets along any or all of their dimensions. When associated with specific properties, Dataspaces also provide the means for Datasets to expand as the application requires.

2.2.6 HDF5 Attribute

An Attribute is a small aggregate of data that describes Groups or Datasets. Like Datasets, Attributes are also associated with a particular Dataspace and Datatype. Attributes cannot be subsetted or extended. Attributes themselves cannot have Attributes.

2.3 SMAP File Organization

2.3.1 Structure

SMAP data products follow a common convention for all HDF5 Files. Use of this convention provides uniformity of data access and interpretation.

The SMAP Project uses HDF5 Groups to provide an additional level of data organization. All metadata that pertain to the complete data granule are members of the "/Metadata" Group. All other data are organized within Groups that are designed specifically to handle the structure and content of each particular data product.

2.3.2 **Data**

All data in HDF5 files are stored in individual Datasets. All of the Datasets in an SMAP product are assigned to an HDF5 Group. A standard field name is associated with each Dataset. The field name is a unique string identifier. The field name corresponds to the name of the data element the Dataset stores. This document lists these names with the description of each data element that they identify.

Each Dataset is associated with an HDF5 Dataspace and an HDF5 Datatype. They provide a minimally sufficient set of parameters for reading the data using standard HDF5 tools.

2.3.3 Element Types

SMAP HDF5 employs the Data Attribute "Type" to classify every data field as a specific data type. The "Type" is an embellishment upon the standard HDF5 Datatypes that is designed specifically to configure SMAP data products.

Table 4 lists all of the "Type" strings that appear in the SMAP data products. The table maps each SMAP "Type" to a specific HDF5 Datatype in both the HDF5 file and in the data buffer. The table also specifies the common conceptual data type that corresponds to the "Type" in SMAP executable code.

HDF5 Datatype Conceptual Type HDF5 Datatype (Buffer) (File) Type H5T STD U8LE Unsigned8 H5T_NATIVE_UCHAR unsigned integer unsigned Unsigned16 H5T STD U16LE **H5T NATIVE USHORT** integer Unsigned24 H5T STD U16LE, H5T NATIVE INT unsigned with precision set to integer 24 bits, and size set to 3 bytes. Unsigned32 H5T_NATIVE_UINT H5T STD U32LE unsigned integer H5T STD U64LE H5T NATIVE ULLONG Unsigned64 unsigned integer H5T_STD_I8LE signed integer Signed8 H5T_NATIVE_SCHAR Signed16 H5T_STD_I16LE H5T_NATIVE_SHORT signed integer Signed32 H5T_STD_I32LE H5T_NATIVE_INT signed integer Signed64 H5T STD I64LE H5T_NATIVE_LLONG signed integer Float32 H5T_IEEE_F32LE H5T_NATIVE_FLOAT floating point floating point Float64 H5T_IEEE_F64LE H5T_NATIVE_DOUBLE FixLenStr H5T C S1 H5T NATIVE CHAR character string VarLenStr H5T NATIVE CHAR H5T C S1, where character the length is set to string

Table 4: Element Type Definitions

SMAP HDF5 files employ two different types of string representation. "VarLenStr" are strings of variable length. "VarLenStr" provides greater flexibility to represent character strings. In an effort to make SMAP HDF5 more friendly to users who wish to use netCDF software, SMAP products restrict the use of "VarLenStr". "FixLenStr" are strings with a prescribed fixed-length. "FixLenStr" are useful for fixed length strings that are stored in large multi-dimension array. UTC time stamps are an excellent example of the type of data that store well in a "FixLenStr".

H5T VARIABLE

2.3.4 File Level Metadata

All metadata that describe the full content of each granule of the SMAP data product are stored within the explicitly named "/Metadata" Group. SMAP metadata are handled using exactly the same procedures as those that are used to handle SMAP data. The contents of each Attribute that stores metadata conform to one of the SMAP Types. Like data, each metadata element is also assigned a shape. Most metadata elements are stored as scalars. A few metadata elements are stored as arrays.

SMAP data products represent file level metadata in two forms. One form appears in one or more Attributes within the Metadata Group. Combined, those Attributes contain a complete representation of the product metadata. The content conforms to the ISO 19115-2 models in ISO 19139 compliant XML.

The second form of the metadata appears in a set of HDF5 Groups under the "/Metadata" Group. Each of these HDF5 Groups represents one of the major classes in the ISO 19115-2 model. These HDF5 Groups contain a set of HDF5 Attributes. Each HDF5 Attributes represents a specific ISO attribute of the associated ISO class. Although this representation inherits design from the ISO model, it does not completely conform to the model. In many cases, the names of the HDF5 Attributes match those used in the ISO model. In some situations, names were changed to provide greater clarity to SMAP users who are not familiar with the ISO model. Furthermore, to ease metadata searches, the structure of Groups within Groups was limited to four levels.

2.3.5 Local Metadata

SMAP standards incorporate additional metadata that describe each HDF5 Dataset within the HDF5 file. Each of these metadata elements appear in an HDF5 Attribute that is directly associated with the HDF5 Dataset. Wherever possible, these HDF5 Attributes employ names that conform to the Climate and Forecast (CF) conventions. Table 5 lists the CF names for the HDF5 Attributes that SMAP products typically employ.

| CF Compliant Attribute Name | Description | Required? |
|--------------------------------|--|-----------|
| units | Units of measure. Appendix E lists applicable | Yes |
| | units for various data elements in this product. | |
| valid_max | The largest valid value for any element in the | No |
| | Dataset. The data type in valid_max matches the | |
| | type of the associated Dataset. Thus, if the | |
| | associated Dataset stores float32 values, the | |
| | corresponding valid_max will also be float32. | |
| valid_min | The smallest valid value for any element in the | No |
| | Dataset. The data type in valid_min matches the | |

Table 5: SMAP Specific Local Attributes

| CF Compliant Attribute Name | Description | Required? |
|--------------------------------|---|--------------------------------------|
| | type of the associated Dataset. Thus, if the associated Dataset stores float32 values, the corresponding valid_min will also be float32. | |
| _FillValue | Specification of the value that will appear in the Dataset when an element is missing or undefined. The data type of _FillValue matches the type of the associated Dataset. Thus, if the associated Dataset stores float32 values, the corresponding _FillValue will also be float32. | Yes for all numeric data types |
| long_name | A descriptive name that clearly describes the content of the associated Dataset. | Yes |
| coordinates | Identifies auxiliary coordinate variables in the data product. | No |
| flag_values | Provides a list of flag values that appear in bit flag variables. Should be used in conjunction with local HDF5 attribute <i>flag_meanings</i> . Only appears with bit flag variables. | No |
| flag_masks | Provides a list of bit fields that express Boolean or enumerated flags. Only appears with bit flag variables or enumerated data types. | No |
| flag_meanings | Provides descriptive words or phrases for each potential bit flag value. Should be used in conjunction with local HDF5 attribute flag_values. | No |

2.4 Data Definition Standards

Section 4.6 of this document specifies the characteristics and definitions of every data element stored in this SMAP data product. Table 6 defines each of the specific characteristics that are listed in that section of this document. Some of these characteristics correspond with the SMAP HDF5 Attributes that are associated with each Dataset. Data element characteristics that correspond to SMAP HDF5 Attributes bear the same name. The remaining characteristics are descriptive data that help users better understand the data product content.

In some situations, a standard characteristic may not apply to a data element. In those cases, the field contains the character string 'n/a'. Hexadecimal representation sometimes indicates data content more clearly. Numbers represented in hexadecimal begin with the character string '0x'.

Table 6: Data Element Characteristic Definitions

| Characteristic | Definition |
|----------------|---|
| Type | The data representation of the element within the storage medium. The |
| | storage class specification must conform to a valid SMAP type. The |

| Characteristic | Definition |
|----------------|---|
| | first column in table 3 lists all of the valid values that correspond to this |
| | characteristic. |
| Shape | The name of the shape data element that specifies the rank and |
| | dimension of a particular data set. |
| Valid_min | The expected minimum value for a data element. In most instances, |
| | data element values never fall below this limit. However, some data |
| | elements, particularly when they do not reflect normal geophysical |
| | conditions, may contain values that fall below this limit. |
| Valid_max | The expected maximum value for a data element. In most instances, |
| | data element values never exceed this limit. However, some data |
| | elements, particularly when they do not reflect normal geophysical |
| | conditions, may contain values that exceed this limit. |
| Valid Values | Some data elements may store a restricted set of values. In those |
| | instances, this listing specifies the values that the data element may |
| | store. |
| Nominal | Some data elements have an expected value. In those instances, this |
| Value | listing provides that expected value. Nominal values are particularly |
| | common among a subset of the metadata elements. |
| String Length | This characteristic specifies the length of the data string that represents |
| | a single instance of the data element. This characteristic appears |
| | exclusively for data elements of FixLenStr type. |
| Units | Units of measure. Typical values include "deg", "degC", "Kelvins", |
| | "m/s", "m", "m**2", "s" and "counts". Appendix A and Appendix E |
| | include references to important data measurement unit symbols. |

2.4.1 Array Representation

This document employs array notation to demonstrate and clarify the correspondence among data elements in different product data elements. The array notation adopted in this document is similar to the standards of the Fortran programming language. Indices are one based. Thus, the first index in each dimension is one. This convention is unlike C or C++, where the initial index in each dimension is zero. In multidimensional arrays, the leftmost subscript index changes most rapidly. Thus, in this document, array elements ARRAY(15,1,5) and ARRAY(16,1,5) are stored contiguously.

HDF5 is designed to read data seamlessly regardless of the computer language used to write an application. Thus, elements that are contiguous using the dimension notation in this document will appear in contiguous locations in arrays for reading applications in any language with an HDF5 interface.

This document differentiates among array indices based on relative contiguity of storage of elements referenced with consecutive numbers in that index position. A faster or fastest moving index implies that the elements with consecutive numbers in that index position are stored in relative proximity in memory. A slower or slowest moving index implies that the elements referenced with consecutive indices are stored more remotely in memory. For instance, given

array element ARRAY(15,1,5) in Fortran, the first index is the fastest moving index and the third index is the slowest moving index. On the other hand, given array element array[4][0][14] in C, the first index is the slowest moving index and the third index is the fastest moving index.

2.5 Fill/Gap Values

SMAP data products employ fill and gap values to indicate when no valid data appear in a particular data element. Fill values ensure that data elements retain the correct shape. Gap values locate portions of a data stream that do not appear in the output data file.

Fill values appear in the SMAP L3_FT_P Product when the L3_FT_P SPS can process some, but not all, of the input data for a particular swath grid cell. Fill data may appear in the product in any of the following circumstances:

- One of Science Production Software (SPS) executables that generate the SMAP L3 FT P Product is unable to calculate a particular science or engineering data value. The algorithm encounters an error. The error disables generation of valid output. The SPS reports a fill value instead.
- Some of the required science or engineering algorithmic input are missing. Data over the region that contributes to particular grid cell may appear in only some of the input data streams. Since data are valuable, the L3_FT_P Product records any outcome that can be calculated with the available input. Missing data appear as fill values.
- Non-essential information is missing from the input data stream. The lack of nonessential information does not impair the algorithm from generating needed output. The missing data appear as fill values.
- Fill values appear in the input L1C TB product granules.

SMAP data products employ a specific set of data values to connote that an element is fill. The selected values that represent fill are dependent on the data type. Table 7 lists the values that represent fill in SMAP products based on data type:

| Type | Value | Pattern |
|------------------------------|----------------------|------------------------|
| Float32, Float64 | -9999.00 | Large, negative number |
| Signed8, NormSigned8 | -127 | Type minimum + 1 |
| Signed16, NormSigned16 | -9999 | Type minimum + 1 |
| Signed24 | -8388607 | Type minimum + 1 |
| Signed32 | -9999 | Type minimum + 1 |
| Signed64 | -9999 | Type minimum + 1 |
| Unsigned8 | 254 | Type maximum - 1 |
| Unsigned16 | 65534 | Type maximum - 1 |
| Unsigned24 | 16777214 | Type maximum - 1 |
| Unsigned32 | 4294967294 | Type maximum - 1 |
| Unsigned64 | 18446744073709551614 | Type maximum - 1 |
| FixedLenString, VarLenString | NA | Not available |

Table 7: Fill Values in SMAP Data Products

No valid value in the L3_FT_P product is equal to the values that represent fill. If any exceptions should exist in the future, the L3_FT_P content will provide a means for users to discern between elements that contain fill and elements that contain genuine data values. This document will also contain a description of the method used to ascertain which elements are fill and which elements are genuine.

The L3_FT_P product records gaps when entire frames within the time span of a particular data granule do not appear. Gaps can occur under one of two conditions:

- One or more complete frames of data are missing from all data streams.
- The subset of input data that is available for a particular frame is not sufficient to process any frame output.

The L3_FT_P Product records gaps in the product level metadata. The following conditions will indicate that no gaps appear in the data product:

- Only one instance of the attributes *Extent/rangeBeginningDateTime* and *Extent/rangeEndingDateTime* will appear in the product metadata.
- The character string stored in metadata element *Extent/rangeBeginningDateTime* will match the character string stored in metadata element *OrbitMeasuredLocation/halfOrbitStartDateTime*.
- The character string stored in metadata element *Extent/rangeEndingDateTime* will match the character string stored in metadata element *OrbitMeasuredLocation/halfOrbitStopDateTime*.

One of two conditions will indicate that gaps appear in the data product:

- The time period covered between *Extent/rangeBeginningDateTime* and *Extent/RangeEndingDateTime* does not cover the entire half orbit as specified in *OrbitMeasuredLocation/halfOrbitStartDateTime* and *OrbitMeasuredLocation/halfOrbitStartDateTime*.
- More than one pair of *Extent/rangeBeginningDateTime* and *Extent/rangeEndingDateTime* appears in the data product. Time periods within the time span of the half orbit that do not fall within the sets of *Extent/rangeBeginningDateTime* and *Extent/rangeEndingDateTime* constitute data gaps.

2.6 Flexible Data Design

HDF5 format gives the SMAP Level Products a high degree of flexibility. This flexibility in turn gives SMAP end product users the capability to write software that does not need to be modified to accommodate unforeseeable changes in the SMAP products. Since changes to the products are certain to take place over the life of the SMAP mission, users are encouraged to use software techniques that take advantage of some of the features in HDF5.

For example, users can write a product reader that selects only those product data elements they wish to read from an SMAP Level Product file. With the appropriate design, this software will not need to change, regardless of the number, the size, or the order of the current data product entries. Indeed, the only changes users need to implement would take place if they should choose to read a newly defined data element after a product upgrade.

For those users who wish to extract a specific subset of the data from an SMAP Product, the HDF5 routines H5Dopen and H5Dread (h5dopen_f and h5dread_f in FORTRAN) are very useful. H5Dopen requires two input parameters, the first is an HDF5 file/group identifier, the second is a character string that contains the name of a Dataset. H5Dopen returns the identifier for the specified Dataset in the product file. HDF5 routine H5Dread then uses the Dataset identifier to fetch the contents. H5Dread places the contents of the Dataset in a specified output variable.

Once the data element is located and read, users can generate standardized code that reads the metadata associated with each element. Users of the SMAP Level Products should employ the same methods to read metadata and standard data elements.

3 EASE2 Grid

The data in the SMAP L3_FT_P product are presented on a north polar azimuthal projection. The projections are based on NSIDC's EASE2 Grid specifications for SMAP.

The EASE2 Grid has a flexible formulation. By adjusting one scaling parameter it is possible to generate a family of multi-resolution grids that "nest" within one another. The nesting can be made "perfect" in that smaller grid cells can be tessellated to form larger grid cells, as shown in Fig. 2.

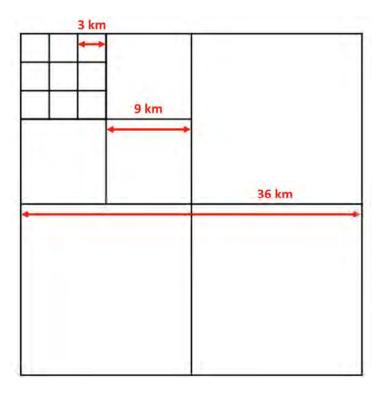


Figure 2: Perfect nesting in EASE2 Grid – smaller grid cells can be tessellated to form larger grid cells.

This feature of perfect nesting provides SMAP data products with a convenient common projection for both high-resolution radar observations and low-resolution radiometer observations, as well as their derived geophysical products.

A nominal EASE2 grid dimension of 36 km has been selected for the L1C_TB and L2/3_SM_P products. This spatial scale is close to the 40-km resolution of the radiometer footprint and it scales conveniently with the 3 km and 9 km grid dimensions that have been selected for the radar (L2/3_SM_A) and combined radar/radiometer (L2/3_SM_A/P) soil moisture products, respectively. A comparison of EASE2 Grid at these three grid resolutions is shown in Fig. 3.

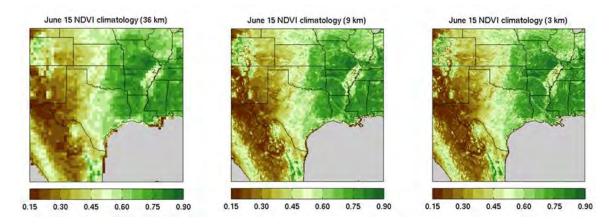


Figure 3: Example of ancillary NDVI climatology data displayed on the SMAP 36-km, 9-km, and 3-km grids.

For brevity, the three projections (global, north polar and south polar) used by the SMAP products are assigned with the following three-letter designators thereafter in this document. These projections are shown in Fig. 4.

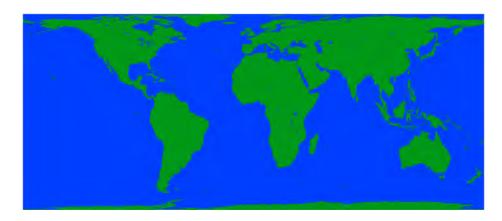
Global: M36
North Polar: N36
South Polar: S36



(a) Northern Hemisphere on EASE2-Grid projection (Figure credited to NSIDC)



(b) Southern Hemisphere on EASE2-Grid projection (Figure credited to NSIDC)



(c) Global EASE2-Grid projection (Figure credited to NSIDC)

Figure 4: EASE2 Grid examples: (a) N36, (b) S36, and (c) M36.

The data in the SMAP L3_FT_P product are available on the 36-km north polar (N36) projection. All elements in L3_FT_P are stored as HDF5 Datasets. Table 8 lists the designators and parameters for the twelve standard SMAP EASE-2.0 grids.

Table 8: SMAP EASE-2.0 grids

| Global Grids | Equal-Area Cylindrical Projections | | | Polar Grids | Azimuthal Equal-Area Projection North and South | | |
|--------------------|---|-------|-------|--------------------|--|-------------------|-------------------|
| Grid Designator | Number of Number Resolution Columns of Rows | | | Grid Designator | Resolution | Number of Columns | Number of Rows |
| M01 | 1 km | 34704 | 14616 | N01, S01 | 1 km | 18000 | 18000 |
| M03 | 3 km | 11568 | 4872 | N03, S03 | 3 km | 6000 | 6000 |
| M09 | 9 km | 3856 | 1624 | N09, S09 | 9 km | 2000 | 2000 |
| M36 | 36 km | 964 | 406 | N36, S36 | 36 km | 500 | 500 |

4 PRODUCT DEFINITION

4.1 Overview

The SMAP L3_FT_P product is a daily composite of the SMAP L1C_TB processor product, which provides gridded SMAP radiometer brightness temperatures, and adds retrieval of freeze-thaw states, ancillary data, and quality-assessment flags on the polar and global 36-km EASE2 Grids designed by NSIDC for SMAP. To generate the standard L3_FT_P product the processing software ingests one day's worth of L1C_TB granules and creates composites as full-grid arrays for each output parameter. Wherever data overlap occurs (typically at high latitudes), data whose acquisition time is closest to the 6:00 am (for descending passes) or 6:00pm (for ascending passes) local solar time is chosen.

The input L1C_TB granules are generated for both descending (6:00 am) and ascending (6:00 pm) passes. The L3_FT_P products maintain separate AM and PM layers for most data elements (brightness temperatures, freeze-thaw state).

4.2 Product Names

L3_FT_P data product file names conform to the following convention:

SMAP L3 FT P [Data Date] [Composite Release ID] [Product Counter].[extension]

Example: SMAP_L3_FT_P_20150415_ R00400_002.h5

Data Date Data-date stamp in Universal Coordinated Time (UTC) of the date

of the data that appears in the product. The stamp conforms to the

YYYYMMDD convention.

Composite An ID that incorporates changes to any processing condition that Release ID might impact product results. The Composite Release ID contains

three other shorter ID's: [R][Launch Indicator][Major ID][Minor ID]. The Launch Indicator distinguishes between pre-launch or pre-instrument commissioned data. ('0' for simulated or preliminary observations whereas '1' for observations at or after the time of instrument commissioning). A two-digit Major ID indicates major releases due to changes in algorithm or processing approach. A two-digit Minor ID indicates minor releases due to changes not

considered by a change in Major ID.

Product A three-digit counter that tracks the number of times that a

Counter particular product type for a specific half orbit has been generated.

Extension '.h5' for science product data and '.qa' for QA product data.

4.3 Volume

The following estimates represent the combined data volume of metadata and the actual science data of the product:

Daily volume: 33.7 MBytes

Yearly volume: 12.3 GBytes

4.4 L3_FT_P Product Metadata

The metadata elements in the L3_FT_P product appear in two forms. One form appears in one or more Attributes within the Metadata Group. Combined, those Attributes contain a complete representation of the product metadata. The content conforms to the ISO 19115-2 models in ISO 19139 compliant XML.

The second form of the metadata appears in a set of HDF5 groups under the Metadata Group. Each of these HDF5 Groups represents one of the major classes in the ISO structure. These groups contain a set of HDF5 attributes. Each HDF5 Attribute set represents a specific ISO attribute of the associated ISO class. Although this representation inherits design from the ISO model, it does not completely conform to the model. In many cases, the names of the HDF5 Attributes match those used in the ISO model. In some situations, names were changed to provide greater clarity to SMAP users who are not familiar with the ISO model. Furthermore, to ease metadata searches, the structure of Groups within Groups was limited to four levels.

Table 9 describes the subgroups of the Metadata group, and the attributes within each group. The first column of table 9 specifies a major class in the ISO 19115 metadata model. The second column provides the name of the HDF5 Group under "/Metadata" where attributes associated with the corresponding class will appear. The third column lists the names of the subgroups and attributes where specific metadata values appear. The fourth column provides valid values for each element. Constant values appear with no diacritical marks. Variable values are encapsulated by angle brackets <>. All of the metadata elements that appear in table 9 should also appear in every L3_FT_P Product file.

Table 9: Granule Level Metadata in the L3_FT_P Product

| | SMAP HDF5 Metadata | | | |
|---------------------------|------------------------|----------------------------------|----------------------|---|
| Representative ISO Class | Subgroup | SMAP HDF5 Sub-path | SMAP HDF5 Attribute | Definition |
| | | | | |
| | | | antennaRotationRate | <the (rpm)="" antenna="" in="" minute="" per="" rate="" revolution="" rotation=""></the> |
| | | | description | The SMAP observatory houses an L-band radiometer that operates at 1.40 GHz and an L-band radar that operates at 1.26 GHz. The instruments share a rotating reflector antenna with a 6 meter aperture that scans over a 1000 km swath. The bus is a 3 axis stabilized spacecraft that provides momentum compensation for the rotating antenna. |
| | | | identifier | SMAP |
| | | platform | | |
| | | | description | The SMAP radar instrument employs an L-band conically scanned system and SAR processing techniques to achieve moderate resolution (1 km) backscatter measurements over a very wide 1000 km swath. |
| | | | identifier | SMAP SAR |
| | | radar. | type | L-band Synthetic Aperture Radar |
| | | radiometer | | |
| | | | edition | <the available="" document,="" edition="" general="" if="" of="" public.="" publication="" reference="" the="" to=""></the> |
| | | | publicationDate | <the available="" date="" document,="" general="" if="" of="" public.="" publication="" reference="" the="" to=""></the> |
| | | platformDocument, radarDocument, | title | <the available="" document,="" general="" if="" of="" public.="" publication="" reference="" the="" title="" to=""></the> |
| MD_AcquisitionInformation | AcquisitionInformation | radiometerDocument | | |
| | • | | | |
| | | | evaluationMethodType | <the "directinternal"="" a="" all="" based="" being="" data="" dataset="" dataset,="" evaluated.="" evaluating="" evaluation="" inspection="" internal="" is="" items="" means="" method="" method.="" of="" on="" quality="" required="" the="" to="" type="" where="" within=""></the> |
| | | | measureDescription | <the consistency="" description="" domain="" measurement.="" of="" the=""></the> |
| | | | nameOfMeasure | <the measurements="" name="" of="" the=""></the> |
| | | | unitOfMeasure | Percent |
| | | | value | <a 0="" 100="" and="" between="" measure=""> |
| | | DomainConsistency | | |
| DQ_DataQuality | DataQuality | CompletenessOmission | evaluationMethodType | <the "directinternal"="" a="" based="" data="" dataset="" evaluating="" evaluation="" inspection="" items<="" means="" method="" method.="" of="" on="" p="" quality="" the="" type=""></the> |

| | | | within the dataset, where all data required is internal to the dataset being evaluated.> |
|-----------------------------|-----------------------|---------------------------|--|
| | | measureDescription | <the completeness="" description="" measurement.="" of="" omission="" the=""></the> |
| | | nameOfMeasure | Percent of Missing Data |
| | | unitOfMeasure | Percent |
| | | value | <a 0="" 100="" and="" between="" measure=""> |
| | | | |
| | | scope | |
| | | | |
| | | CompositeReleaseID | <smap associated="" composite="" data="" id="" product="" release="" this="" with=""></smap> |
| | | ECSVersionID | <identifier (eosdis="" core<br="" delivered="" ecs="" major="" specifies="" that="" to="" version="">System). Value runs from 001 to 999></identifier> |
| | | SMAPShortName | <the data="" mission="" name="" of="" product="" product.="" short="" smap="" this=""></the> |
| | | UUID | |
| | | abstract | |
| | | characterSet | utf8 |
| | | creationDate | <date created="" data="" file="" product="" this="" was="" when=""></date> |
| | | credit | <identify authorship="" generation="" institutional="" of="" product="" software<br="" the="">and the data system that automates its production.></identify> |
| | | fileName | <the data="" file.="" name="" of="" product="" this=""></the> |
| | | language | eng |
| | | originatorOrganizationNa | T.D. III T.I. |
| | | me | Jet Propulsion Laboratory <the description="" for="" generation="" of="" product="" software="" state="" td="" the="" this<=""></the> |
| | | otherCitationDetails | data product file.> |
| | | purpose | <the data="" description="" file.="" of="" product="" purpose="" the="" this=""></the> |
| | | shortName | <the 8="" characters.="" data="" ecs="" in="" name="" of="" product="" short="" this=""></the> |
| | | spatialRepresentationType | grid |
| DS Dataset/MD DataIdentific | | status | onGoing |
| ation | DatasetIdentification | topicCategory | geoscientificInformation |
| | | | |
| | | description | <the and="" data="" description="" extents="" of="" product.="" spatial="" temporal="" the=""></the> |
| | | eastBoundLongitude | <the boundary="" covers<br="" data="" eastern="" extent="" most="" of="" product="" spatial="" the="">(Longitude measure between -180 degrees and 180 degrees)></the> |
| EX_Extent | Extent | northBoundLatitude | <the boundary="" covers<br="" data="" extent="" most="" northern="" of="" product="" spatial="" the="">(Latitude measure between -90 degrees and 90 degrees)></the> |

| | | | rangeBeginningDateTime | element in the product> |
|------------------------------|---------------------------|---|-------------------------------------|--|
| | | | rangeEndingDateTime | <character and="" data="" date="" element<br="" final="" indicates="" of="" string="" that="" the="" time="">in the product.></character> |
| | | | | <the boundary="" covers<="" data="" extent="" most="" of="" product="" southern="" spatial="" td="" the=""></the> |
| | | | southBoundLatitude | (Latitude measure between -90 degrees and 90 degrees)> |
| | | | westBoundLongitude | <the boundary="" covers<br="" data="" extent="" most="" of="" product="" spatial="" the="" western="">(Longitude measure between -180 degrees and 180 degrees)></the> |
| | | | | |
| | | | edition | <the definition="" document="" grid="" of="" the="" version=""></the> |
| | | | publicationDate | <the date="" definition="" document="" grid="" of="" publication="" the=""></the> |
| | | | title | <the definition="" document="" grid="" of="" the="" title=""></the> |
| | | GridDefinitionDocument | | |
| | | | dimensionSize | <the are<br="" arrays="" dimension="" in="" of="" projection="" size="" specific="" the="" this="">organized in this data product file></the> |
| | | Column, | resolution | <the data="" each="" in="" kilometer="" point="" represents,="" resolution="" spatial=""></the> |
| | | Row | | |
| | | | description | <the applied="" data="" definition="" description="" for="" generation="" grid="" of="" product="" the=""></the> |
| | | | identifier | <the data="" definition="" grid="" identifying="" name="" of="" product="" short="" the="" this=""></the> |
| | | GridDefinition | | |
| | | | cellGeometry | <indication area="" as="" data="" grid="" of="" or="" point=""></indication> |
| | | | controlPointAvailability | <indication (0="" 1="" and="" are="" available="" available)="" control="" implies="" not="" of="" or="" points="" whether=""></indication> |
| | | | c ID | <the conversion="" for="" geographic="" location<="" of="" p="" parameters="" the="" used=""></the> |
| | | | georeferencedParameters | information to the map projection of interest> The number of dimensions of the arrays in this specific projection are |
| | | | numberOfDimensions | organized in this data product file> |
| | | | orientationParameterAvail | <indication (0<="" are="" available="" not="" of="" or="" orientation="" p="" parameters="" whether=""></indication> |
| | | | ability transformationParameterA | implies not available and 1 implies available)> The indication of whether the parameters for transformation exists or |
| MD_GridSpatialRepresentation | GridSpatialRepresentation | | vailability | not (0 implies not available and 1 implies available)> |
| | 1 | | , | |
| | | | creationDate | <date ancillary="" corresponding="" created="" file="" input="" the="" was="" when=""></date> |
| | | EASEGRID_LAT_N, EASEGRID LON N, | description | <description ancillary="" data<br="" each="" file="" generate="" input="" of="" this="" to="" used="">product.></description> |
| | | InputConfiguration, | fileName | <the ancillary="" file.="" input="" name="" of="" the=""></the> |
| | | MetadataConfiguration, OutputConfiguration, | version | <the ancillary="" file.="" input="" number="" of="" the="" version=""></the> |
| LI_Lineage/LE_Source | Lineage | RunConfiguration | | |

| | 1 | | T | |
|---------------------------|-----------------------|---------|----------------------|---|
| | | | | |
| | | | | |
| | | | | <a appears="" associated="" class="" data<="" describes="" digital="" field="" for="" identifier="" input="" lineage="" object="" only="" p="" product.="" science="" smap="" that="" the="" this="" with=""> |
| | | | DOI | product.> |
| | | | creationDate | <date corresponding="" created="" file="" input="" product="" the="" was="" when=""></date> |
| | | | | <description data<="" each="" files="" generate="" input="" of="" p="" the="" this="" to="" used=""></description> |
| | | | description | product.> |
| | | | fileName | <the corresponding="" file.="" input="" name="" of="" product="" the=""></the> |
| | | | identifier | <the associated="" data="" input="" name="" product.="" science="" short="" smap="" the="" with=""></the> |
| | | | resolution | <the data="" each="" in="" kilometer="" point="" represents,="" resolution="" spatial=""></the> |
| | | | | <the associated="" composite="" data<="" id="" input="" p="" smap="" the="" version="" with=""></the> |
| | | L1C_TB, | version | product.> |
| | | L3_FT_P | | |
| | | | | |
| | | | startRevNumber | <the among="" granules="" input="" lowest="" number="" orbit="" product="" the=""></the> |
| SD_OrbitMeasuredLocation | OrbitMeasuredLocation | | stopRevNumber | <the among="" granules="" highest="" input="" number="" orbit="" product="" the=""></the> |
| | | | | |
| | | | ATBDDate | <time atbd="" date="" of="" release="" specifies="" stamp="" that="" the=""></time> |
| | | | ATBDTitle | <the atbd="" of="" the="" title=""></the> |
| | | | ATBDVersion | <version atbd.="" for="" identifier="" the=""></version> |
| | | | SWVersionID | <a 001="" 999="" from="" identifier="" runs="" software="" that="" to="" version=""> |
| | | | algorithmDate | <date algorithm.="" associated="" current="" of="" the="" version="" with=""></date> |
| | | | algorithmDescription | <descriptive about="" algorithm(s)="" data="" for="" generation="" in="" product="" product.="" software="" text="" the="" this=""></descriptive> |
| | | | algorithmTitle | <the algorithm="" data="" for="" name="" of="" product.="" representative="" the="" this=""></the> |
| | | | algorithmVersionID | <identifier 001="" 999="" algorithm="" current="" from="" runs="" specifies="" that="" the="" to="" value="" version.=""></identifier> |
| | | | documentDate | <release date="" description="" document.="" for="" software="" the=""></release> |
| | | | documentVersion | <version description="" document.="" for="" identifier="" software="" the=""></version> |
| | | | documentation | |
| | | | epochJulianDate | <julian 2451545="" date="" epoch="" j2000,="" of="" the=""></julian> |
| | | | epochUTCDateTime | <utc 2000-01-01t11:58:55.816z="" date="" epoch="" j2000,="" of="" the="" time=""></utc> |
| | | | identifier | <name data="" for="" generation="" of="" product="" software="" the="" this=""></name> |
| | | | parameterVersionID | <identifier current="" of="" p="" parameters.<="" processing="" specifies="" that="" the="" version=""> Value runs from 001 to 999.></identifier> |
| LI_Lineage/LE_ProcessStep | ProcessStep | | processDescription | <short by="" concept="" data="" description="" of="" processing="" product<="" td="" the=""></short> |

| | | | generation software.> |
|------------------------------|--------------------------|---------------------------|---|
| | | processor | <name facility="" generation="" of="" product="" the=""></name> |
| | | softwareDate | <a date="" generate="" product<br="" software="" specifies="" stamp="" that="" this="" to="" used="" when="">was released.> |
| | | softwareTitle | <the facility="" generation="" of="" product="" the="" title=""></the> |
| | | stepDateTime | < A character string that specifies the date and the time when the product was generated.> |
| | | timeVariableEpoch | <the epoch="" for="" mission="" of="" smap="" the="" time="" variable=""></the> |
| | | SMAPShortName | <the data="" mission="" name="" of="" product="" product.="" short="" smap="" this=""></the> |
| | | characterSet | utf8 |
| | | edition | <edition document="" for="" identifier="" product="" specification="" the=""></edition> |
| | | language | eng |
| DS_Series/MD_DataIdentificat | ProductSpecificationDocu | publicationDate | <date document="" of="" product="" publication="" specification="" the=""></date> |
| ion Dataidentificat | ment | title | <the document="" of="" product="" specification="" the="" title=""></the> |
| | | | |
| | | MissingSamples | <the data="" in="" missing="" number="" of="" products="" samples="" this=""></the> |
| | | OutOfBoundsSamples | <the are="" boundary="" exceeding="" number="" of="" predefined="" samples="" that="" the=""></the> |
| | | QAPercentOutOfBoundsD ata | <percent are="" boundary="" exceeding="" of="" predefined="" samples="" that="" the="" with<br="">respect tot the total samples in this data product></percent> |
| DQ_DataQuality | QA | TotalSamples | <the all="" data="" in="" number="" of="" product="" samples="" this=""></the> |
| | | abstract | An ASCII product that contains statistical information on data product results. These statistics enable data producers and users to assess the quality of the data in the data product granule. |
| DS Dataset/MD DataIdentific | | creationDate | <the date="" generated.="" product="" qa="" that="" the="" was=""></the> |
| ation | QADatasetIdentification | fileName | <the name="" of="" product.="" qa=""></the> |
| | | CompositeReleaseID | <smap composite="" data="" generate="" id="" identifies="" product="" release="" that="" the="" this="" to="" used=""></smap> |
| | | ECSVersionID | <identifier 001="" 999="" delivered="" ecs.="" from="" major="" runs="" specifies="" that="" to="" value="" version=""></identifier> |
| | | abstract | |
| | | characterSet | utf8 |
| DS Series/MD DataIdentificat | | credit | <identify authorship="" generation="" institutional="" of="" product="" software<br="" the="">and the data system that automates its production.></identify> |
| ion | SeriesIdentification | format | HDF5 |

| formatVersion | <the for="" generation="" hdf5="" library="" of="" product="" the="" used="" version=""></the> |
|--------------------------------------|---|
| identifier_product_DOI | <digital 1c_tb="" for="" identifier="" level="" object="" product="" the=""></digital> |
| language | eng |
| longName | <the (up="" 80="" characters="" data="" long="" long)="" name="" of="" product="" this="" to=""></the> |
| maintenanceAndUpdateFre quency | asNeeded |
| maintenanceDate | <specifies a="" be<br="" date="" might="" next="" product="" the="" this="" to="" update="" when="">anticipated></specifies> |
| mission | Soil Moisture Active Passive (SMAP) |
| otherCitationDetails | <the data="" description="" file.="" for="" generation="" of="" product="" software="" state="" the="" this=""></the> |
| pointOfContact | <the daac="" data="" distributed="" from.="" is="" name="" of="" product="" the="" this=""></the> |
| purpose | <the data="" description="" file.="" of="" product="" purpose="" the="" this=""></the> |
| resourceProviderOrganizat ionName | National Aeronautics and Space Administration |
| revisionDate | <date and="" data="" generate="" of="" product.="" release="" software="" that="" the="" this="" time="" to="" used="" was=""></date> |
| shortName | <the 8="" characters.="" data="" ecs="" in="" name="" of="" product="" short="" this=""></the> |
| spatialRepresentationType | grid |
| status | onGoing |
| topicCategory | geoscientificInformation |

¹ The metadata will allocate a group for each input data set that requires provenance tracking. The most critical ones listed in this document are those that are likely to vary from one orbit granule to the next. The metadata will track and list additional files for user information.

4.5 Data Structure

The SMAP L3_FT_P product is a daily polar and global composite of the SMAP L1C_TB processor product, which provides gridded SMAP radiometer brightness temperatures, and adds retrieved freeze-thaw states, ancillary data, and quality-assessment flags on the north polar and global 36-km EASE2 Grids. This organization is reflected schematically in Fig. 5.

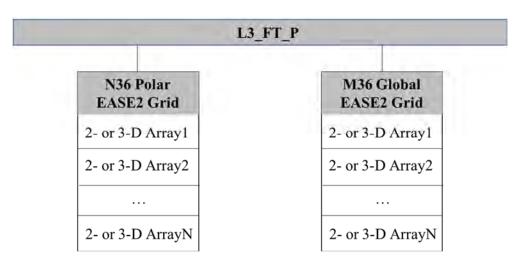


Figure 5: L3_FT_P data organization.

Table 9 describes the output parameters of a typical L3_FT_P granule based on its associated L1C_TB half-orbit input granules, for both AM and PM passes, acquired within a day. Most data element arrays are three-dimensional with the number of rows and columns appropriate to the respective grids, in each AM or PM layer. For the AM/PM index of the array, the AM layer is assigned to the index value 0 and the PM layer is assigned to index value 1.

Polar Freeze-Thaw Retrieval Data Group: /Freeze_Thaw_Retrieval_Data_Polar

| Element | Shape | Concept | Storage | Bytes | Unit | Min | Max |
|-------------------------------|----------------------------------|----------|---------|-------|------------|---------------|---------------|
| EASE_column_index | Polar_AMPM_LatCell_LonCell_Array | integer | uint16 | 2 | | 0 | 499 |
| EASE_row_index | Polar_AMPM_LatCell_LonCell_Array | integer | uint16 | 2 | | 0 | 499 |
| latitude | Polar_AMPM_LatCell_LonCell_Array | real | float32 | 4 | degrees | -90 | 90 |
| longitude | Polar_AMPM_LatCell_LonCell_Array | real | float32 | 4 | degrees | -180 | 180 |
| freeze_thaw_time_seconds | Polar_AMPM_LatCell_LonCell_Array | real | float64 | 8 | seconds | | |
| freeze_thaw_time_utc | Polar_AMPM_LatCell_LonCell_Array | string | char | 13 | | 00:00:00.000Z | 00:00:00.000Z |
| freeze_thaw | Polar_AMPM_LatCell_LonCell_Array | boolean | uint8 | 1 | | 0 | 1 |
| transition_state_flag | Polar_LatCell_LonCell_Array | boolean | uint8 | 1 | | 1 | 2 |
| transition_direction | Polar_LatCell_LonCell_Array | boolean | uint8 | 1 | | 1 | 2 |
| normalized_polarization_ratio | Polar_AMPM_LatCell_LonCell_Array | real | float32 | 4 | normalized | | |
| retrieval_algorithm_flag | Polar_AMPM_LatCell_LonCell_Array | boolean | uint8 | 1 | | 0 | 2 |
| retrieval_qual_flag | Polar_AMPM_LatCell_LonCell_Array | bit flag | uint16 | 4 | | | |
| surface_flag | Polar_AMPM_LatCell_LonCell_Array | bit flag | uint16 | 4 | | | |
| freeze_reference | Polar_AMPM_LatCell_LonCell_Array | real | float32 | 4 | normalized | -5.0 | 5.0 |
| thaw_reference | Polar_AMPM_LatCell_LonCell_Array | real | float32 | 4 | normalized | -5.0 | 5.0 |
| reference_image_threshold | Polar_AMPM_LatCell_LonCell_Array | real | float32 | 4 | normalized | 0 | 1.0 |
| data_sampling_density | Polar_AMPM_LatCell_LonCell_Array | real | float32 | 4 | | 0 | 500 |
| FT_SCV_threshold | Polar_AMPM_LatCell_LonCell_Array | real | float32 | 4 | Kelvin | 0 | 330.0 |
| tbh_mean | Polar_AMPM_LatCell_LonCell_Array | real | float32 | 4 | Kelvin | 0.0 | 330.0 |
| tbv_mean | Polar_AMPM_LatCell_LonCell_Array | real | float32 | 4 | Kelvin | 0.0 | 330.0 |
| tbh_error | Polar_AMPM_LatCell_LonCell_Array | real | float32 | 4 | normalized | 0.0 | 5.0 |
| tbv_error | Polar_AMPM_LatCell_LonCell_Array | real | float32 | 4 | normalized | 0.0 | 5.0 |
| tbh_qual_flag | Polar_AMPM_LatCell_LonCell_Array | bit flag | uint32 | 4 | n/a | n/a | n/a |

JPL D-56293 SMAP L3 Freeze-Thaw Passive Product Specification Document

| tbv_qual_flag | Polar_AMPM_LatCell_LonCell_Array | bit flag | uint32 | 4 | n/a | n/a | n/a |
|--------------------------|----------------------------------|----------|---------|---|------------|-----|-------|
| landcover_class | Polar_AMPM_LatCell_LonCell_Array | enum | uint8 | 1 | n/a | 0 | 16 |
| open_water_body_fraction | Polar_AMPM_LatCell_LonCell_Array | real | float32 | 4 | normalized | 0 | 1 |
| altitude_std_dev | Polar_AMPM_LatCell_LonCell_Array | real | float32 | 4 | m | 0 | 1000 |
| altitude_dem | Polar_AMPM_LatCell_LonCell_Array | real | float32 | 4 | m | 0 | 20000 |

Global Freeze_Thaw Retrieval Data Group: /Freeze_Thaw_Retrieval_Data_Global

| Element | Shape | Concept | Storage | Bytes | Unit | Min | Max |
|-------------------------------|-----------------------------------|----------|---------|-------|------------|---------------|---------------|
| EASE_column_index | Global_AMPM_LatCell_LonCell_Array | integer | uint16 | 2 | | 0 | 499 |
| EASE_row_index | Global_AMPM_LatCell_LonCell_Array | integer | uint16 | 2 | | 0 | 499 |
| latitude | Global_AMPM_LatCell_LonCell_Array | real | float32 | 4 | degrees | -90 | 90 |
| longitude | Global_AMPM_LatCell_LonCell_Array | real | float32 | 4 | degrees | -180 | 180 |
| freeze_thaw_time_seconds | Global_AMPM_LatCell_LonCell_Array | real | float64 | 8 | seconds | | |
| freeze_thaw_time_utc | Global_AMPM_LatCell_LonCell_Array | string | char | 13 | | 00:00:00.000Z | 00:00:00.000Z |
| freeze_thaw | Global_AMPM_LatCell_LonCell_Array | boolean | uint8 | 1 | | 0 | 1 |
| transition_state_flag | Global_LatCell_LonCell_Array | boolean | uint8 | 1 | | 1 | 2 |
| transition_direction | Global_LatCell_LonCell_Array | boolean | uint8 | 1 | | 1 | 2 |
| normalized_polarization_ratio | Global_AMPM_LatCell_LonCell_Array | real | float32 | 4 | normalized | | |
| retrieval_algorithm_flag | Global_AMPM_LatCell_LonCell_Array | boolean | uint8 | 1 | | 0 | 2 |
| retrieval_qual_flag | Global_AMPM_LatCell_LonCell_Array | bit flag | uint16 | 2 | | | |
| surface_flag | Global_AMPM_LatCell_LonCell_Array | bit flag | uint16 | 2 | | | |
| freeze_reference | Global_AMPM_LatCell_LonCell_Array | real | float32 | 4 | normalized | -5.0 | 5.0 |
| thaw_reference | Global_AMPM_LatCell_LonCell_Array | real | float32 | 4 | normalized | -5.0 | 5.0 |
| reference_image_threshold | Global_AMPM_LatCell_LonCell_Array | real | float32 | 4 | normalized | 0 | 1.0 |
| data_sampling_density | Global_AMPM_LatCell_LonCell_Array | real | float32 | 4 | km | 0 | 500 |
| FT_SCV_threshold | Global_AMPM_LatCell_LonCell_Array | real | float32 | 4 | Kelvin | 0 | 330.0 |

JPL D-56293 SMAP L3 Freeze-Thaw Passive Product Specification Document

| tbh_mean | Global_AMPM_LatCell_LonCell_Array | real | float32 | 4 | Kelvin | 0.0 | 330.0 |
|--------------------------|-----------------------------------|----------|---------|---|------------|-----|-------|
| tbv_mean | Global_AMPM_LatCell_LonCell_Array | real | float32 | 4 | Kelvin | 0.0 | 330.0 |
| tbh_error | Global_AMPM_LatCell_LonCell_Array | real | float32 | 4 | normalized | 0.0 | 5.0 |
| tbv_error | Global_AMPM_LatCell_LonCell_Array | real | float32 | 4 | normalized | 0.0 | 5.0 |
| tbh_qual_flag | Global_AMPM_LatCell_LonCell_Array | bit flag | uint32 | 4 | n/a | n/a | n/a |
| tbv_qual_flag | Global_AMPM_LatCell_LonCell_Array | bit flag | uint32 | 4 | n/a | n/a | n/a |
| landcover_class | Global_AMPM_LatCell_LonCell_Array | enum | uint8 | 1 | n/a | 0 | 16 |
| open_water_body_fraction | Global_AMPM_LatCell_LonCell_Array | real | float32 | 4 | normalized | 0 | 1 |
| altitude_std_dev | Global_AMPM_LatCell_LonCell_Array | real | float32 | 4 | m | 0 | 1000 |
| altitude_dem | Global_AMPM_LatCell_LonCell_Array | real | float32 | 4 | m | 0 | 20000 |

4.6 L3_FT_P Element Definitions

Element names appear in both the polar and global Freeze-Thaw Retrieval Data groups. The shape names are provided here in the C-ordered shape name convention used for SMAP; the generic base shapes are listed, without the Polar_ or Global_ prefixes for brevity.

4.6.1 altitude_dem

The Earth surface elevation within the 36 km cell.

Type: Float32

Shape: AMPM_LatCell_LonCell_Array

Valid_min: 0.00 Valid_max: 20000.00 Units: meters

4.6.2 altitude std dev

The standard deviation of the Earth surface elevation within the 36 km cell. This element provides a surface roughness measure.

Type: Float32

Shape: AMPM_LatCell_LonCell_Array

Valid_min: 0.00 Valid_max: 1000.00 Units: meters

4.6.3 data_sampling_density

Number of brightness temperature measurements gridded in the freeze-thaw data cell.

Type: Float32

Shape: AMPM_LatCell_LonCell_Array

 Valid_min:
 0

 Valid_max:
 500

 Units:
 n/a

4.6.4 EASE_column_index

The EASE grid column index of the freeze-thaw data cell.

Type: Uint16

Shape: AMPM_LatCell_LonCell_Array

 Valid_min:
 0

 Valid_max:
 5999

 Units:
 n/a

4.6.5 EASE row index

The EASE grid row index of the freeze-thaw data cell.

Type: Uint16

Shape: AMPM_LatCell_LonCell_Array

 Valid_min:
 0

 Valid_max:
 5999

 Units:
 n/a

4.6.6 freeze_reference

Reference normalized polarization ratio (NPR) value used as a basis to indicate frozen conditions.

Type: Float32

Shape: AMPM_LatCell_LonCell_Array

Valid_min: -5.00 **Valid_max:** 5.00

Units: normalized

4.6.7 freeze thaw

Boolean that indicates whether soil within cell is frozen or thawed. A value of 0 implies thawed, a value of 1 implies frozen.

Type: Uint8

Shape: AMPM_LatCell_LonCell_Array

 Valid_min:
 0

 Valid_max:
 1

 Units:
 n/a

4.6.8 freeze_thaw_time_seconds

Time of spacecraft overpass relative to ground swath in UTC seconds from the J2000 epoch (1 January 2000 12:00z).

Type: Float64

Shape: AMPM_LatCell_LonCell_Array

 Valid_min:
 0.000000

 Valid_max:
 1.0d+09

 Units:
 seconds

4.6.9 **freeze_thaw_time_utc**

Time of spacecraft overpass relative to ground swath in UTC.

Type: Character String Length: 24 characters

 Shape:
 AMPM_LatCell_LonCell_Array

 Valid_min:
 '2014-10-31T00:00:00.000Z'

 Valid_max:
 '2030-12-31T23:59:60.999Z'

Units: n/a

$4.6.10 \;\; \textbf{FT_SCV_threshold}$

Brightness temperature threshold to be applied to the V-pol TB in the single-channel V-pol retrieval algorithm to determine FT state.

Type: Float32

Shape: AMPM_LatCell_LonCell_Array

Valid_min: 0.00 Valid_max: 330.00 Units: Kelvin

4.6.11 landcover_class

An enumerated type that specifies the predominant surface vegetation found in the grid cell.

Type: Uint8

Shape: AMPM_LatCell_LonCell_Array

Valid_min: 0 Valid_max: 16 Units: n/a

| Value | Interpretation |
|-------|------------------------------------|
| 0 | Water |
| 1 | Evergreen needleleaf forest |
| 2 | Evergreen broadleaf forest |
| 3 | Deciduous needleleaf forest |
| 4 | Deciduous broadleaf forest |
| 5 | Mixed forest |
| 6 | Closed shrubland |
| 7 | Open shrubland |
| 8 | Woody savanna |
| 9 | Savanna |
| 10 | Grassland |
| 11 | Permanent Wetland |
| 12 | Croplands |
| 13 | Urban and Built-up |
| 14 | Cropland/Natural Vegetation Mosaic |
| 15 | Permanent Snow and Ice |
| 16 | Barren or Sparsely Vegetated |
| >16 | TBD |

Release 2 May 31, 2018

SMAP L3 Freeze-Thaw Passive Product Specification Document

4.6.12 **latitude**

Latitude of the center of the Earth based grid cell.

Type: Float32

Shape: AMPM_LatCell_LonCell_Array

Valid_min: -90.00 Valid_max: 90.00 Units: degrees

4.6.13 longitude

Longitude of the center of the Earth based grid cell.

Type: Float32

Shape: AMPM_LatCell_LonCell_Array

Valid_min: -180.00 Valid_max: 180.00 Units: degrees

4.6.14 normalized_polarization_ratio

A parameter sensitive to freeze-thaw that is expressed as the ratio NPR = (TB_H – TB V)/(TB H + TB V), used in the L3 FT P change-detection retrieval algorithm.

Type: Float32

Shape: AMPM_LatCell_LonCell_Array

Valid_min: -180.00 Valid_max: 180.00 Units: degrees

4.6.15 open_water_body_fraction

Fraction of the grid cell area covered by open water. Open water areas do not have vegetation at or on the water surface.

Type: Float32

Shape: AMPM LatCell LonCell Array

 Valid_min:
 0.00

 Valid_max:
 1.00

 Units:
 n/a

4.6.16 reference image threshold

Threshold based on reference freeze and thaw to differentiate between freeze and thaw conditions.

Type: Float32

Shape: AMPM LatCell LonCell Array

 Valid_min:
 0.00

 Valid_max:
 1.00

 Units:
 n/a

4.6.17 retrieval_algorithm_flag

An index value that indicates which freeze-thaw retrieval algorithm was applied to the data in the pixel. A value of 1 indicates that the NPR algorithm was applied, a value of 2 indicates that the SCV algorithm was applied. A value of 0 is used where no retrieval is attempted.

Type: Uint8

Shape: AMPM_LatCell_LonCell_Array

Valid_min: 0
Valid_max: 2
Units: n/a

4.6.18 retrieval_qual_flag

Sequence of bit flags that indicate the conditions and the quality of the freeze-thaw retrieval.

Type: Uint16

Shape: AMPM_LatCell_LonCell_Array

 Valid_min:
 0

 Valid_max:
 65535

 Units:
 n/a

| Flag Definition | Bit Position | Bit Value and Interpretation |
|---|-----------------|--|
| | | 0 = Retrieval was attempted |
| FT retrieval attempted | 0 | 1 = Retrieval not attempted due to excess water |
| | | fraction in cell (nominally > 50%) |
| FT high water caution | 1 | 0 = Water body fraction lower than threshold (20%) |
| flag | 1 | 1 = Water body fraction between 20-50% |
| ET narmanant iaa | | 0 = Freeze-thaw retrieval not over permanent ice |
| FT permanent ice retrieval caution flag | 2 | 1 = Freeze-thaw retrieval was attempted over |
| Tetrieval Caution Hag | | permanent ice landcover |
| | | 0 = FT SCV retrieval was attempted where the |
| FT SCV low correlation | 3 | absoluted value of SCV correlation is > 0.5 |
| caution flag | 3 | 1 = FT SCV retrieval was attempted where the |
| | | absolute value of SCV correlation is ≤ 0.5 |
| AMSR-E/TB false flag | | 0 = No AMSR-E or TB mitigation was used |
| mitigation caution flag | 4 | 1 = AMSR-E or TB mitigation was used to correct |
| | | retrieved FT state |
| Reserved | 5-15 | 0 = Always clear |

4.6.19 surface_flag

Bit flags that record ambient surface conditions for the grid cell.

Type: Uint16

Shape: AMPM_LatCell_LonCell_Array

 Valid_min:
 0

 Valid_max:
 65535

 Units:
 n/a

| Bit Position | Bit Definition | Bit Value and Interpretation |
|-----------------|--|---|
| 0 | Static Water Body Flag | 0 = The fraction of the 36 km grid cell area that is over a permanent water body is less than metadata element PermanentWaterBodyThreshold. 1 = The fraction of the 36 km grid cell area that is over a permanent water body is greater than or equal to metadata element PermanentWaterBodyThreshold. |
| 1 | Radar Water Body Detection Flag | 0 = Transient water body not detected within 36 km cell 1 = Transient water body detected within 36 km cell |
| 2 | Coastal Proximity Flag | 0 = Cell is more than 1 grid cell from coastline 1 = Cell is within on grid cell of coastline |
| 3 | Urban Area Flag | 0 = The fraction of the 36 km grid cell area that is over urban development is less than metadata element UrbanAreaThreshold. 1 = The fraction of the 36 km grid cell area that is over urban development is greater than or equal to metadata element UrbanAreaThreshold. |
| 4 | Precipitation Flag | 0 = No significant precipitation detected within the 36 km grid cell when data were being acquired. 1 = Precipitation greater than threshold was detected within the 36 km grid cell. |
| 5 | Snow/Ice Flag (dynamic) | 0 = Snow or ice cover less than threshold was detected within the 36 km grid cell. 1 = Snow and/or ice greater than threshold were detected within the 36 km grid cell. |
| 6 | Permanent Snow/Ice Flag | 0 = Cell landcover (from IGBP) is not dominantly permanent snow or ice 1 = Cell landcover (from IGBP) is dominantly permanent snow or ice |
| 7 | Frozen Ground Flag (Radiometer FT algorithm) | 0 = No frozen ground detected within the 36 km grid cell. 1 = Frozen ground detected within the 36 km grid cell. |
| 8 | Frozen Ground Flag | 0 = No frozen ground detected within the 36 km grid |

| | (from TSURF) | cell. TSURF > 0C. |
|-------|--------------------------|---|
| | | 1 = Frozen ground detected within the 36 km grid |
| | | cell. TSURF < 0C. |
| | | 0 = The variability of land elevation in the 36 km grid |
| | | cell is less than metadata element |
| 9 | Mountainous Terrain | MountainousTerrainThreshold. |
| | Flag | 1 = The variability of land elevation in the 36 km grid |
| | | cell is greater than or equal to metadata element |
| | | MountainousTerrainThreshold. |
| | | 0 = The vegetation density within the 36 km grid cell |
| | | is less than metadata element |
| 10 | Dense Vegetation Flag | DenseVegetationThreshold. |
| 10 | | 1 = The vegetation density within the 36 km grid cell |
| | | area is greater than or equal to metadata element |
| | | DenseVegetationThreshold. |
| | | 0 = Data within the the grid cell were not acquired in |
| | | the nadir region of the swath where sigma0s may not |
| | | meet the 36 km resolution requirement. |
| 11 | Nadir Swath Flag | 1 = A significant fraction (TBD) of the 36 km grid |
| | | cell data were acquired within the nadir region of the |
| | | swath where sigma0s may not meet the 36 km |
| | | resolution requirement. |
| 12-15 | | Always clear |
| 12 10 | | 11uj 5 4.0ul |

NOTE: Bits defined in the above table shaded in yellow are not used in the L3_FT_P product, and are always set to 0.

4.6.20 tbh_error

Overall error measure for H-pol Tb within the 36 km cell based on Level 1C NEDT values, includes calibration, RFI and contamination effects.

Type: Float32

Shape: AMPM_LatCell_LonCell_Array

Valid_min: 0.00 Valid_max: 10.00 Units: Kelvin

4.6.21 tbh_mean

Mean of fore/aft 36 km instrument resolution H-pol Tb in the 36 km Earth grid cell.

Type: Float32

Shape: AMPM_LatCell_LonCell_Array

Valid_min: 0.00 Valid_max: 400.00 Units: Kelvin

4.6.22 tbh_qual_flag

Representative quality flags of horizontal polarization Tb measures in the grid cell.

Type: Uint32

Shape: AMPM_LatCell_LonCell_Array

 Valid_min:
 0

 Valid_max:
 65535

 Units:
 n/a

| Flag Definition | Bit Position | Bit Value and Interpretation |
|---|-----------------|--|
| Mean horizontal polarization quality flag | 0 | 0 = The mean of the forward looking and aft looking horizontal polarization Tb has acceptable quality. 1 = The mean of the forward looking and aft looking horizontal polarization Tb does not have acceptable quality. |
| Mean horizontal polarization range flag | 1 | 0 = The mean of the forward looking and aft looking horizontal polarization Tb falls within the expected range. 1 = The mean of the forward looking and aft looking horizontal polarization Tb is out of range. |
| Mean horizontal polarization RFI detected flag | 2 | 0 = Insignificant RFI was detected in the mean of the forward looking and aft looking horizontal polarization Tb. 1 = RFI was detected in the mean of the forward looking and aft looking horizontal polarization Tb. |
| Mean horizontal polarization RFI repair flag | 3 | 0 = Some components of the mean of the forward looking and aft looking horizontal polarization Tb are based on corrections for RFI contamination. 1 = Unable to correct the mean of the forward looking and aft looking horizontal polarization Tb for RFI contamination. |
| Mean horizontal polarization NEDT flag | 4 | 0 = The mean horizontal polarization Tb had acceptable NEDT. 1 = NEDIT is unsuitably high for the mean horizontal polarization Tb. |
| Horizontal polarization direct sun correction flag | 5 | 0 = Direct sun correction was successful. 1 = Direct sun correction was not successful. |
| Horizontal polarization reflected sun correction flag | 6 | 0 = Reflected sun correction was successful. 1 = Reflected sun correction was not successful. |
| Horizontal polarization | 7 | 0 = Reflected moon correction was successful. |

| reflected moon | | 1 = Reflected moon correction was not |
|--------------------------|-----|--|
| correction flag | | successful. |
| Horizontal polarization | | 0 = Direct galaxy correction was successful. |
| direct galaxy correction | 8 | |
| flag | | 1 = Direct galaxy correction was not successful. |
| Horizontal polarization | | 0 = Reflected galaxy correction was successful. |
| reflected galaxy | 9 | 1 = Reflected galaxy correction was not |
| correction flag | | successful. |
| Horizontal polarization | | 0 = Atmospheric correction was successful. |
| atmospheric correction | 10 | 0 – Atmospheric correction was successful. |
| flag | | 1 = Atmospheric correction was not successful. |
| Horizontal polarization | | 0 = Faraday rotation correction was successful. |
| Faraday rotation | 11 | 1 = Faraday rotation correction was not |
| correction flag | | successful. |
| Horizontal polarization | 12 | 0 = Tb has a valid value. |
| null value bit | 12 | 1 = Tb has a null value. |
| Horizontal polarization | 12 | 0 = Water correction was not performed. |
| water correction | 13 | 1 = Water correction was performed. |
| | | 0 = TA minus TA_FILTERED was less than a |
| Horizontal polarization | 14 | threshold |
| RFI check | 14 | 1 = TA minus TA_FILTERED was greater than |
| | | a threshold |
| Horizontal polarization | 1.5 | 0 = TB was free of RFI |
| RFI clean | 15 | 1 = TB was RFI contaminated |

4.6.23 tbv_error

Overall error measure for V-pol Tb within the 36 km cell based on Level 1C NEDT values, includes calibration, RFI and contamination effects.

Type: Float32

Shape: AMPM_LatCell_LonCell_Array

Valid_min: 0.00 Valid_max: 10.00 Units: normalized

4.6.24 tbv_mean

Mean of fore/aft 36 km instrument resolution H-pol Tb in the 36 km Earth grid cell.

Type: Float32

Shape: AMPM_LatCell_LonCell_Array

Valid_min: 0.00 Valid_max: 400.00 Units: Kelvin

4.6.25 tbv_qual_flag

Representative quality flags of vertical polarization Tb measures in the grid cell.

Type: Uint32

Shape: AMPM_LatCell_LonCell_Array

 Valid_min:
 0

 Valid_max:
 65535

 Units:
 n/a

| Flag Definition | Bit Position | Bit Value and Interpretation |
|----------------------------|-----------------|---|
| | r osiuon | 0 = The mean of the forward looking and aft |
| | | looking vertical polarization Tb has acceptable |
| Mean vertical | 0 | quality. |
| polarization quality flag | | 1 = The mean of the forward looking and aft |
| | | looking vertical polarization Tb does not have |
| | | acceptable quality. |
| | | 0 = The mean of the forward looking and aft |
| Mean vertical | | looking vertical polarization Tb falls within the |
| polarization range flag | 1 | expected range. |
| | | 1 = The mean of the forward looking and aft |
| | | looking vertical polarization Tb is out of range. |
| 3.6 | | 0 = Insignificant RFI was detected in the mean |
| Mean vertical | 2 | of the forward looking and aft looking vertical |
| polarization RFI | 2 | polarization Tb. |
| detected flag | | 1 = RFI was detected in the mean of the forward |
| | | looking and aft looking vertical polarization Tb. |
| | | 0 = Some components of the mean of the |
| Mean vertical | | forward looking and aft looking vertical polarization Tb are based on corrections for RFI |
| polarization RFI repair | 3 | contamination. |
| flag | 3 | 1 = Unable to correct the mean of the forward |
| nag | | looking and aft looking vertical polarization Tb |
| | | for RFI contamination. |
| | | 0 = The mean vertical polarization Tb had |
| Mean vertical | | acceptable NEDT. |
| polarization NEDT flag | 4 | 1 = NEDIT is unsuitably high for the mean |
| | | vertical polarization Tb. |
| Vertical polarization | _ | 0 = Direct sun correction was successful. |
| direct sun correction flag | 5 | 1 = Direct sun correction was not successful. |
| Vertical polarization | | 0 = Reflected sun correction was successful. |
| reflected sun correction | 6 | |
| flag | | 1 = Reflected sun correction was not successful. |
| Vertical polarization | | 0 = Reflected moon correction was successful. |
| reflected moon | 7 | 1 = Reflected moon correction was not |
| correction flag | | successful. |

| Vertical polarization | | 0 = Direct galaxy correction was successful. |
|--------------------------|-----|--|
| direct galaxy correction | 8 | |
| flag | | 1 = Direct galaxy correction was not successful. |
| Vertical polarization | | 0 = Reflected galaxy correction was successful. |
| reflected galaxy | 9 | 1 = Reflected galaxy correction was not |
| correction flag | | successful. |
| Vertical polarization | 10 | 0 = Atmospheric correction was successful. |
| atmospheric correction | 10 | 1 — Atmosphania compation was not avacaseful |
| flag | | 1 = Atmospheric correction was not successful. |
| Vertical polarization | | 0 = Faraday rotation correction was successful. |
| Faraday rotation | 11 | 1 = Faraday rotation correction was not |
| correction flag | | successful. |
| Vertical polarization | 12 | 0 = Tb has a valid value. |
| null value bit | 12 | 1 = Tb has a null value. |
| Vertical polarization | 12 | 0 = Water correction was not performed. |
| water correction | 13 | 1 = Water correction was performed. |
| | | 0 = TA minus TA_FILTERED was less than a |
| Vertical polarization | 1.4 | threshold |
| RFI check | 14 | 1 = TA minus TA_FILTERED was greater than |
| | | a threshold |
| Vertical polarization | 1.5 | 0 = TB was free of RFI |
| RFI clean | 15 | 1 = TB was RFI contaminated |

4.6.26 thaw_reference

Reference normalized polarization ratio (NPR) value used as a basis to indicate thawed conditions.

Type: Float32

Shape: AMPM_LatCell_LonCell_Array

Valid_min: -5.00 **Valid_max:** 5.00

Units: normalized

4.6.27 transition_direction

Boolean that indicates transitional direction. 2 indicates AM frozen, PM thawed, 1 indicates AM thawed, PM frozen. Value is always zero if not in transition state.

Type: Uint8

Shape: LatCell_LonCell_Array

 Valid_min:
 0

 Valid_max:
 2

 Units:
 n/a

4.6.28 transition_state_flag

Boolean that indicates whether soil is in transitional state from AM to PM on the same day. 1 indicates state is not in transition (does not change from AM to PM), 2 indicates state is in transition (AM and PM states are different).

Type: Uint8

Shape: LatCell_LonCell_Array

Valid_min: 1
Valid_max: 2
Units: n/a

5 REFERENCES

5.1 Requirements

- SMAP Level 1 Mission Requirements and Success Criteria. (Appendix O to the Earth Systematic Missions Program Plan: Program-Level Requirements on the Soil Moisture Active Passive Project.). NASA Headquarters/Earth Science Division, Washington, DC.
- SMAP Level 2 Science Requirements. SMAP Project, JPL D-45955, Jet Propulsion Laboratory, Pasadena, CA.
- SMAP Level 3 Science Algorithms and Validation Requirements. SMAP Project, JPL D-45993, Jet Propulsion Laboratory, Pasadena, CA.
- SMAP Level 3 Mission System Requirements. SMAP Project, JPL D-45962, Jet Propulsion Laboratory, Pasadena, CA.
- SMAP Level 4 Science Data System Requirements. SMAP Project, JPL D-61680, Jet Propulsion Laboratory, Pasadena, CA.

5.2 Plans

- SMAP Science Data Management and Archive Plan. SMAP Project, JPL D-45973, Jet Propulsion Laboratory, Pasadena, CA.
- SMAP Science Data Calibration and Validation Plan. SMAP Project, JPL D-52544, Jet Propulsion Laboratory, Pasadena, CA.
- SMAP Applications Plan. SMAP Project, JPL D-53082, Jet Propulsion Laboratory, Pasadena, CA.
- SMAP Science Data System Operation Plan. SMAP Project, JPL D-80765, Jet Propulsion Laboratory, Pasadena, CA.
- SMAP Project Implementation Plan. SMAP Project, JPL D-45939, Jet Propulsion Laboratory, Pasadena, CA.

5.3 Algorithm Theoretical Basis Documents

- SMAP Algorithm Theoretical Basis Document: L1B and L1C Radar Products.
 SMAP Project, JPL D-53052, Jet Propulsion Laboratory, Pasadena, CA.
- SMAP Algorithm Theoretical Basis Document: L1B Radiometer Product. SMAP Project, GSFC-SMAP-006, NASA Goddard Space Flight Center, Greenbelt, MD.
- SMAP Algorithm Theoretical Basis Document: Enhanced L1B Radiometer Product, SMAP Project, JPL D-56287, Jet Propulsion Laboratory, Pasadena, CA.
- SMAP Algorithm Theoretical Basis Document: L1C Radiometer Product. SMAP Project, JPL D-53053, Jet Propulsion Laboratory, Pasadena, CA.
- SMAP Algorithm Theoretical Basis Document: L2 & L3 Radar Soil Moisture (Active) Products. SMAP Project, JPL D-66479, Jet Propulsion Laboratory, Pasadena, CA.

- SMAP Algorithm Theoretical Basis Document: L2 & L3 Radiometer Soil Moisture (Passive) Products. SMAP Project, JPL D-66480, Jet Propulsion Laboratory, Pasadena, CA.
- SMAP Algorithm Theoretical Basis Document: L2 & L3 Radar/Radiometer Soil Moisture (Active/Passive) Products. SMAP Project, JPL D-66481, Jet Propulsion Laboratory, Pasadena, CA.
- SMAP Algorithm Theoretical Basis Document: L3 Radar Freeze/Thaw (Active)
 Product. SMAP Project, JPL D-66482, Jet Propulsion Laboratory, Pasadena, CA.
- SMAP Algorithm Theoretical Basis Document: L3 Radiometer Freeze/Thaw (Passive) Product. SMAP Project, JPL D-56288, Jet Propulsion Laboratory, Pasadena, CA.
- SMAP Algorithm Theoretical Basis Document: L4 Surface and Root-Zone Soil Moisture Product. SMAP Project, JPL D-66483, Jet Propulsion Laboratory, Pasadena, CA.
- SMAP Algorithm Theoretical Basis Document: L4 Carbon Product. SMAP Project, JPL D-66484, Jet Propulsion Laboratory, Pasadena, CA.

5.4 Product Specification Documents

- SMAP Level 1A Radar Product Specification Document. SMAP Project, JPL D-72543, Jet Propulsion Laboratory, Pasadena, CA.
- SMAP Level 1B Radar (L1C_S0_LoRes) Product Specification Document.
 SMAP Project, JPL D-72544, Jet Propulsion Laboratory, Pasadena, CA.
- SMAP Level 1A Radiometer Product Specification Document. SMAP Project, JPL D-72554, Jet Propulsion Laboratory, Pasadena, CA.
- SMAP Level 1B Radiometer (L1B_TB) Product Specification Document. SMAP Project, JPL D-72552, Jet Propulsion Laboratory, Pasadena, CA.
- SMAP Enhanced Level 1B Radiometer (L1B_TB_E) Product Specification Document. SMAP Project, JPL D-56289, Jet Propulsion Laboratory, Pasadena, CA.
- SMAP Level 1C Radiometer (L1C_TB) Product Specification Document. SMAP Project, JPL D-72545, Jet Propulsion Laboratory, Pasadena, CA.
- SMAP Enhanced Level 1C Radiometer (L1C_TB_E) Product Specification Document. SMAP Project, JPL D-56290, Jet Propulsion Laboratory, Pasadena, CA
- SMAP Level 2 Active Soil Moisture (L2_SM_A) Product Specification Document. SMAP Project, JPL D-72546, Jet Propulsion Laboratory, Pasadena, CA.
- SMAP Level 2 Passive Soil Moisture (L2_SM_P) Product Specification Document. SMAP Project, JPL D-72547, Jet Propulsion Laboratory, Pasadena, CA.
- SMAP Level 2 Enhanced Passive Soil Moisture (L2_SM_P_E) Product Specification Document. SMAP Project, JPL D-56291, Jet Propulsion Laboratory, Pasadena, CA.

- SMAP Level 2 Active/Passive Soil Moisture (L2_SM_AP) Product Specification Document. SMAP Project, JPL D-72548, Jet Propulsion Laboratory, Pasadena, CA
- SMAP Level 3 Freeze-Thaw (L3_FT_A) Product Specification Document.
 SMAP Project, JPL D-72549, Jet Propulsion Laboratory, Pasadena, CA.
- SMAP Level 3 Freeze-Thaw Passive (L3_FT_P) Product Specification Document. SMAP Project, JPL D-56293, Jet Propulsion Laboratory, Pasadena, CA.
- SMAP Level 3 Enhanced Freeze-Thaw Passive (L3_FT_P_E) Product Specification Document. SMAP Project, JPL D-56294, Jet Propulsion Laboratory, Pasadena, CA.
- SMAP Level 3 Active Soil Moisture (L3_SM_A) Product Specification Document. SMAP Project, JPL D-72550, Jet Propulsion Laboratory, Pasadena, CA.
- SMAP Level 3 Passive Soil Moisture (L3_SM_P) Product Specification Document. SMAP Project, JPL D-72551, Jet Propulsion Laboratory, Pasadena, CA
- SMAP Level 3 Enhanced Passive Soil Moisture (L3_SM_P_E) Product Specification Document. SMAP Project, JPL D-56292, Jet Propulsion Laboratory, Pasadena, CA.
- SMAP Level 3 Active/Passive Soil Moisture (L3_SM_AP) Product Specification Document. SMAP Project, JPL D-72552, Jet Propulsion Laboratory, Pasadena, CA.
- SMAP Level 4 Carbon (L4_C) Product Specification Document. SMAP Project, University of Montana, Missoula, MT.
- SMAP Level 4 Soil Moisture (L4_SM) Product Specification Document. SMAP Project, Global Modeling and Assimilation Office, Goddard Space Flight Center, Greenbelt, MD.

5.5 Others

- Interface Control Document Between the Soil Moisture Active Passive (SMAP) Science Data System (SDS) and the Alaska Satellite Facility (ASF) and National Snow and Ice Data Center (NSIDC) Distributed Active Archive Centers (DAACs), Goddard Space Flight Center.
- SMAP Pointing, Positioning, Phasing and Coordinate Systems, Volume 0: Definitions and Principle Coordinate Systems. SMAP Project, JPL D-46018, Jet Propulsion Laboratory, Pasadena, CA.
- ISO 19115:2003(E) International Standard Geographic Information Metadata, May 1, 2003.
- ISO 19115-2:2009 International Standard Geographic Information Part 2:Extensions for imagery and gridded data, December 12, 2009.
- ISO 19139:2007 International Standard Geographic Information Metadata XML schema implementation, May 14 2009.
- Introduction to HDF5, The HDF Group. URL: http://www.hdfgroup.org/HDF5/doc/H5.intro.html

- HDF5: API Specification Reference Manual, The HDF Group. URL: http://www.hdfgroup.org/HDF5/doc/RM/RM_H5Front.html
- HDF5 User's Guide Release 1.8.9, The HDF Group. URL: http://hdfgroup.com/HDF5/doc/UG
- NetCDF Climate and Forecast (CF) Metadata Conventions, Version 1.6, December 5, 2011.
- EASE-Grid 2.0: Incremental but Significant Improvements for Earth-Gridded Data Sets, Brodzik, M.J., et. al., National Snow and Ice Data Center, Cooperative Institute of Environmental Sciences, University of Colorado, ISPRS International Journal of Geo-Information, ISSN 2220-9964, DOI: 10.3390/igji1010032.

6 APPENDIX A: ACRONYMS AND ABBREVIATIONS

This is the standard Soil Moisture Active Passive (SMAP) Science Data System (SDS) list of acronyms and abbreviations. Not all of these acronyms and abbreviations appear in every SMAP SDS document.

ADT Algorithm Development Team

AMSR Advanced Microwave Scanning Radiometer
ANSI American National Standards Institute

APF Algorithm Parameter File
ARS Agricultural Research Service
ASF Alaska Satellite Facility

ATBD Algorithm Theoretical Basis Document
ATLO Assembly Test Launch and Operations
BFPQ Block Floating Point Quantization

BIC Beam Index Crossing

CARA Criticality and Risk Assessment

CBE Current Best Estimate

CCB Configuration Control Board

CCSDS Consultative Committee on Space Data Systems

CDR Critical Design Review

CEOS Committee on Earth Observing Systems
CF Climate and Forecast (metadata convention)

CM Configuration Management

CM Center of Mass

CONUS Continental United States
COTS Commercial Off the Shelf

CR Change Request

DAAC Distributed Active Archive Center

DB Database

DBA Database Administrator

dB Decibels deg Degrees

deg/secDegrees per seconddeg CDegrees Celsius

DEM Digital Elevation Model
DFM Design File Memorandum
DIU Digital Interface Unit

DN Data Number

DOORS Dynamic Object Oriented Requirements

DQC Data Quality Control
DSK Digital Skin Kernel
DVD Digital Versatile Disc
EASE Equal Area Scalable Earth

ECMWF European Centre for Medium Range Weather Forecasts

ECHO EOS Clearing House

ECI Earth Centered Inertial Coordinate System
ECR Earth Centered Rotating Coordinate System

ECR Engineering Change Request ECS EOSDIS Core System

EDOS EOS Data Operations System

EM Engineering Model
EOS Earth Observing System

EOSDIS Earth Observing System Data and Information System

EPO Education and Public Outreach

ESDIS Earth Science Data and Information System Project

ESDT Earth Science Data Type

ESSP Earth Science System Pathfinder

ET Ephemeris Time
EU Engineering Units
FOV Field of View

FRB Functional Requirements Baseline

FS Flight System
FSW Flight Software
F/T Freeze/Thaw

FTP File Transfer Protocol

Gbyte Gigabyte

GDS Ground Data System
GHA Greenwich Hour Angle

GHz Gigahertz

GLOSIM Global Simulation

GMAO Government Modeling and Assimilation Office

GMT Greenwich Mean Time GN Ground Network

GPMC Governing Program Management Council

GPP Gross Primary Production
GPS Global Positioning System
GSE Ground Support Equipment
GSFC Goddard Space Flight Center
HDF Hierarchical Data Format
HK Housekeeping (telemetry)

Hz Hertz

HSD Health and Status Data

ICE Integrated Control Electronics

ICESat Ice, Cloud and Land Elevation Satellite

IDL Interactive Data Language I&T Integration and Test

ICD Interface Control Document

IEEE Institute of Electrical and Electronics Engineers

IFOV Instantaneous Field of View

I/O Input/Output IOC In-Orbit Checkout

IRU Inertial Reference Unit

ISO International Organization for Standardization
IV&V Independent Verification and Validation
ITAR International Traffic in Arms Regulations

I&T Integration and TestJPL Jet Propulsion Laboratory

kHz Kilohertz km Kilometers

LAN Local Area Network
LBT Loopback Trap
LEO Low Earth Orbit

LEOP Launch and Early Operations

LOE Level Of Effort
LOM Life Of Mission
LOS Loss of Signal
LSK Leap Seconds Kernel

LZPF Level Zero Processing Facility

m Meters MHz Megahertz

MIT Massachusetts Institute of Technology

MMR Monthly Management Review MOA Memorandum of Agreement MOC Mission Operations Center

MODIS Moderate Resolution Imaging Spectroradiometer

MOS Mission Operations System

m/s Meters per second ms Milliseconds MS Mission System

NAIF Navigation and Ancillary Information Facility
NASA National Aeronautics and Space Administration
NCEP National Centers for Environmental Protection

NCP North Celestial Pole

NCSA National Center for Supercomputing Applications

NEDT Noise Equivalent Diode Temperature

NEE Net Ecosystem Exchange
NEN Near Earth Network

netCDF Network Common Data Form NFS Network File System/Server

NISN NASA Integrated Services Network
NPR Normalized Polarization Ratio

NRT Near Real Time

NOAA National Oceanic and Atmospheric Administration

NSIDC National Snow and Ice Data Center

NVM Non-Volatile Memory

NWP Numerical Weather Prediction

N\A Not applicable

OCO Orbiting Carbon Observatory

ORBNUM Orbit Number File

OODT Object Oriented Data Technology
ORR Operational Readiness Review
ORT Operational Readiness Test

OSSE Observing System Simulation Experiment

OSTC One Second Time Command

PALS Passive and Active L-Band System

PALSAR Phased Array L-Band Synthetic Aperture Radar

PcK Planetary Constants Kernel PDR Preliminary Design Review

PPPCS Pointing, Position, Phasing and Coordinate System

PR Problem Report

PRF Pulse Repetition Frequency
PRI Pulse Repetition Interval

PROM Programmable Read Only Memory
PSD Product Specification Document

QA Quality Assurance

rad Radians

RAM Random Access Memory RBA Reflector Boom Assembly

RBD Rate Buffered Data RBE Radiometer Back End

RDD Release Description Document RDE Radiometer Digital Electronics

RF Radio Frequency
RFA Request For Action
RFE Radiometer Front End

RFI Radio Frequency Interference

RMS Root mean square
RSS Root sum square
ROM Read Only Memory
RPM revolutions per minute
RVI Radar Vegetation Index
SA System Administrator
SAR Synthetic Aperture Radar

S/C Spacecraft

SCE Spin Control Electronics

SCLK Spacecraft Clock

SCV Single-Channel Vertical polarization

SDP Software Development Plan

SDS Science Data System
SDT Science Definition Team
SI International System

SITP System Integration and Test Plan SMAP Soil Moisture Active Passive

SMEX Soil Moisture Experiment

SMOS Soil Moisture and Ocean Salinity Mission

SMP Software Management Plan

SNR Signal to noise ratio SOC Soil Organic Carbon

SOM Software Operators Manual SQA Software Quality Assurance

SPDM Science Process and Data Management

SPG Standards Process Group

SPK Spacecraft Kernel

SQA Software Quality Assurance
SPS Science Production Software
SRF Science Orbit Reference Frame
SRR System Requirements Review
SRTM Shuttle Radar Topography Mission
SSM/I Special Sensor Microwave/Imager

STP Software Test Plan

sec Seconds

TAI International Atomic Time
TB Brightness Temperature

TBC To Be Confirmed
TBD To Be Determined
TBR To Be Resolved

TCP/IP Transmission Control Protocol/Internet Protocol

TEC Total Electron Content

TM Trademark
TOA Time of Arrival
TPS Third Party Software

UML Unified Modeling Language U-MT University of Montana

USDA United States Department of Agriculture

UTC Coordinated Universal Time V&V Verification and Validation VWC Vegetation Water Content